

# **Himachal Pradesh**

# **Assembly Factbook**™

Sarkaghat Assembly Constituency



Key Electoral Data of Sarkaghat Assembly Constituency (Vidhan Sabha)



# Himachal Pradesh Assembly Factbook™

Sarkaghat Assembly Constituency



Sarkaghat Vidhan Sabha

#### **Editor & Director**

Dr. R.K. Thukral

#### **Research Editor**

Dr. Shafeeq Rahman

#### Compiled, Researched and Published by

#### **Datanet India Pvt. Ltd.**

D-100, 1st Floor, Okhla Industrial Area, Phase-I, New Delhi- 110020.

Ph.: 91-11- 43580781-84

Email: support@indiastatpublications.com Website: www.indiastatelections.com

#### **Online Book Store:**

www.indiastatpublications.com

**Report No. :** AFB/HP-35-0125

**ISBN**: 978-93-5822-688-1

First Edition: January, 2018

**Eighth Updated Edition:** January, 2025

Price: Rs.11500/-

US\$ 310

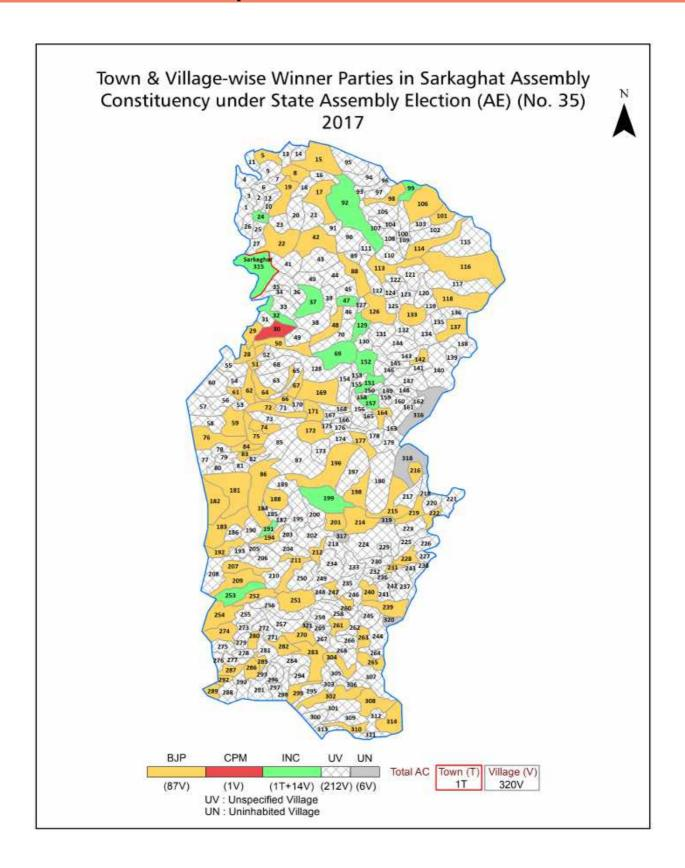
#### © Datanet India Pvt. Ltd.

All rights reserved. No part of this book may be reproduced, stored in a retrieval system or transmitted in any form or by any means, mechanical photocopying, photographing, scanning, recording or otherwise without the prior written permission of the publisher. Please refer to Disclaimer at page no. 143 for the use of this publication.

Printed in India

No.	Particulars	Page No.
1	Introduction  Assembly Constituency - (Vidhan Sabha) at a Glance   Features of Assembly as per Delimitation Commission of India (2008)	1-2
2	Location and Political Maps  Location Map   Boundaries of Assembly Constituency - (Vidhan Sabha) in District   Boundaries of Assembly Constituency under Parliamentary Constituency - (Lok Sabha)   Town & Village-wise Winner Parties- 2024, 2022, 2019, 2017, 2014, 2012 and 2009	3-11
3	Administrative Setup (2011)  District   Sub-district   Towns   Villages   Inhabited Villages   Uninhabited Villages   Village Panchayat   Intermediate Panchayat	12-27
4	<b>Demographics (2011)</b> Population   Households   Rural/Urban Population   Towns and Villages by Population Size   Sex Ratio (Total & 0-6 Years)   Religious Population   Social Population   Literacy Rate	28-29
5	Electoral Features  Important Dates of Last Elections Held   Electors by Gender   Service Electors   Voters   Voters Turnout   Polling Stations & Average Number of Electors per Polling Station   Electors by Age Group   Present Elected Representatives	30-35
6	Historical Summary Election Results  Vote Share of Major Parties   Winning Margin (Number & Percentage)   Polarity of Parties   Summary Result of Assembly Segment of Parliamentary Elections 2024, 2019, 2014 and 2009   Summary Result of Assembly Elections 2022, 2017 and 2012	36-45
7	Polling Station Level Election Results  Name and Number of Polling Station 2024, 2022, 2019, 2017, 2014, 2012 and 2009   Polling Station-wise Electors, Voters & Voters Turnout 2024, 2022, 2019, 2017, 2014, 2012 and 2009   Polling Station wise Elections Results 2024, 2022, 2019, 2017, 2014, 2012 and 2009	46-123
8	Share of Assembly Constituency Share of Assembly Constituency - (Vidhan Sabha) in State, District and Parliamentary Constituency - (Lok Sabha)	124
9	Socio-Economic Amenities (2011)  Access to Administrative Units   Agricultural, Manufacturing and Industrial Commodities   Demographic Indicators   Education   Health & Manpower   Drinking Water Supply   Sanitation   Entertainment and Recreations Infrastructure   Power   Food Allocation Distribution and Marketing of Agriculture Commodities Infrastructure   Transport and Road Infrastructure   Communication   Banking and Financial Services   Land Use   Irrigation Source	126-140
10	Abbreviation & Sources	141-142
11	Disclaimer	143

#### **Location & Political Map**



#### **Administrative Setup**

#### List of Village Panchayat & Intermediate Panchayat (Block) Name - 2011

Village Name	Village Panchayat Name	Intermediate Panchayat Name
Alsogi (568)	Smaila (GPR)	Gopalpur
Alyana (222)	Parasada Hawani	Dharmpur
Ambi (320)	Chauri (GPR)	Gopalpur
Andharara (523)	Chowk (GPR)	Gopalpur
Bachhwan (545)	Smaila (GPR)	Gopalpur
Bada Samahal (442)	Gahar (GPR)	Gopalpur
Badahin (499)	Kot (GPR)	Gopalpur
Badal (373)	Gopalpur (GPR)	Gopalpur
Badoi (452)	Paunta (GPR)	Gopalpur
Badon (576)	Nawani (GPR)	Gopalpur
Badresa (310)	Chauri (GPR)	Gopalpur
Bag (288)	Bag (GPR)	Gopalpur
Baggi (342)	Khahan (GPR)	Gopalpur
Bagi (459)	Paunta (GPR)	Gopalpur
Bah (391)	Rakhota	Gopalpur
Bahi (461)	Sulpur (Javot)	Gopalpur
Bahnoo (513)	Kalthar	Gopalpur
Baihanji (384)	Gopalpur (GPR)	Gopalpur
Baira (347)	Pingla (GPR)	Gopalpur
Baldwara (478)	Baldwara (GPR)	Gopalpur
Baldwara Matehri (371)	Jukain	Gopalpur
Balehra (531)	Dhanalag (GPR)	Gopalpur
Balh Lalihan (360)	Rakhota	Gopalpur
Balhra Chhek (362)	Maseran (GPR)	Gopalpur
Ban Bhangoh (433)	Sulpur (Javot)	Gopalpur
Bandropa (326)	Thauna (GPR)	Gopalpur
Banyorka (209)	Jhanjhehal	Dharmpur
Bari (492)	Narola (GPR)	Gopalpur
Bari (561)	Smaila (GPR)	Gopalpur

Contd....

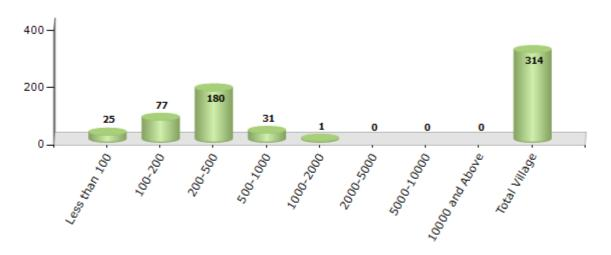


#### **Demographics**

#### Number of Villages by Population Size - 2011

Less than 100	100- 200	200- 500	500- 1000	1000- 2000	2000- 5000	5000- 10000	10000 and Above	Total Village
25	77	180	31	1	0	0	0	314

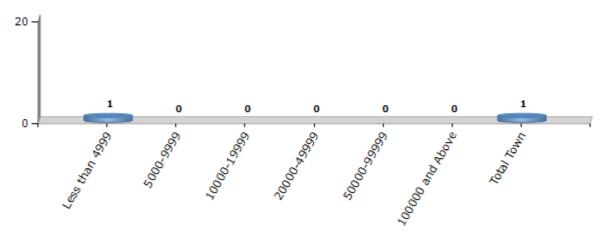
Number of Villages by Population Size - 2011



#### **Number of Towns by Population Size - 2011**

Less than	5000-9999	10000-	20000-	50000-	100000 and	Total
4999		19999	49999	99999	Above	Town
1	0	0	0	0	0	1

Number of Towns by Population Size - 2011



**Others** 

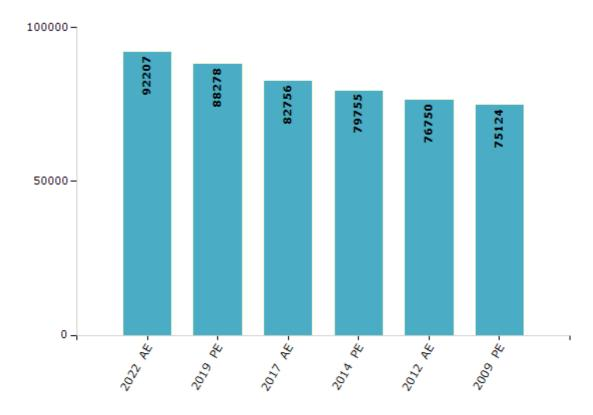
**Total** 

#### **Electoral Features**

#### **Electors by Male & Female**

Year	Male	Female	Others	Total	Year	Male	Female
2022 AE	46119	46087	1	92207	1998 AE	-	-
2019 PE	44128	44148	2	88278	1993 AE	-	-
2017 AE	41244	41512	0	82756	1990 AE	-	-
2014 PE	39958	39797	0	79755	1985 AE	-	-
2012 AE	38652	38098	0	76750	1982 AE	-	-
2009 PE	37383	37741	-	75124	1977 AE	-	-
2007 AE	-	-	-	-	1972 AE	-	-
2004 PE	-	-	-	-	1967 AE	-	-
2003 AE	-	-	-	-	1952 AE	-	-
1999 PE	-	-	-	-			

#### Number of Electors



Note: AE: Assembly Election, PE: Assembly Segment of Parliamentary Election

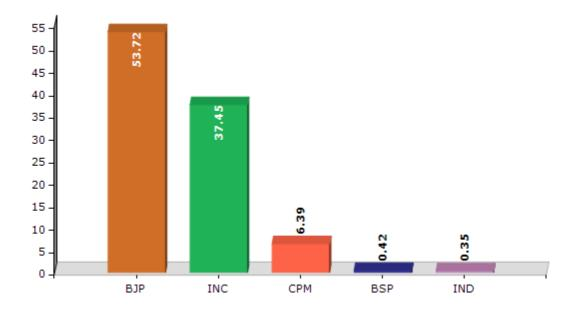


#### **Historical Summary Election Results**

#### **Summary Result of Assembly Election - 2017**

Candidate Name	Party	Votes	Votes %
Inder Singh	ВЈР	30705	53.72
Pawan Kumar	INC	21403	37.45
Munish Sharma	СРМ	3653	6.39
Raj Kumar	BSP	238	0.42
Hem Raj	IND	198	0.35
Moti Ram	IND	177	0.31
Jagdish Chand	IND	160	0.28
Sanjiv Kumar	IND	117	0.2
Paro Devi	LOGAP	101	0.18
	NOTA	403	0.71

#### Votes Percentage of Top Parties - 2017



#### **Polling Station Level Election Results**

#### Number and Name of Polling Stations (PS) (2022)

Number of Polling Stations	Name of Polling Stations	Number of Polling Stations	Name of Polling Stations
1	Sarkaghat 1	22	Tikkar
2	Sarkaghat 2	23	Thankar
3	Sarkaghat 3	24	Khahan
4	Jamsai	25	Bhanwar
5	Gadhyara	26	Kanyana
6	Chowk 1	27	Bhaderwar
7	Chowk 2	28	Rakhota
8	Ropari 1	29	Bhatoh
9	Ropari 2	30	Rasehar
10	Janjhel Bagra Galu	31	Maseran
11	Luni Jol	32	Bag
12	Pati	33	Surajpur Bari
13	Chhatar	34	Chamyanu
14	Rissa	35	Bastala Dhayana
15	Badresa	36	Jukain
16	Chouri	37	Tatahar
17	Padasala	38	Nabahi
18	Bandropa	39	Badal
19	Thona 1	40	Mohin
20	Thona 2	41	Behna
21	Pingla	42	Lunadha
			Contd



#### **Polling Station Level Election Results**

Polling Station-wise Votes Secured by Overall Top Five Parties in Sarkaghat Assembly in Assembly Election (AE) under Mandi Parliamentary Constituency in Himachal Pradesh (2022)

of	Winner - Dalip Thakur (BJP)	Runner- up - Pawan Kumar (INC)	3rd - Munish Sharma (IND)	4th - Kailash Chand (RTRYDVBHMP)	5th - Dhameshwar Ram (AAP)	NOTA	Other	Total Votes Secured
36	160	208	298	0	1	3	0	670
37	131	125	173	0	3	5	0	437
38	160	82	405	0	0	4	3	654
39	237	147	196	1	1	3	2	587
40	156	175	166	1	2	5	1	506
41	210	287	137	2	4	2	1	643
42	163	120	65	0	1	3	0	352
43	163	191	130	1	1	0	3	489
44	259	303	113	4	2	6	4	691
45	205	134	83	0	0	2	5	429
46	280	262	134	0	1	4	0	681
47	360	132	228	0	4	4	1	729
48	269	181	229	1	2	1	1	684
49	107	42	122	0	1	3	1	276
50	246	127	158	1	0	5	1	538
51	255	296	83	3	0	2	1	640
52	202	220	36	0	1	6	2	467
53	201	213	41	0	0	3	1	459
54	249	246	58	0	0	2	2	557
55	224	168	45	1	1	5	2	446
56	218	159	47	3	0	0	1	428
57	147	198	31	0	0	2	1	379
58	256	147	112	1	1	0	0	517
59	265	189	20	0	0	1	1	476
60	133	52	6	0	0	5	0	196
61	348	267	7	3	0	5	2	632
62	138	142	10	1	2	0	0	293
63	415	281	62	1	3	1	2	765
64	345	236	51	1	1	3	1	638
65	449	127	42	0	0	4	2	624
66	350	170	49	0	0	5	2	576
67	213	165	24	0	0	1	1	404
68	290	211	16	0	0	0	0	517
69	257	148	50	1	0	1	1	458
70	187	311	53	1	10	1	4	567 Contd



#### **Polling Station Level Election Results**

Winner, Runner-up and 3rd Party Position & Winning Margin According to Polling Stations in Sarkaghat Assembly in Assembly Election (AE) under Mandi Parliamentary Constituency in Himachal Pradesh (2022)

Polling Station Number	Winner Party	Winner Votes (%)	Runner- up Party	Runner- up Votes (%)	Winning Margin Votes (%)	Third Party	Third Party Votes (%)	Other Votes (%)
71	ВЈР	118 (48.76)	IND (MS)	72 (29.75)	46 (19.01)	INC	51 (21.07)	1 (0.41)
72	ВЈР	148 (39.78)	IND (MS)	115 (30.91)	33 (8.87)	INC	97 (26.08)	12 (3.23)
73	INC	119 (47.22)	ВЈР	112 (44.44)	7 (2.78)	IND (MS)	18 (7.14)	3 (1.19)
74	INC	365 (50.98)	ВЈР	272 (37.99)	93 (12.99)	IND (MS)	75 (10.47)	4 (0.56)
75	ВЈР	380 (45.89)	INC	343 (41.43)	37 (4.46)	IND (MS)	92 (11.11)	13 (1.57)
76	ВЈР	364 (51.63)	INC	266 (37.73)	98 (13.9)	IND (MS)	65 (9.22)	10 (1.42)
77	INC	279 (49.91)	ВЈР	231 (41.32)	48 (8.59)	IND (MS)	44 (7.87)	5 (0.89)
78	ВЈР	357 (51)	INC	261 (37.29)	96 (13.71)	IND (MS)	76 (10.86)	6 (0.86)
79	ВЈР	392 (50.19)	INC	306 (39.18)	86 (11.01)	IND (MS)	66 (8.45)	17 (2.18)
80	INC	291 (37.12)	ВЈР	281 (35.84)	10 (1.28)	IND (MS)	206 (26.28)	6 (0.77)
81	INC	288 (54.65)	ВЈР	170 (32.26)	118 (22.39)	IND (MS)	66 (12.52)	3 (0.57)
82	ВЈР	228 (50.89)	INC	146 (32.59)	82 (18.3)	IND (MS)	69 (15.4)	5 (1.12)
83	ВЈР	356 (46.84)	INC	255 (33.55)	101 (13.29)	IND (MS)	133 (17.5)	16 (2.11)
84	ВЈР	378 (47.07)	INC	286 (35.62)	92 (11.45)	IND (MS)	114 (14.2)	25 (3.11)
85	ВЈР	431 (64.62)	INC	140 (20.99)	291 (43.63)	IND (MS)	90 (13.49)	6 (0.9)
86	ВЈР	321 (49.01)	INC	200 (30.53)	121 (18.48)	IND (MS)	128 (19.54)	6 (0.92)
87	ВЈР	201 (55.68)	INC	110 (30.47)	91 (25.21)	IND (MS)	45 (12.47)	5 (1.39)
88	ВЈР	327 (42.19)	INC	271 (34.97)	56 (7.22)	IND (MS)	169 (21.81)	8 (1.03)
89	ВЈР	263 (56.32)	IND (MS)	99 (21.2)	164 (35.12)	INC	96 (20.56)	9 (1.93)
90	ВЈР	353 (53.32)	INC	171 (25.83)	182 (27.49)	IND (MS)	128 (19.34)	10 (1.51)
91	ВЈР	133 (55.42)	INC	56 (23.33)	77 (32.09)	IND (MS)	51 (21.25)	0 (0)
92	ВЈР	360 (54.14)	INC	193 (29.02)	167 (25.12)	IND (MS)	104 (15.64)	8 (1.2)
93	ВЈР	317 (58.92)	INC	130 (24.16)	187 (34.76)	IND (MS)	87 (16.17)	4 (0.74)
94	ВЈР	287 (68.99)	INC	69 (16.59)	218 (52.4)	IND (MS)	55 (13.22)	5 (1.2)
95	ВЈР	478 (68.58)	INC	125 (17.93)	353 (50.65)	IND (MS)	90 (12.91)	4 (0.57)
96	ВЈР	200 (53.19)	IND (MS)	72 (19.15)	128 (34.04)	INC	69 (18.35)	35 (9.31)
97	ВЈР	250 (52.41)	INC	198 (41.51)	52 (10.9)	IND (MS)	27 (5.66)	2 (0.42)
98	ВЈР	351 (62.57)	INC	171 (30.48)	180 (32.09)	IND (MS)	34 (6.06)	5 (0.89)
99	ВЈР	347 (63.9)	IND (MS)	126 (23.2)	221 (40.7)	INC	54 (9.94)	16 (2.95)
100	ВЈР	283 (54.11)	INC	146 (27.92)	137 (26.19)	IND (MS)	73 (13.96)	21 (4.02)
101	ВЈР	348 (59.49)	INC	176 (30.09)	172 (29.4)	IND (MS)	53 (9.06)	8 (1.37)
102	ВЈР	353 (56.66)	INC	197 (31.62)	156 (25.04)	IND (MS)	65 (10.43)	8 (1.28)
103	ВЈР	237 (52.09)	INC	162 (35.6)	75 (16.49)	IND (MS)	45 (9.89)	11 (2.42)
104	INC	226 (45.66)	ВЈР	211 (42.63)	15 (3.03)	IND (MS)	51 (10.3)	7 (1.41)
105	ВЈР	125 (45.29)	INC	119 (43.12)	6 (2.17)	IND (MS)	30 (10.87)	2 (0.72)
								Contd



#### **Socio-Economic Amenities - Rural**

#### **Access to Education Facilities**

	s (% of Popul	ation)				
Particulars	Available	Not Available	If Not Available (Distance of Nearest Facility)			
			A	В	С	
Govt. Primary School	174 (65)	140 (35)	132 (33)	2 (1)	3 (0)	
Private Primary School	6 (5)	308 (95)	0 (0)	1 (0)	0 (0)	
Govt. Middle School	76 (33)	238 (67)	223 (63)	9 (2)	1 (0)	
Private Middle School	15 (8)	299 (92)	1 (0)	0 (0)	0 (0)	
Govt. Secondary School	38 (17)	276 (83)	243 (74)	28 (7)	3 (1)	
Private Secondary School	5 (3)	309 (97)	0 (0)	0 (0)	0 (0)	
Govt. Senior Secondary School	26 (11)	288 (89)	233 (74)	41 (11)	14 (5)	
Private Senior Secondary School	3 (1)	311 (99)	0 (0)	0 (0)	0 (0)	
Govt. Arts and Science Degree College	0 (0)	314 (100)	14 (6)	61 (21)	238 (73)	
Private Arts and Science Degree College	0 (0)	314 (100)	0 (0)	0 (0)	1 (0)	
Govt. Engineering College	0 (0)	314 (100)	0 (0)	3 (0)	305 (98)	
Private Engineering College	0 (0)	314 (100)	0 (0)	0 (0)	6 (1)	
Govt. Medicine College	0 (0)	314 (100)	0 (0)	0 (0)	314 (100)	
Private Medicine College	0 (0)	314 (100)	0 (0)	0 (0)	0 (0)	
Govt. Management Institute	0 (0)	314 (100)	1 (0)	0 (0)	309 (99)	
Private Management Institute	0 (0)	314 (100)	0 (0)	0 (0)	4 (1)	
Govt. Polytechnic	0 (0)	314 (100)	0 (0)	2 (1)	312 (99)	
Private Polytechnic	0 (0)	314 (100)	0 (0)	0 (0)	0 (0)	
Govt. Vocational Training School/ITI	1 (1)	313 (99)	9 (2)	64 (24)	240 (73)	
Private Vocational Training School/ITI	0 (0)	314 (100)	0 (0)	0 (0)	0 (0)	
Govt. Non Formal Training Centre	0 (0)	314 (100)	0 (0)	0 (0)	312 (99)	
Private Non Formal Training Centre	1 (0)	313 (100)	0 (0)	0 (0)	1 (0)	
Govt. School For Disabled	0 (0)	314 (100)	0 (0)	0 (0)	312 (99)	
Private School For Disabled	0 (0)	314 (100)	0 (0)	0 (0)	2 (1)	
Government Others	0 (0)	314 (100)	0 (0)	0 (0)	2 (0)	
Private Others	1 (1)	313 (99)	0 (0)	0 (0)	0 (0)	

Note : Distance A : Less than 5 km; B : Between 5-10 km; C : 10+ km.; Source : Data Analysis is based on 2011 Census.



#### **DISCLAIMER**

The Terms of Use and Disclaimer of Datanet India Private Limited (hereinafter referred to as "Datanet") for use of this analysis report of **Sarkaghat Assembly Constituency (Sarkaghat Vidhan Sabha)**:-

- 1. **Assembly Factbook™** is a Registered Trade Mark owned by Datanet.
- 2. All the maps are sketched and graphical representation only and have not been drawn to the scale and also not to represent the actual geographical area or boundary of the unit.
- 3. The data for the aforesaid analysis is based on authentic sources and has been culled from the various publications of Census, CSO and NSSO for district and block level data, various central and state government departments, Central & State Elections Commissions and the concerned Returning Officers' releases, Electoral Rolls, Election results and allied publications, internal assessment, surveys, estimates and analysis. Therefore, certain adjustment of data at micro level may have been done to arrive closer to the macro data.
- 4. Data have been provided on an "As Is" and "As AVAILABLE" basis
- 5. The colours shown in the maps or diagram and charts of a particular party, alliance or AC are indicative and do not represent them.
- 6. This publication which includes maps, sheets, graphs and data would be the property under copyright of Datanet only. The user may use these for its internal study, analysis and research purposes. It's public display, re-selling or any commercial uses by the user are not allowed.
- 7. Datanet has taken due care and caution in compilation and processing of data and allied information, but does not guarantee the accuracy, adequacy or completeness of any information/analysis and will be not responsible for any errors or omissions or for the results obtained from the use of such information/analysis.
- 8. All the contents for the publication have been culled from various authentic sources and Datanet reasonably believes such sources to be reliable, but does not make any representations, express or implied as to the accuracy or fitness of use of such information. The information or contents of the information/analysis do not constitute advice and should not be relied upon in making (or refraining from making) any decision. Any reliance placed upon the information provided by Datanet is the sole responsibility and strictly at the user's risk.
- 9. In no event will Datanet be liable for any damages (including, without limitation, damages for loss of business projects, or loss of profits) arising in contract, tort or otherwise from the use of or inability to use any of its contents, or from any action taken (or refrained from being taken) as a result of using the analysis or any of its contents. Datanet its directors, owners, editors, officials, employees, distributor and agents or any associate will not be liable for any errors in the information contained or any consequences arising from the use of the contents of the provided information/analysis.
- 10. If any provision of these terms and conditions is held invalid or illegal or unenforceable for any reason by any court of competent jurisdiction, such provision shall be severed and the remainder of provisions of the terms and conditions shall continue in full force and effect as if the Term of Use had been executed with the invalid, illegal or unenforceable provision eliminated.
- 11. If there are any discrepancies in the information provided, please bring it to attention of Datanet for suitable rectification measures.

## **Buy Online This Complete Book At**

### **Datanet India eBooks Store**

www.indiastatpublications.com

or go directly at

http://www.indiastatpublications.com/ Assembly\_factbook/Himachal Pradesh/Mandi/ Sarkaghat indiastatelections

