



Himachal Pradesh

# Assembly Factbook™

Palampur Assembly Constituency



Key Electoral Data of Palampur  
Assembly Constituency (Vidhan Sabha)

Himachal Pradesh  
**Assembly Factbook**<sup>TM</sup>  
Palampur Assembly Constituency



Palampur Vidhan Sabha

## **Editor & Director**

Dr. R.K. Thukral

## **Research Editor**

Dr. Shafeeq Rahman

## **Compiled, Researched and Published by Datanet India Pvt. Ltd.**

D-100, 1st Floor,

Okhla Industrial Area, Phase-I,

New Delhi- 110020.

Ph.: 91-11- 43580781-84

Email : support@indiastatpublications.com

Website : www.indiastatelections.com

## **Online Book Store :**

www.indiastatpublications.com

**Report No. :** AFB/HP-19-0125

**ISBN :** 978-93-5822-648-5

**First Edition :** January, 2018

**Eighth Updated Edition :** January, 2025

**Price :** Rs.11500/-

US\$ 310

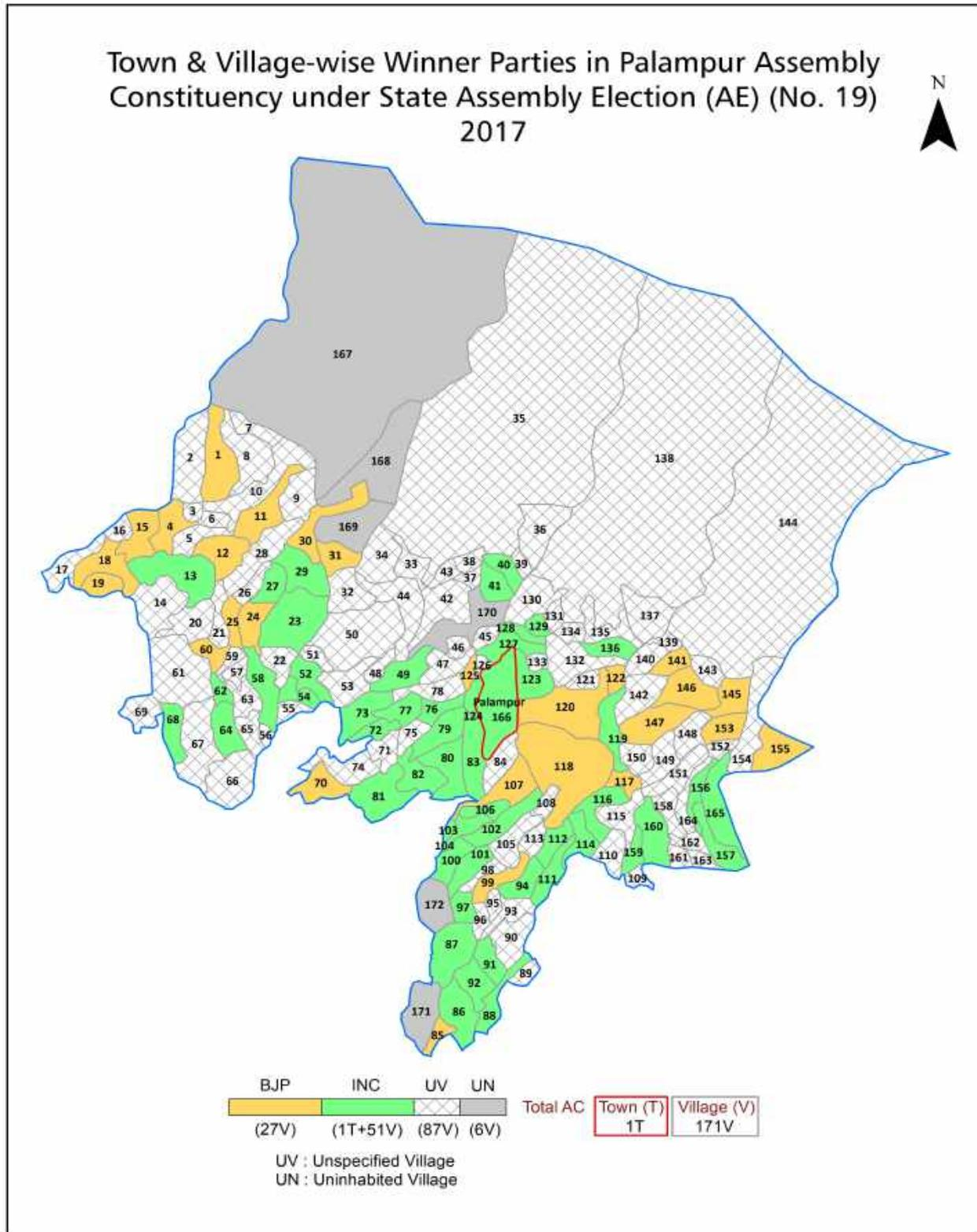
© **Datanet India Pvt. Ltd.**

All rights reserved. No part of this book may be reproduced, stored in a retrieval system or transmitted in any form or by any means, mechanical photocopying, photographing, scanning, recording or otherwise without the prior written permission of the publisher. Please refer to Disclaimer at page no. 136 for the use of this publication.

Printed in India

No.	Particulars	Page No.
	<b>Introduction</b>	
1	Assembly Constituency - (Vidhan Sabha) at a Glance   Features of Assembly as per Delimitation Commission of India (2008)	1-2
	<b>Location and Political Maps</b>	
2	Location Map   Boundaries of Assembly Constituency - (Vidhan Sabha) in District   Boundaries of Assembly Constituency under Parliamentary Constituency - (Lok Sabha)   Town & Village-wise Winner Parties- 2024, 2022, 2019, 2017, 2014, 2012 and 2009	3-11
	<b>Administrative Setup (2011)</b>	
3	District   Sub-district   Towns   Villages   Inhabited Villages   Uninhabited Villages   Village Panchayat   Intermediate Panchayat	12-20
	<b>Demographics (2011)</b>	
4	Population   Households   Rural/Urban Population   Towns and Villages by Population Size   Sex Ratio (Total & 0-6 Years)   Religious Population   Social Population   Literacy Rate	21-22
	<b>Electoral Features</b>	
5	Important Dates of Last Elections Held   Electors by Gender   Service Electors   Voters   Voters Turnout   Polling Stations & Average Number of Electors per Polling Station   Electors by Age Group   Present Elected Representatives	23-28
	<b>Historical Summary Election Results</b>	
6	Vote Share of Major Parties   Winning Margin (Number & Percentage)   Polarity of Parties   Summary Result of Assembly Segment of Parliamentary Elections 2024, 2019, 2014, 2009, 2004 and 1999   Summary Result of Assembly Elections 2022, 2017, 2012, 2007, 2003, 1998, 1993, 1990, 1985, 1982, 1977, 1972 and 1967	29-50
	<b>Polling Station Level Election Results</b>	
7	Name and Number of Polling Station 2024, 2022, 2019, 2017, 2014, 2012 and 2009   Polling Station-wise Electors, Voters & Voters Turnout 2024, 2022, 2019, 2017, 2014, 2012 and 2009   Polling Station wise Elections Results 2024, 2022, 2019, 2017, 2014, 2012 and 2009	51-116
	<b>Share of Assembly Constituency</b>	
8	Share of Assembly Constituency - (Vidhan Sabha) in State, District and Parliamentary Constituency - (Lok Sabha)	117
	<b>Socio-Economic Amenities (2011)</b>	
9	Access to Administrative Units   Agricultural, Manufacturing and Industrial Commodities   Demographic Indicators   Education   Health & Manpower   Drinking Water Supply   Sanitation   Entertainment and Receptions Infrastructure   Power   Food Allocation Distribution and Marketing of Agriculture Commodities Infrastructure   Transport and Road Infrastructure   Communication   Banking and Financial Services   Land Use   Irrigation Source	119-133
10	<b>Abbreviation &amp; Sources</b>	134-135
11	<b>Disclaimer</b>	136

Location & Political Map



## Administrative Setup

### List of Village Panchayat & Intermediate Panchayat (Block) Name - 2011

Village Name	Village Panchayat Name	Intermediate Panchayat Name
Aima (212)	Aima	Bhawarna
Ardih (21)	Barsar	Bhawarna
Arth Jhikli (45)	Arth Jhikli	Bhawarna
Arth Uparli (37)	Arth Jhikli	Bhawarna
Asanpat (42)	Darati	Bhawarna
Badehr (688)	Badehar	Panchrukhi
Badsar (20)	Barsar	Bhawarna
Bagora (67)	Bagora	Bhawarna
Bahli (81)	Drognu	Bhawarna
Bahru (249)	Diyogra	Panchrukhi
Balehr (34)	Chachian Khas	Bhawarna
Balla (26)	Balla	Bhawarna
Ban Barthari (29)	Chachian Khas	Bhawarna
Band (790)	Padiar Khar	Panchrukhi
Bandhiara (69)	Bhagotla	Bhawarna
Bandla Khas (215)	Bandla	Bhawarna
Bandla Tea Estate (213)	Aima	Bhawarna
Bandu (236)	Bharwana	Panchrukhi
Banuri (229)	Banori Khas	Panchrukhi
Banuri Khas (231)	Banori Khas	Panchrukhi
Baraham Thero (46)	Lahla Khas	Bhawarna
Bari Khas (804)	Nanahar	Baijnath
Barota (18)	Jia Khas	Bhawarna
Bhadrena (814)	Spedu	Baijnath
Bhagotla (90)	Bhagotla	Bhawarna
Bharehr (94)	Sidhpur Sarkari	Bhawarna
Bharmat Uparli (228)	Muhal Banoori	Panchrukhi
Bharron (209)	Bindraban	Bhawarna
Bhasmehr (28)	Kaloond	Bhawarna

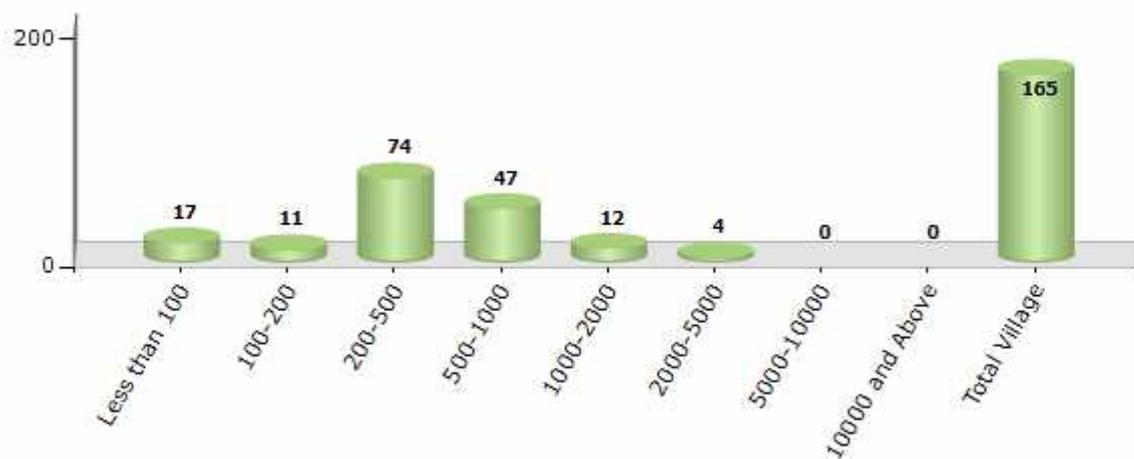
Contd....

## Demographics

### Number of Villages by Population Size - 2011

Less than 100	100-200	200-500	500-1000	1000-2000	2000-5000	5000-10000	10000 and Above	Total Village
17	11	74	47	12	4	0	0	165

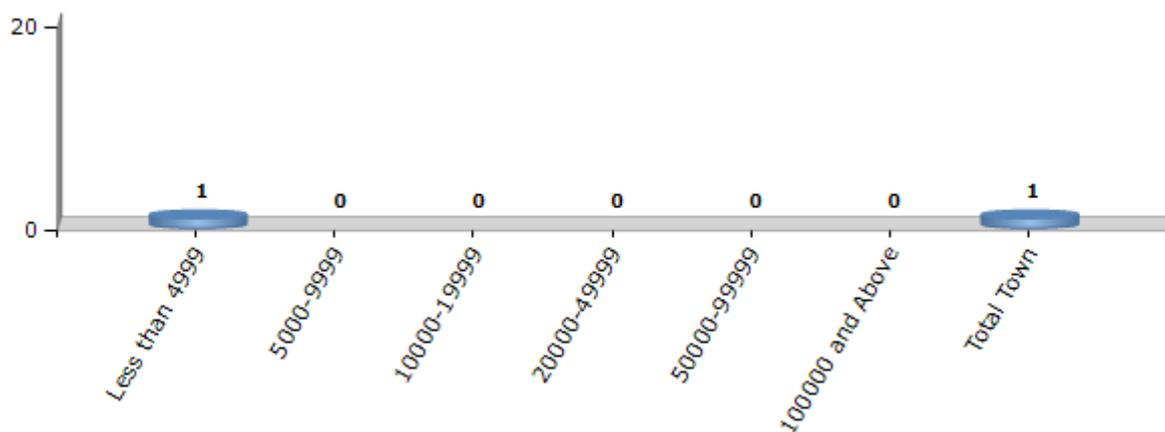
Number of Villages by Population Size - 2011



### Number of Towns by Population Size - 2011

Less than 4999	5000-9999	10000-19999	20000-49999	50000-99999	100000 and Above	Total Town
1	0	0	0	0	0	1

Number of Towns by Population Size - 2011

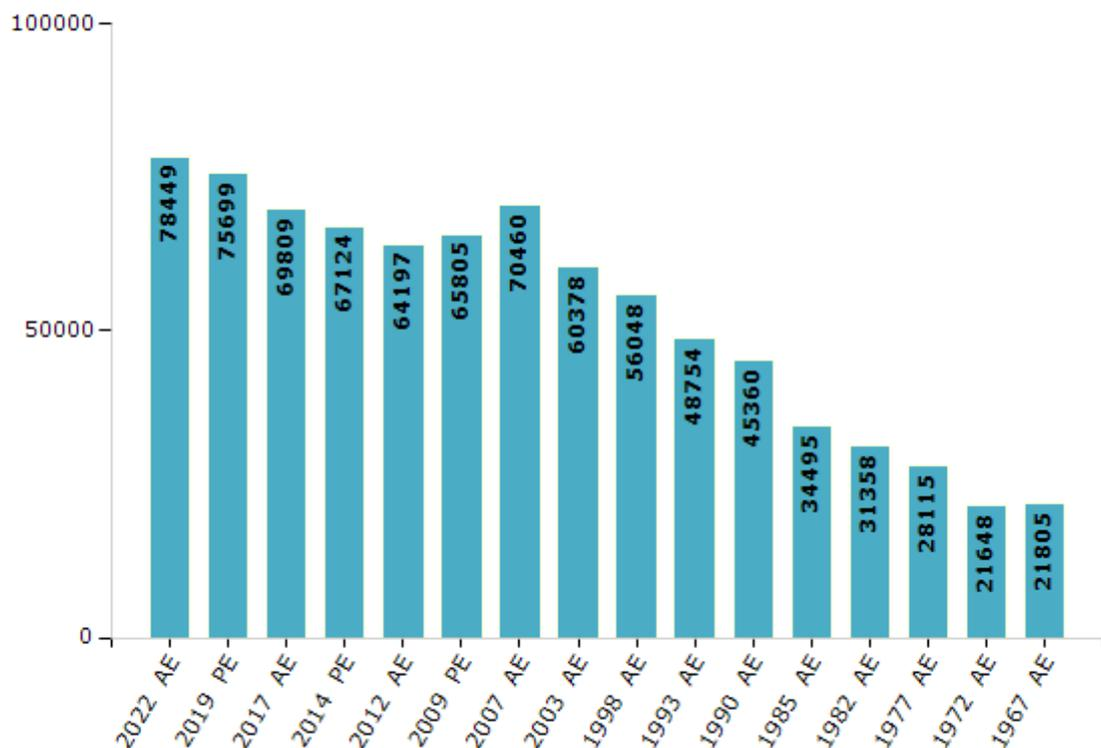


## Electoral Features

### Electors by Male & Female

Year	Male	Female	Others	Total	Year	Male	Female	Others	Total
2022 AE	40057	38392	0	78449	1998 AE	27536	28512	-	56048
2019 PE	38746	36953	0	75699	1993 AE	23758	24996	-	48754
2017 AE	35734	34075	0	69809	1990 AE	22275	23085	-	45360
2014 PE	34711	32413	0	67124	1985 AE	16633	17862	-	34495
2012 AE	33086	31111	0	64197	1982 AE	14982	16376	-	31358
2009 PE	33393	32412	-	65805	1977 AE	13966	14149	-	28115
2007 AE	35401	35059	-	70460	1972 AE	10922	10726	-	21648
2004 PE	-	-	-	-	1967 AE	-	-	-	21805
2003 AE	29838	30540	-	60378	1952 AE	-	-	-	-
1999 PE	-	-	-	-					

Number of Electors



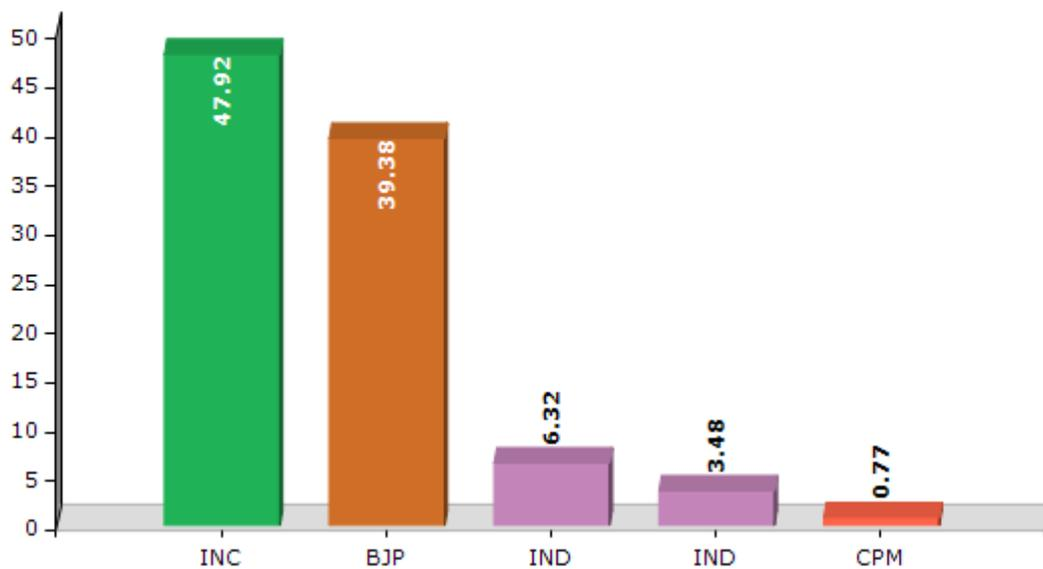
Note : AE : Assembly Election, PE : Assembly Segment of Parliamentary Election

## Historical Summary Election Results

### Summary Result of Assembly Election - 2017

Candidate Name	Party	Votes	Votes %
Ashish Butail	INC	24252	47.92
Indu Goswami	BJP	19928	39.38
Parveen Kumar	IND	3198	6.32
Baini Parshad	IND	1760	3.48
Lekh Raj	CPM	390	0.77
Suresh Kumar	IND	263	0.52
Bal Mukund	BSP	213	0.42
Kapoor Chand Choudhary	IND	169	0.33
	NOTA	435	0.86

Votes Percentage of Top Parties - 2017



## Polling Station Level Election Results

### Number and Name of Polling Stations (PS) (2022)

Number of Polling Stations	Name of Polling Stations	Number of Polling Stations	Name of Polling Stations
1	Dadh 1	22	Kathena
2	Dadh 2	23	Sukedi
3	Dadh Upper	24	Kandi
4	Kharti	25	Thala Awarla
5	Jiya	26	Bandla 1
6	Badsar	27	Bandla 2
7	Rakh	28	Sughar 1
8	Balla	29	Sughar 2
9	Rajehad 1	30	Aima 1
10	Rajehad 2	31	Aima 2
11	Chachian 1	32	Khilru
12	Chachian 2	33	Bindraban 1
13	Gopalpur 1	34	Bindraban 2
14	Gopalpur 2	35	Chimbalhar
15	Darati 1	36	Sidhpur Sarkari
16	Darati 2	37	Khalet 1
17	Hangloh	38	Khalet 2
18	Gadiara	39	Chowki 1
19	Arth Jhikli	40	Ghughar 1
20	Latwala	41	Ghugar 2
21	Bagora	42	Ghughar 3

Contd....

## Polling Station Level Election Results

### Polling Station-wise Votes Secured by Overall Top Five Parties in Palampur Assembly in Assembly Election (AE) under Kangra Parliamentary Constituency in Himachal Pradesh (2022)

Number of Polling Station	Winner - Ashish Butail (INC)	Runner-up - Trilok Kapoor (BJP)	3rd - Sanjay Bhardwaj (AAP)	4th - Suresh Kumar (BSP)	5th - ( )	NOTA	Other	Total Votes Secured
36	423	255	5	2		3	0	688
37	539	413	4	2		4	0	962
38	374	364	11	5		4	0	758
39	491	275	6	6		5	0	783
40	445	222	9	0		6	0	682
41	234	143	5	1		1	0	384
42	344	225	4	1		3	0	577
43	309	211	6	3		8	0	537
44	292	238	6	3		9	0	548
45	247	127	1	0		1	0	376
46	297	122	2	0		6	0	427
47	299	167	13	0		2	0	481
48	474	272	3	1		0	0	750
49	601	264	7	2		8	0	882
50	342	212	1	1		5	0	561
51	143	178	0	0		0	0	321
52	110	335	2	1		1	0	449
53	246	601	2	4		5	0	858
54	484	353	3	10		2	0	852
55	152	89	8	0		1	0	250
56	238	225	1	2		2	0	468
57	434	270	6	2		2	0	714
58	350	293	10	0		2	0	655
59	473	375	12	5		8	0	873
60	293	136	2	2		1	0	434
61	419	281	3	2		3	0	708
62	408	250	1	5		4	0	668
63	337	249	3	1		3	0	593
64	283	272	3	5		2	0	565
65	225	223	3	3		1	0	455
66	323	234	1	0		2	0	560
67	396	216	2	3		6	0	623
68	415	353	4	3		4	0	779
69	345	330	4	2		4	0	685
70	336	255	13	0		0	0	604

Contd....

## Polling Station Level Election Results

**Winner, Runner-up and 3rd Party Position & Winning Margin According to Polling Stations in Palampur Assembly in Assembly Election (AE) under Kangra Parliamentary Constituency in Himachal Pradesh (2022)**

Polling Station Number	Winner Party	Winner Votes (%)	Runner-up Party	Runner-up Votes (%)	Winning Margin Votes (%)	Third Party	Third Party Votes (%)	Other Votes (%)
71	INC	312 (61.9)	BJP	181 (35.91)	131 (25.99)	AAP	6 (1.19)	5 (0.99)
72	INC	496 (62.94)	BJP	281 (35.66)	215 (27.28)	AAP	5 (0.63)	6 (0.76)
73	BJP	398 (52.3)	INC	347 (45.6)	51 (6.7)	AAP	12 (1.58)	4 (0.53)
74	INC	332 (62.88)	BJP	195 (36.93)	137 (25.95)	AAP	1 (0.19)	0 (0)
75	BJP	159 (55.21)	INC	127 (44.1)	32 (11.11)	AAP	1 (0.35)	1 (0.35)
76	INC	403 (57.24)	BJP	282 (40.06)	121 (17.18)	BSP	13 (1.85)	6 (0.85)
77	INC	531 (61.39)	BJP	325 (37.57)	206 (23.82)	BSP	4 (0.46)	5 (0.58)
78	INC	127 (79.87)	BJP	29 (18.24)	98 (61.63)	AAP	1 (0.63)	2 (1.26)
79	INC	488 (55.77)	BJP	367 (41.94)	121 (13.83)	BSP	4 (0.46)	16 (1.83)
80	INC	612 (69.15)	BJP	253 (28.59)	359 (40.56)	BSP	6 (0.68)	14 (1.58)
81	INC	463 (52.61)	BJP	399 (45.34)	64 (7.27)	AAP	7 (0.8)	11 (1.25)
82	INC	194 (56.07)	BJP	148 (42.77)	46 (13.3)	AAP	1 (0.29)	3 (0.87)
83	INC	200 (53.33)	BJP	172 (45.87)	28 (7.46)	BSP	2 (0.53)	1 (0.27)
84	BJP	349 (60.7)	INC	218 (37.91)	131 (22.79)	AAP	3 (0.52)	5 (0.87)
85	BJP	366 (57.55)	INC	261 (41.04)	105 (16.51)	AAP	4 (0.63)	5 (0.79)
86	BJP	464 (50.54)	INC	446 (48.58)	18 (1.96)	AAP	2 (0.22)	6 (0.65)
87	BJP	324 (56.15)	INC	243 (42.11)	81 (14.04)	AAP	3 (0.52)	7 (1.21)
<b>Total Palampur AC</b>	<b>INC</b>	<b>29980 (53.68)</b>	<b>BJP</b>	<b>24843 (44.48)</b>	<b>5137 (9.2)</b>	<b>AAP</b>	<b>423 (0.76)</b>	<b>608 (1.09)</b>

Note :

## Socio-Economic Amenities - Rural

### Access to Education Facilities

Particulars	Number of Villages (% of Population)				
	Available	Not Available	If Not Available (Distance of Nearest Facility)		
			A	B	C
Govt. Primary School	124 (88)	41 (12)	39 (10)	0 (0)	0 (0)
Private Primary School	21 (22)	144 (78)	0 (0)	0 (0)	0 (0)
Govt. Middle School	62 (58)	103 (42)	95 (37)	3 (1)	0 (0)
Private Middle School	11 (14)	154 (86)	2 (1)	0 (0)	0 (0)
Govt. Secondary School	31 (37)	134 (63)	122 (57)	6 (1)	0 (0)
Private Secondary School	7 (9)	158 (91)	3 (1)	0 (0)	0 (0)
Govt. Senior Secondary School	17 (21)	148 (79)	126 (70)	13 (4)	3 (1)
Private Senior Secondary School	7 (10)	158 (90)	2 (1)	0 (0)	0 (0)
Govt. Arts and Science Degree College	2 (3)	163 (97)	21 (25)	55 (27)	68 (31)
Private Arts and Science Degree College	2 (3)	163 (97)	13 (10)	4 (1)	0 (0)
Govt. Engineering College	0 (0)	165 (100)	0 (0)	0 (0)	127 (76)
Private Engineering College	3 (2)	162 (98)	13 (11)	12 (6)	10 (4)
Govt. Medicine College	0 (0)	165 (100)	0 (0)	17 (9)	145 (88)
Private Medicine College	0 (0)	165 (100)	0 (0)	0 (0)	3 (3)
Govt. Management Institute	0 (0)	165 (100)	0 (0)	8 (4)	105 (60)
Private Management Institute	1 (2)	164 (98)	17 (12)	22 (15)	12 (8)
Govt. Polytechnic	0 (0)	165 (100)	0 (0)	0 (0)	159 (96)
Private Polytechnic	0 (0)	165 (100)	0 (0)	5 (3)	1 (1)
Govt. Vocational Training School/ITI	1 (2)	164 (98)	30 (24)	42 (27)	92 (47)
Private Vocational Training School/ITI	0 (0)	165 (100)	0 (0)	0 (0)	0 (0)
Govt. Non Formal Training Centre	1 (0)	164 (100)	12 (11)	45 (25)	98 (57)
Private Non Formal Training Centre	1 (4)	164 (96)	8 (3)	0 (0)	0 (0)
Govt. School For Disabled	0 (0)	165 (100)	0 (0)	3 (1)	123 (73)
Private School For Disabled	0 (0)	165 (100)	21 (12)	18 (14)	0 (0)
Government Others	0 (0)	165 (100)	0 (0)	0 (0)	165 (100)
Private Others	0 (0)	165 (100)	0 (0)	0 (0)	0 (0)

Note : Distance A : Less than 5 km; B : Between 5-10 km; C : 10+ km.; Source : Data Analysis is based on 2011 Census.

## DISCLAIMER

The Terms of Use and Disclaimer of Datanet India Private Limited (hereinafter referred to as "Datanet") for use of this analysis report of **Palampur Assembly Constituency (Palampur Vidhan Sabha)** :-

1. **Assembly Factbook™** is a Registered Trade Mark owned by Datanet.
2. All the maps are sketched and graphical representation only and have not been drawn to the scale and also not to represent the actual geographical area or boundary of the unit.
3. The data for the aforesaid analysis is based on authentic sources and has been culled from the various publications of Census, CSO and NSSO for district and block level data, various central and state government departments, Central & State Elections Commissions and the concerned Returning Officers' releases, Electoral Rolls, Election results and allied publications, internal assessment, surveys, estimates and analysis. Therefore, certain adjustment of data at micro level may have been done to arrive closer to the macro data.
4. Data have been provided on an "As Is" and "As AVAILABLE" basis
5. The colours shown in the maps or diagram and charts of a particular party, alliance or AC are indicative and do not represent them.
6. This publication which includes maps, sheets, graphs and data would be the property under copyright of Datanet only. The user may use these for its internal study, analysis and research purposes. It's public display, re-selling or any commercial uses by the user are not allowed.
7. Datanet has taken due care and caution in compilation and processing of data and allied information, but does not guarantee the accuracy, adequacy or completeness of any information/analysis and will be not responsible for any errors or omissions or for the results obtained from the use of such information/analysis.
8. All the contents for the publication have been culled from various authentic sources and Datanet reasonably believes such sources to be reliable, but does not make any representations, express or implied as to the accuracy or fitness of use of such information. The information or contents of the information/analysis do not constitute advice and should not be relied upon in making (or refraining from making) any decision. Any reliance placed upon the information provided by Datanet is the sole responsibility and strictly at the user's risk.
9. In no event will Datanet be liable for any damages (including, without limitation, damages for loss of business projects, or loss of profits) arising in contract, tort or otherwise from the use of or inability to use any of its contents, or from any action taken (or refrained from being taken) as a result of using the analysis or any of its contents. Datanet its directors, owners, editors, officials, employees, distributor and agents or any associate will not be liable for any errors in the information contained or any consequences arising from the use of the contents of the provided information/analysis.
10. If any provision of these terms and conditions is held invalid or illegal or unenforceable for any reason by any court of competent jurisdiction, such provision shall be severed and the remainder of provisions of the terms and conditions shall continue in full force and effect as if the Term of Use had been executed with the invalid, illegal or unenforceable provision eliminated.
11. If there are any discrepancies in the information provided, please bring it to attention of Datanet for suitable rectification measures.

Buy Online This Complete Book At  
**Datanet India eBooks Store**

[www.indiastatpublications.com](http://www.indiastatpublications.com)

or go directly at

[http://www.indiastatpublications.com/  
Assembly\\_factbook/Himachal Pradesh/Kangra/ Palampur](http://www.indiastatpublications.com/Assembly_factbook/Himachal%20Pradesh/Kangra/Palampur)

 **indiastat**elections

ISBN : 978-93-5822-648-5



9 789358 226485