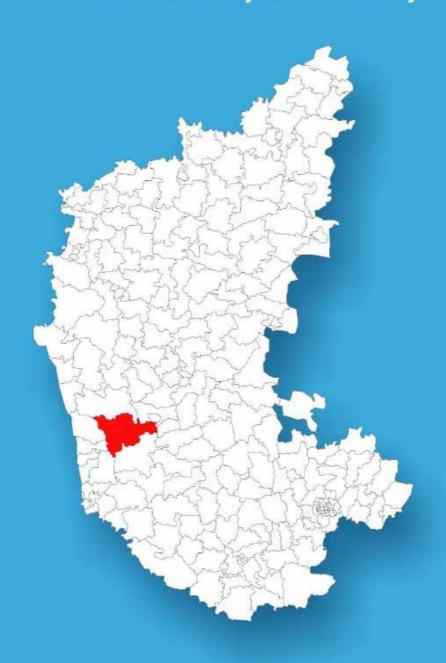


Karnataka

Assembly Factbook™

Tirthahalli Assembly Constituency



Key Electoral Data of Tirthahalli Assembly Constituency (Vidhan Sabha)



Karnataka Assembly Factbook™

Tirthahalli Assembly Constituency



Tirthahalli Vidhan Sabha

Editor & Director

Dr. R.K. Thukral

Research Editor

Dr. Shafeeq Rahman

Compiled, Researched and Published by

Datanet India Pvt. Ltd.

D-100, 1st Floor, Okhla Industrial Area, Phase-I, New Delhi- 110020.

Ph.: 91-11- 43580781-84

Email: support@indiastatpublications.com Website: http://www.indiastatelections.com

Online Book Store:

www.indiastatpublications.com

Report No.: AFB/KA-114-0125

ISBN: 978-93-5802-233-9

First Edition: January, 2018

Eighth Updated Edition: January, 2025

Price: Rs.11500/-

US\$ 310

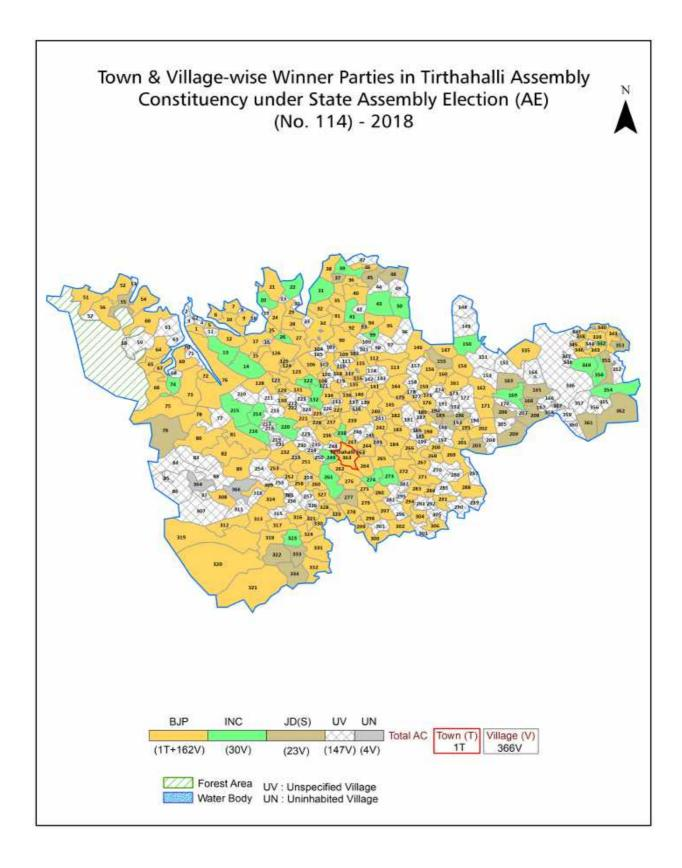
© Datanet India Pvt. Ltd.

All rights reserved. No part of this book may be reproduced, stored in a retrieval system or transmitted in any form or by any means, mechanical photocopying, photographing, scanning, recording or otherwise without the prior written permission of the publisher. Please refer to Disclaimer at page no. 243 for the use of this publication.

Printed in India

No.	Particulars	Page No.			
1	Introduction Assembly Constituency - (Vidhan Sabha) at a Glance Features of Assembly as per Delimitation Commission of India (2008)	1-2			
	Location and Political Maps				
2	Location Map Boundaries of Assembly Constituency - (Vidhan Sabha) in District Boundaries of Assembly Constituency under Parliamentary Constituency - (Lok Sabha) Town & Village-wise Winner Parties- 2024, 2023, 2019, 2018, 2014, 2013 and 2009	3-11			
	Administrative Setup (2011)				
3	District Sub-district Towns Villages Inhabited Villages Uninhabited Villages Village Panchayat Intermediate Panchayat	12-30			
	Demographics (2011)				
4	Population Households Rural/Urban Population Towns and Villages by Population Size Sex Ratio (Total & 0-6 Years) Religious Population Social Population Literacy Rate	31-32			
	Electoral Features				
5	Important Dates of Last Elections Held Electors by Gender Service Electors Voters Voters Turnout Polling Stations & Average Number of Electors per Polling Station Electors by Age Group Present Elected Representatives	33-38			
	Historical Summary Election Results				
6	Vote Share of Major Parties Winning Margin (Number & Percentage) Polarity of Parties Summary Result of Assembly Segment of Parliamentary Elections 2024, 2019, 2014, 2009, 2004 and 1999 Summary Result of Assembly Elections 2023, 2018, 2013, 2008, 2004, 1999, 1994, 1989, 1985, 1983, 1978, 1972, 1967, 1962 and 1957	39-62			
	Polling Station Level Election Results				
7	Name and Number of Polling Station 2024, 2023, 2019, 2018, 2014, 2013 and 2009 Polling Station-wise Electors, Voters & Voters Turnout 2024, 2023, 2019, 2018, 2014, 2013 and 2009 Polling Station wise Elections Results 2024, 2023, 2019, 2018, 2014, 2013 and 2009	63-223			
	Share of Assembly Constituency				
8	Share of Assembly Constituency - (Vidhan Sabha) in State, District and Parliamentary Constituency - (Lok Sabha)	224			
	Socio-Economic Amenities (2011)				
9	Access to Administrative Units Agricultural, Manufacturing and Industrial Commodities Demographic Indicators Education Health & Manpower Drinking Water Supply Sanitation Entertainment and Recreations Infrastructure Power Food Allocation Distribution and Marketing of Agriculture Commodities Infrastructure Transport and Road Infrastructure Communication Banking and Financial Services Land Use Irrigation Source				
10	Abbreviation & Sources	241-242			
11	Disclaimer	243			

Location & Political Map



Administrative Setup

List of Village Panchayat & Intermediate Panchayat (Block) Name - 2011

		Name
Adagodi	Hosuru	Hosanagara
Adinasara	Kannangi	Tirthahalli
Agalabagilu	Araga	Tirthahalli
Agasadi	Guddekoppa	Tirthahalli
Aklapura	Triyambakapura	Tirthahalli
Alageri	Heggodu	Tirthahalli
Alase	Hanagere	Tirthahalli
Almane	Devangi	Tirthahalli
Alur	Hunchadakatte	Tirthahalli
Amrutha	Amrutha	Hosanagara
Anadagadoduru	Anadagadoduru	Hosanagara
Andagere	Harogolige	Tirthahalli
Anegadde	Humcha	Hosanagara
Angalagodige	Shedgar	Tirthahalli
Araga	Araga	Tirthahalli
Aralapura	Hodala-Aralapura	Tirthahalli
Aralasurali	Aralasurali	Tirthahalli
Aramane Koppa	Aramane Koppa	Hosanagara
Aranalli	Hanagere	Tirthahalli
Arehalli	Arehalli	Tirthahalli
Attigadde	Kannangi	Tirthahalli
Baggodige	Naalur Kolige	Tirthahalli
Balagatte	Devangi	Tirthahalli
Balagodu	Aralasurali	Tirthahalli
Balehalli	Bidaragodu	Tirthahalli
Balekoppa	Thrinive	Hosanagara
Bandya	Aralasurali	Tirthahalli
Basavanabyana	Mudugoppa (Nagara)	Hosanagara
Basavanagadde	Hanagere	Tirthahalli

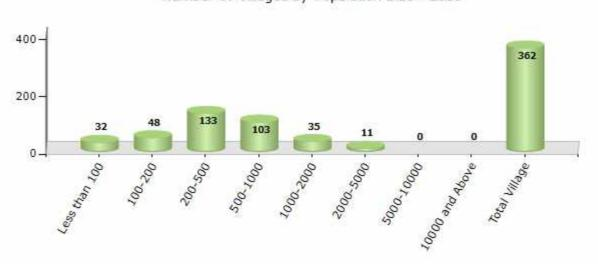


Demographic

Number of Villages by Population Size - 2011

Less than 100	100- 200	200- 500	500- 1000	1000- 2000	2000- 5000	5000- 10000	10000 and Above	Total Village
32	48	133	103	35	11	0	0	362

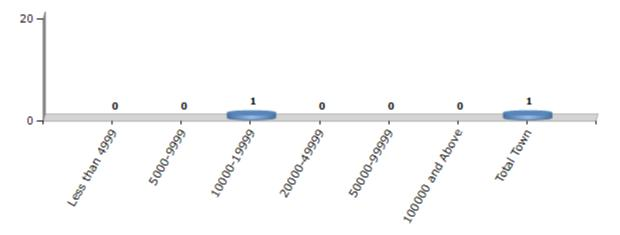
Number of Villages by Population Size - 2011



Number of Towns by Population Size - 2011

Less than	5000-9999	10000-	20000-	50000-	100000 and	Total
4999		19999	49999	99999	Above	Town
0	0	1	0	0	0	1

Number of Towns by Population Size - 2011



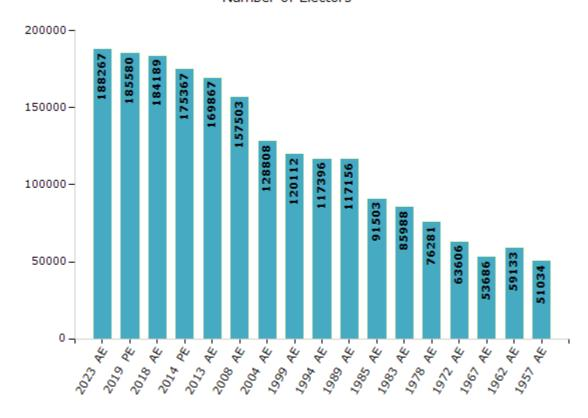
Electoral Features

Electors by Male & Female

Year	Male	Female	Others	Total
2023 AE	92998	95269	0	188267
2019 PE	92029	93548	3	185580
2018 AE	91557	92632	0	184189
2014 PE	87696	87667	4	175367
2013 AE	85080	84783	4	169867
2009 PE	-	-	-	-
2008 AE	79030	78473	-	157503
2004 PE	-	-	-	-
2004 AE	64126	64682	-	128808
1999 PE	-	-	-	-

Year	Male	Female	Others	Total
1999 AE	59510	60602	-	120112
1994 AE	58747	58649	-	117396
1989 AE	59610	57546	-	117156
1985 AE	47880	43623	-	91503
1983 AE	45409	40579	-	85988
1978 AE	39877	36404	-	76281
1972 AE	33464	30142	-	63606
1967 AE	-	-	-	53686
1962 AE	-	-	-	59133
1957 AE	-	-	-	51034

Number of Electors



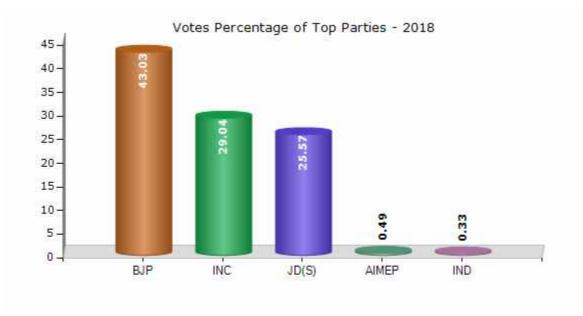
Note: AE: Assembly Election, PE: Assembly Segment of Parliamentary Election



Historical Summary Election Results

Summary Result of Assembly Election - 2018

Candidate Name	Party	Votes	Votes %
Araga Jnanendra	ВЈР	67527	43.03
Kimmane Rathnakara	INC	45572	29.04
R.M. Manjunatha Gowda	JD(S)	40127	25.57
A.Putthabba	AIMEP	762	0.49
Srilatha Shetty	IND	525	0.33
Srinivasa N S	IND	477	0.3
T Muneer	IND	396	0.25
Rathnakara	IND	339	0.22
	NOTA	1195	0.76



Polling Station Level Election Results

Number and Name of Polling Stations (PS) (2023)

Number of Polling Stations	Name of Polling Stations	Number of Polling Stations	Name of Polling Stations
1	Government Senior Primary School, Adagodi	22	Government Senior Primary School, Varambally
2	Government Senior Primary School, Kodur	23	Government Junior Primary School, Savantur
3	Govt Senior Primary School, Karemati	24	Karnataka Public School Amrita Prauda School Division Amrita Garthikere
4	Government Higher Primary School, Kote Tariga, Tariga Village.	25	Government Junior Primary School, Shivapura
5	Government Junior Primary School, Kanbandur	26	Karnataka Public School Amrut Primary School Division Garthikere
6	Government Senior Primary School, Thalale	27	Govt Senior Primary School, Bidarhalli
7	Government Senior Primary School, Highwaypura (Moogudti Village)	28	Government Junior Primary School, Vadahosahalli
8	Government Junior Primary School Jamballi	29	At Government Anganwadi Building, Array
9	Government Senior Primary School, Karigerasu	30	Government Senior Primary School, (Right Side) Hosahalli
10	Government Senior Primary School, Yalagallu	31	Government Senior Primary School, Malalakoppa,
11	Anganwadi Centre, Behalli	32	Gram Panchayat Office, Mathur
12	Government Junior Primary School, Vasave	33	Govt Senior Primary School, Mathur
13	Government Senior Primary School Upper Besige	34	Government Senior Primary School, (Left), Hosahalli
14	Government Senior Primary School, Hebburuli	35	Government Senior Primary School, Hosakoppa
15	Government Senior Primary School, Sampekatte- Moorukai (Hosur Village)	36	Government Senior Primary School, Huthalli
16	Government Junior Primary School, Kumbale (Manjagalale Village)	37	Government Senior Primary School, Aluru Hoskoppa
17	Government Senior Primary School, Mattikai	38	Government Senior Primary School, Hundakatte
18	Government Senior Primary School, Matthimane (Aramanekoppa Village)	39	Government Senior Primary School, Kadasor, Nagarahalli
19	Govt High School, Raanagiri, Ramachandrapura	40	Government Junior Primary School, Keelambi
20	Govt Senior Primary School Hania	41	Government Junior Primary School, Nivanne
21	Government Junior Primary School, Goragodu	42	Government Senior Primary School, Trinive

Polling Station Level Election Results

Polling Station-wise Votes Secured by Overall Top Five Parties in Tirthahalli Assembly in Assembly Election (AE) under Shimoga Parliamentary Constituency in Karnataka (2023)

Number of Polling Station		Runner-up - Kimmane Ratnakar (INC)	3rd - Yadur Rajaram (JD(S))	4th - Salur Shivakumar Gowda (AAP)	5th - Aruna Kanahalli (KRS)	NOTA	Other	Total Votes Secured
36	158	184	8	0	1	0	0	351
37	210	155	1	0	0	0	0	366
38	377	326	20	5	3	8	0	739
39	401	422	7	5	1	2	0	838
40	163	97	4	1	0	3	0	268
41	132	152	4	1	1	5	0	295
42	508	335	19	1	1	7	0	871
43	247	97	2	0	3	2	0	351
44	628	331	19	2	1	10	0	991
45	228	311	8	2	0	2	0	551
46	191	177	1	0	0	3	0	372
47	397	408	9	1	1	9	0	825
48	346	332	8	1	3	6	0	696
49	89	137	1	1	0	1	0	229
50	414	501	12	2	0	7	0	936
51	355	285	3	1	1	4	0	649
52	141	212	7	0	0	3	0	363
53	453	429	8	3	0	2	0	895
54	300	440	6	3	3	2	0	754
55	331	380	5	3	1	5	0	725
56	159	587	4	0	0	6	0	756
57	329	398	47	3	2	6	0	785
58	468	563	30	6	5	8	0	1080
59	576	406	10	4	1	5	0	1002
60	296	301	10	3	0	4	0	614
61	280	117	6	3	0	1	0	407
62	408	233	9	2	2	6	0	660
63	212	440	8	1	3	1	0	665
64	58	46	2	0	0	1	0	107
65	156	135	5	0	1	1	0	298
66	193	148	5	1	4	3	0	354
67	154	151	4	1	1	1	0	312
68	151	84	6	0	0	3	0	244
69	86	61	15	1	1	0	0	164
70	464	435	10	3	0	8	0	920



Polling Station Level Election Results

Winner, Runner-up and 3rd Party Position & Winning Margin According to Polling Stations in Tirthahalli Assembly in Assembly Election (AE) under Shimoga Parliamentary Constituency in Karnataka (2023)

Polling Station Number	Winner Party	Winner Votes (%)	Runner- up Party	Runner- up Votes (%)	Winning Margin Votes (%)	Third Party	Third Party Votes (%)	Other Votes (%)
71	ВЈР	377 (54.72)	INC	303 (43.98)	74 (10.74)	JD(S)	4 (0.58)	5 (0.73)
72	INC	174 (51.48)	ВЈР	153 (45.27)	21 (6.21)	JD(S)	6 (1.78)	5 (1.48)
73	ВЈР	317 (68.91)	INC	135 (29.35)	182 (39.56)	JD(S)	6 (1.3)	2 (0.43)
74	ВЈР	189 (58.88)	INC	118 (36.76)	71 (22.12)	JD(S)	6 (1.87)	8 (2.49)
75	ВЈР	77 (50.99)	INC	71 (47.02)	6 (3.97)	JD(S)	3 (1.99)	0 (0)
76	ВЈР	192 (52.32)	INC	165 (44.96)	27 (7.36)	JD(S)	7 (1.91)	3 (0.82)
77	ВЈР	416 (52.39)	INC	357 (44.96)	59 (7.43)	JD(S)	13 (1.64)	8 (1.01)
78	INC	425 (55.56)	ВЈР	321 (41.96)	104 (13.6)	JD(S)	6 (0.78)	13 (1.7)
79	ВЈР	458 (53.32)	INC	380 (44.24)	78 (9.08)	JD(S)	10 (1.16)	11 (1.28)
80	INC	303 (50.17)	ВЈР	288 (47.68)	15 (2.49)	JD(S)	6 (0.99)	7 (1.16)
81	ВЈР	148 (59.44)	INC	98 (39.36)	50 (20.08)	AAP	1 (0.4)	2 (0.8)
82	INC	290 (54.1)	ВЈР	235 (43.84)	55 (10.26)	JD(S)	7 (1.31)	4 (0.75)
83	INC	256 (68.82)	ВЈР	109 (29.3)	147 (39.52)	JD(S)	4 (1.08)	3 (0.81)
84	ВЈР	357 (50.28)	INC	342 (48.17)	15 (2.11)	JD(S)	5 (0.7)	6 (0.85)
85	ВЈР	444 (63.88)	INC	215 (30.94)	229 (32.94)	JD(S)	21 (3.02)	15 (2.16)
86	ВЈР	286 (57.66)	INC	199 (40.12)	87 (17.54)	JD(S)	5 (1.01)	6 (1.21)
87	ВЈР	394 (62.64)	INC	213 (33.86)	181 (28.78)	JD(S)	15 (2.38)	7 (1.11)
88	ВЈР	451 (65.74)	INC	218 (31.78)	233 (33.96)	AAP	5 (0.73)	12 (1.75)
89	ВЈР	422 (50.06)	INC	409 (48.52)	13 (1.54)	JD(S)	5 (0.59)	7 (0.83)
90	ВЈР	444 (48.52)	INC	444 (48.52)	0 (0)	JD(S)	13 (1.42)	14 (1.53)
91	INC	423 (47.69)	ВЈР	419 (47.24)	4 (0.45)	JD(S)	21 (2.37)	24 (2.71)
92	ВЈР	516 (59.93)	INC	318 (36.93)	198 (23)	JD(S)	24 (2.79)	3 (0.35)
93	ВЈР	400 (50.31)	INC	358 (45.03)	42 (5.28)	JD(S)	27 (3.4)	10 (1.26)
94	ВЈР	406 (52.73)	INC	353 (45.84)	53 (6.89)	JD(S)	4 (0.52)	7 (0.91)
95	ВЈР	411 (60.53)	INC	250 (36.82)	161 (23.71)	JD(S)	9 (1.33)	9 (1.33)
96	INC	432 (84.38)	ВЈР	76 (14.84)	356 (69.54)	JD(S)	4 (0.78)	0 (0)
97	ВЈР	411 (52.83)	INC	331 (42.54)	80 (10.29)	JD(S)	26 (3.34)	10 (1.29)
98	INC	244 (53.51)	ВЈР	198 (43.42)	46 (10.09)	JD(S)	12 (2.63)	2 (0.44)
99	INC	374 (66.67)	ВЈР	175 (31.19)	199 (35.48)	JD(S)	11 (1.96)	1 (0.18)
100	INC	217 (51.3)	ВЈР	196 (46.34)	21 (4.96)	JD(S)	4 (0.95)	6 (1.42)
101	ВЈР	312 (54.17)	INC	252 (43.75)	60 (10.42)	JD(S)	9 (1.56)	3 (0.52)
102	ВЈР	154 (52.56)	INC	126 (43)	28 (9.56)	JD(S)	7 (2.39)	6 (2.05)
103	ВЈР	273 (49.1)	INC	262 (47.12)	11 (1.98)	JD(S)	19 (3.42)	2 (0.36)
104	ВЈР	282 (57.91)	INC	196 (40.25)	86 (17.66)	JD(S)	5 (1.03)	4 (0.82)
105	ВЈР	518 (55.11)	INC	379 (40.32)	139 (14.79)	JD(S)	19 (2.02)	24 (2.55)



Socio-Economic Amenities - Rural

Access to Education Facilities

	Number of Village (% of Population)						
Particulars	Available	Not Available	If Not Available (Distance of Nearest Facility)				
			A	В	С		
Govt. Primary School	259 (88)	103 (12)	77 (8)	23 (3)	0 (0)		
Private Primary School	17 (13)	345 (87)	0 (0)	1 (0)	0 (0)		
Govt. Middle School	173 (67)	189 (33)	117 (20)	66 (11)	0 (0)		
Private Middle School	17 (13)	345 (87)	1 (0)	2 (0)	0 (0)		
Govt. Secondary School	45 (26)	317 (74)	154 (35)	139 (32)	14 (3)		
Private Secondary School	8 (3)	354 (97)	1 (0)	1 (1)	3 (1)		
Govt. Senior Secondary School	10 (8)	352 (92)	70 (20)	157 (45)	121 (26)		
Private Senior Secondary School	4 (4)	358 (96)	1 (1)	2 (0)	0 (0)		
Govt. Arts and Science Degree College	1 (1)	361 (99)	10 (4)	78 (25)	224 (57)		
Private Arts and Science Degree College	1 (2)	361 (98)	14 (3)	24 (5)	10 (3)		
Govt. Engineering College	0 (0)	362 (100)	0 (0)	0 (0)	0 (0)		
Private Engineering College	0 (0)	362 (100)	0 (0)	10 (6)	352 (94)		
Govt. Medicine College	0 (0)	362 (100)	23 (10)	72 (21)	267 (69)		
Private Medicine College	0 (0)	362 (100)	0 (0)	0 (0)	0 (0)		
Govt. Management Institute	0 (0)	362 (100)	0 (0)	0 (0)	0 (0)		
Private Management Institute	0 (0)	362 (100)	4 (3)	33 (13)	325 (83)		
Govt. Polytechnic	1 (0)	361 (100)	3 (2)	51 (18)	169 (41)		
Private Polytechnic	0 (0)	362 (100)	2 (2)	14 (5)	122 (33)		
Govt. Vocational Training School/ITI	2 (2)	360 (98)	7 (2)	72 (24)	215 (55)		
Private Vocational Training School/ITI	0 (0)	362 (100)	2 (2)	14 (3)	50 (12)		
Govt. Non Formal Training Centre	0 (0)	362 (100)	6 (2)	66 (21)	202 (54)		
Private Non Formal Training Centre	0 (0)	362 (100)	1 (1)	12 (4)	75 (17)		
Govt. School For Disabled	0 (0)	362 (100)	1 (0)	11 (4)	269 (74)		
Private School For Disabled	0 (0)	362 (100)	1 (0)	3 (3)	77 (19)		
Government Others	3 (5)	359 (95)	1 (0)	9 (3)	342 (90)		
Private Others	0 (0)	362 (100)	0 (0)	0 (0)	7 (1)		

 $Note: Distance\ A: Less\ than\ 5\ km;\ B: Between\ 5-10\ km;\ C: 10+\ km.;\ Source: Data\ Analysis\ is\ based\ on\ 2011\ Census.$



DISCLAIMER

The Terms of Use and Disclaimer of Datanet India Private Limited (hereinafter referred to as "Datanet") for use of this analysis report of **Tirthahalli Assembly Constituency (Tirthahalli Vidhan Sabha)**:-

- 1. **Assembly Factbook™** is a Registered Trade Mark owned by Datanet.
- 2. All the maps are sketched and graphical representation only and have not been drawn to the scale and also not to represent the actual geographical area or boundary of the unit.
- 3. The data for the aforesaid analysis is based on authentic sources and has been culled from the various publications of Census, CSO and NSSO for district and block level data, various central and state government departments, Central & State Elections Commissions and the concerned Returning Officers' releases, Electoral Rolls, Election results and allied publications, internal assessment, surveys, estimates and analysis. Therefore, certain adjustment of data at micro level may have been done to arrive closer to the macro data.
- 4. Data have been provided on an "As Is" and "As AVAILABLE" basis
- 5. The colours shown in the maps or diagram and charts of a particular party, alliance or AC are indicative and do not represent them.
- 6. This publication which includes maps, sheets, graphs and data would be the property under copyright of Datanet only. The user may use these for its internal study, analysis and research purposes. It's public display, re-selling or any commercial uses by the user are not allowed.
- 7. Datanet has taken due care and caution in compilation and processing of data and allied information, but does not guarantee the accuracy, adequacy or completeness of any information/analysis and will be not responsible for any errors or omissions or for the results obtained from the use of such information/analysis.
- 8. All the contents for the publication have been culled from various authentic sources and Datanet reasonably believes such sources to be reliable, but does not make any representations, express or implied as to the accuracy or fitness of use of such information. The information or contents of the information/analysis do not constitute advice and should not be relied upon in making (or refraining from making) any decision. Any reliance placed upon the information provided by Datanet is the sole responsibility and strictly at the user's risk.
- 9. In no event will Datanet be liable for any damages (including, without limitation, damages for loss of business projects, or loss of profits) arising in contract, tort or otherwise from the use of or inability to use any of its contents, or from any action taken (or refrained from being taken) as a result of using the analysis or any of its contents. Datanet its directors, owners, editors, officials, employees, distributor and agents or any associate will not be liable for any errors in the information contained or any consequences arising from the use of the contents of the provided information/analysis.
- 10. If any provision of these terms and conditions is held invalid or illegal or unenforceable for any reason by any court of competent jurisdiction, such provision shall be severed and the remainder of provisions of the terms and conditions shall continue in full force and effect as if the Term of Use had been executed with the invalid, illegal or unenforceable provision eliminated.
- 11. If there are any discrepancies in the information provided, please bring it to attention of Datanet for suitable rectification measures.

Buy Online This Complete Book At

Datanet India eBooks Store

www.indiastatpublications.com

or go directly at

http://www.indiastatpublications.com/ Assembly_factbook/Karnataka/Shimoga/ Tirthahalli indiastatelections

