

# Karnataka Assembly Factbook<sup>™</sup>

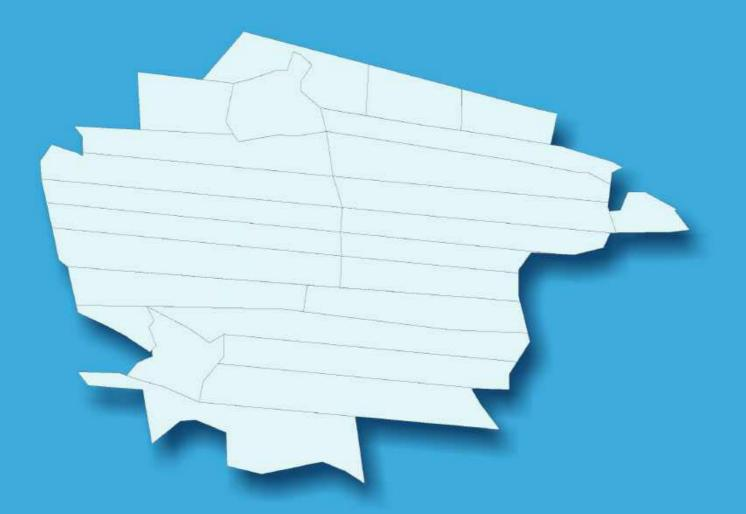
Narasimharaja Assembly Constituency



Key Electoral Data of Narasimharaja Assembly Constituency (Vidhan Sabha)

(i) indiastat publications

# Karnataka Assembly Factbook<sup>™</sup> Narasimharaja Assembly Constituency



## Narasimharaja Vidhan Sabha

#### **Editor & Director**

Dr. R.K. Thukral

#### **Research Editor**

Dr. Shafeeq Rahman

### Compiled, Researched and Published by

Datanet India Pvt. Ltd. D-100, 1st Floor, Okhla Industrial Area, Phase-I, New Delhi- 110020. Ph.: 91-11- 43580781-84 Email : support@indiastatpublications.com Website : http://www.indiastatelections.com

#### **Online Book Store :**

www.indiastatpublications.com

**Report No. :** AFB/KA-218-0125

**ISBN :** 978-93-5802-157-8

First Edition : January, 2018

#### Eighth Updated Edition : January, 2025

Price : Rs.11500/-

US\$ 310

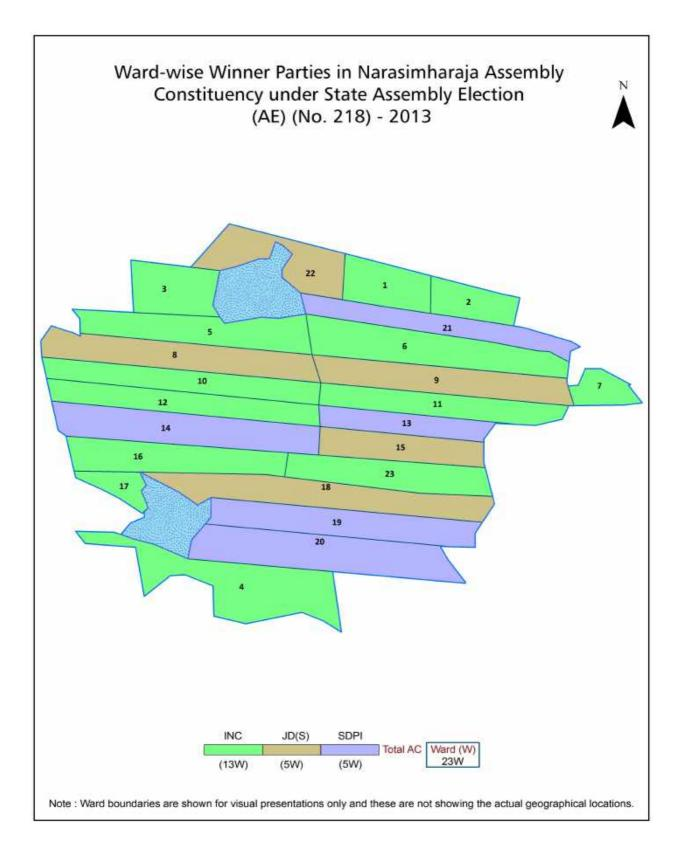
#### © Datanet India Pvt. Ltd.

All rights reserved. No part of this book may be reproduced, stored in a retrieval system or transmitted in any form or by any means, mechanical photocopying, photographing, scanning, recording or otherwise without the prior written permission of the publisher. Please refer to Disclaimer at page no. 173 for the use of this publication.

Printed in India

No.	Particulars	Page No.
1	<b>Introduction</b> Assembly Constituency - (Vidhan Sabha) at a Glance   Features of Assembly as per Delimitation Commission of India (2008)	1-2
2	Location and Political Maps Location Map   Boundaries of Assembly Constituency - (Vidhan Sabha) in District   Boundaries of Assembly Constituency under Parliamentary Constituency - (Lok Sabha)   Ward-wise Winner Parties- 2024, 2019, 2018, 2014, 2013 and 2009	3-11
3	Administrative Setup (2011) District   Sub-district   Towns   Villages   Inhabited Villages   Uninhabited Villages   Village Panchayat   Intermediate Panchayat	12
4	<b>Demographics (2011)</b> Population   Households   Rural/Urban Population   Ward by Population Size   Sex Ratio (Total & 0-6 Years)   Religious Population   Social Population   Literacy Rate	13-14
5	<b>Electoral Features</b> Important Dates of Last Elections Held   Electors by Gender   Service Electors   Voters   Voters Turnout   Polling Stations & Average Number of Electors per Polling Station   Electors by Age Group   Present Elected Representatives	15-20
6	Historical Summary Election Results Vote Share of Major Parties   Winning Margin (Number & Percentage)   Polarity of Parties   Summary Result of Assembly Segment of Parliamentary Elections 2024, 2019, 2014, 2009, 2004 and 1999   Summary Result of Assembly Elections 2023, 2018, 2013, 2008, 2004, 1999, 1994, 1989, 1985, 1983, 1978, 1972 and 1967	21-42
7	<b>Polling Station Level Election Results</b> Name and Number of Polling Station 2024, 2019, 2018, 2014, 2013 and 2009   Polling Station-wise Electors, Voters & Voters Turnout 2024, 2019, 2018, 2014, 2013 and 2009   Polling Station wise Elections Results 2024, 2019, 2018, 2014, 2013 and 2009	43-167
8	Share of Assembly Constituency Share of Assembly Constituency - (Vidhan Sabha) in State, District and Parliamentary Constituency - (Lok Sabha)	168
9	Abbreviation & Sources	171-172
10	Disclaimer	173

#### Location & Political Map



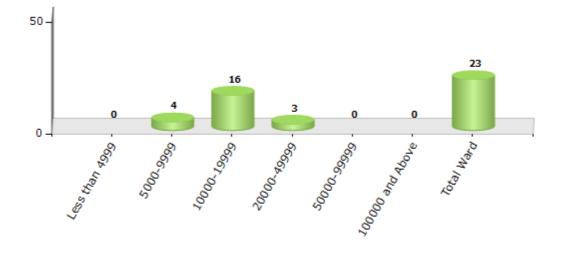


#### **Demographics**

#### Number of Ward by Population Size - 2011

Less than	5000-9999	10000-	20000-	50000-	100000 and	Total
4999		19999	49999	99999	Above	Ward
0	4	16	3	0	0	23

Number of Ward by Population Size - 2011





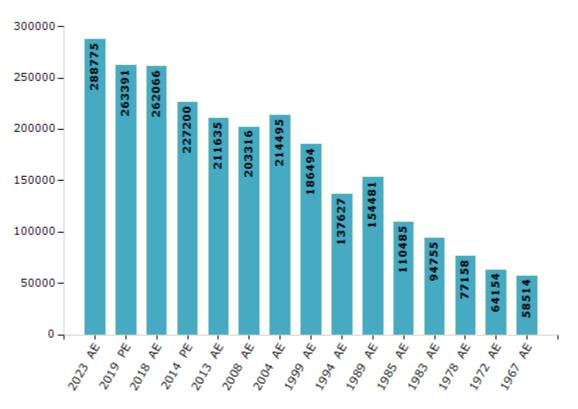


#### **Electoral Features**

#### **Electors by Male & Female**

Year	Male	Female	Others	Total	Year	Male	Female	Others	Total
2023 AE	140051	148675	49	288775	1999 AE	95254	91240	-	186494
2019 PE	129660	133689	42	263391	1994 AE	89220	48407	-	137627
2018 AE	130059	131970	37	262066	1989 AE	80092	74389	-	154481
2014 PE	113282	113880	38	227200	1985 AE	57465	53020	-	110485
2013 AE	105632	106003	0	211635	1983 AE	49030	45725	-	94755
2009 PE	-	-	-	-	1978 AE	40127	37031	-	77158
2008 AE	100737	102579	-	203316	1972 AE	33875	30279	-	64154
2004 PE	-	-	-	-	1967 AE	-	-	-	58514
2004 AE	108441	106054	-	214495	1962 AE	-	-	-	-
1999 PE	-	-	-	-	1957 AE	-	-	-	-

Number of Electors



#### Note : AE : Assembly Election, PE : Assembly Segment of Parliamentary Election



#### **Historical Summary Election Results**

#### **Summary Result of Assembly Election - 2018**

Candidate Name	Party	Votes	Votes %
Tanveer Sait	INC	62268	38.46
S.Satheesh (Sandesh Swamy)	BJP	44141	27.27
Abdul Majeed.	SDPI	33284	20.56
Abdul Azeez(Abdulla)	JD(S)	14709	9.09
B M Nataraju	SP	3471	2.14
Anil Kumar S	BJC	841	0.52
Venkatesha Murthy K S	SJPL	436	0.27
G.B.Shivanna	IND	386	0.24
Lokesh Kumar G	IND	315	0.19
Vaalmiki Ningaraju	IND	166	0.1
Mohammed Thaher Ali	NAC	155	0.1
M.Madhu	IND	153	0.09
Jayanth D Souza	IND	139	0.09
Mangalagowri	AIMEP	118	0.07
M Khalid	IND	97	0.06
	NOTA	1206	0.74





#### **Polling Station Level Election Results**

#### Number and Name of Polling Stations (PS) (2018)

Number of Polling Stations	Name of Polling Stations
1	K.S.R.T.C Guest House, Bannimantap
2	Govt. Urdu Primary School (Left Side) Haleem Nagar
3	Govt. Urdu Primary School (Right Side) Haleem Nagar Room No. 2
4	Govt. Kannada Lower Primary School, HUDCO Layout, Bannimantap
4A	Govt. Kannada Lower Primary School, HUDCO Layout, Bannimantap
5	Al-Kabeer School, Room No. 1 Shivarathreeshwara Nagar, Bannimantap, Mysore
5A	Al-Kabeer School, Room No. 1 Shivarathreeshwara Nagar, Bannimantap, Mysore
6	Al-Kabeer School, Room No. 2, Shivarathreeshwara Nagar, Bannimantap, Mysore
7	Al-Kabeer School, Room No. 3, Shivarathreeshwara Nagar, Bannimantap, Mysore
8	Al-Kabeer School, Room No. 3, Shivarathreeshwara Nagar, Bannimantap, Mysore
9	J. S. S. Ayurvedic Medical College, Professor Room, Bannimantap, Mysore
10	J. S. S. Ayurvedic Medical College P. G. Section Room, Bannimantap Rooom No. 2
11	J. S. S. Medical College (Right Side) Tutorial Class Room, 3 Bannimantap
12	J. S. S. Medical College Staff Room, Bannimanta, Mysore
13	Jilla Javaharalal Balabhavan, (Left Side), Bannimatap, Mysore
14	Jilla Javaharlal Balabhavan, (Right Side) Bannimantap, Mysore
15	St Joseph Higher Primary and High School, Opp. KSRTC Administrative Building, Nelson Mandela Road, Bannimantapa, Mysore
15A	St Joseph Higher Primary and High School, Opp. KSRTC Administrative Building, Nelson Mandela Road, Bannimantapa, Mysore
16	Govt. Urdu Boys Lower Primary School, Room No. 1, New Edga Corporation Building, B. T. Mill Road, Mysore
17	Govt. Urdu Girls Lower Primary School, Room No. 2, New Edga Corporation Building, B. T. Mill Road
18	MCC Samudaya Bhavana B. T. Mill Road (Govt. Urdu Boys Lower Primary School Building) New Edga

Number of Polling Stations	Name of Polling Stations
19	MCC Samudaya Bhavana, Room No. 2, (Govt. Urdu Lower Primary School Building) New Edga
20	Industrial Training Institute ITI Reading Room, Bademakhan B. N. Road Mysore
21	Industrial Training Institute ITI (Office Room) B. N. Road, Room No. 02 Mysore
22	Industrial Training Institute, ITI Back Side Room 03, Badamakan, B. N. Road, Mysore
23	St Philomina College, Auditorium Hall, North Side Banglore Mysore Road, Bannimantap, Mysore
24	St. Philomina College, Auditorium Hall, South Side Banglore-Mysore Road Bannimantap, Mysore
25	Govt. Model Higher Primary School, (Left Side), (Corporation Building Room No. 1) Rajendranagar, Mysore
26	Labour Welfare Centre, Left Side Room, Rajendranagar, Mysore
27	Institute of Education High School, Building Room No. 1, Rajendranagar, Belavatta Extension, Mysore
27A	Institute of Education High School, Building Room No. 1, Rajendranagar, Belavatta Extension, Mysore
28	Institute of Education High School, Room No. 2, Rajendranagar, Belavatta Extension, Mysore
28A	Institute of Education High School, Room No. 2, Rajendranagar, Belavatta Extension, Mysore
29	Institute of Education High School Building Room No. 3, Rajendranagar, Belavatta Extension, Mysore
30	Institute of Education High School Building Room No. 4, Rajendranagar, Belavatta Extension, Mysore
31	St Alfon'S Education Society, L I G-1, R. S. Naidu Nagar, Mysore
31A	St Alfon'S Education Society, L I G-1, R. S. Naidu Nagar, Mysore
32	Sharadamba Education Society, Higher Primary School, Room No. 1, Kesare 3rd Stage R. S. Naidunagar, Mysore
32A	Sharadamba Education Society, Higher Primary School, Room No. 1, Kesare 3rd Stage R. S. Naidunagar, Mysore
33	Sharadamba Education Society, Higher Primary School, Room No. 2, Kesare 3rd Stage R. S. Naidunagar, Mysore
33A	Sharadamba Education Society, Higher Primary School, Room No. 2, Kesare 3rd Stage R. S. Naidunagar, Mysore
34	Community Building (Corporation Building) Kurimandi Side Slaughter House, Back Side Building Room No. 1 Rajendranagar, Mysore

Contd....

#### **Polling Station Level Election Results**

### Polling Station-wise Votes Secured by Overall Top Five Parties in Narasimharaja Assembly in Assembly Election (AE) under Mysore Parliamentary Constituency in Karnataka (2018)

Number of Polling Station	Winner - Tanveer Sait (INC)	Runner-up - S.Satheesh (Sandesh Swamy) (BJP)	3rd - Abdul Majeed. (SDPI)	4th - Abdul Azeez (Abdulla) (JD(S))	5th - B M Nataraju (SP)	ΝΟΤΑ	Other	Total Votes Secured
31	192	194	97	33	16	1	8	541
31A	160	147	97	34	8	4	5	455
32	164	137	128	18	8	5	7	467
32A	139	241	39	53	12	3	1	488
33	101	246	36	37	13	3	5	441
33A	165	139	117	29	5	8	4	467
34	113	399	49	47	23	7	8	646
35	128	292	61	51	10	3	15	560
36	162	399	65	65	36	8	20	755
37	244	137	111	17	4	3	5	521
37A	195	196	103	15	6	2	4	521
38	265	295	118	40	19	5	15	757
39	89	556	14	53	17	7	17	753
40	173	218	53	30	18	3	12	507
41	145	167	60	36	35	4	13	460
41A	229	121	49	27	22	1	7	456
42	131	499	28	50	20	7	16	751
43	125	331	50	43	27	7	1	584
44	135	269	30	33	22	2	10	501
44A	96	226	24	32	17	1	8	404
45	133	255	12	32	42	8	4	486
46	183	208	44	30	17	5	6	493
47	51	179	6	63	7	1	6	313
48	125	467	13	85	105	4	24	823
49	67	325	29	224	38	10	31	724
50	278	55	190	30	2	1	9	565
51	174	130	56	35	10	4	2	411
51A	140	136	40	31	16	1	2	366
52	229	35	69	24	5	2	2	366
52A	221	43	94	29	5	1	1	394
53	218	203	44	74	15	4	5	563
54	52	392	7	49	40	3	8	551
55	41	526	5	43	41	5	21	682
56	190	74	110	58	2	1	5	440
57	258	260	57	44	11	5	13	648

Contd....

#### **Polling Station Level Election Results**

#### Winner, Runner-up and 3rd Party Position & Winning Margin According to Polling Stations in Narasimharaja Assembly in Assembly Election (AE) under Mysore Parliamentary **Constituency in Karnataka (2018)**

Polling Station Number	Winner Party	Winner Votes (%)	Runner- up Party	Runner- up Votes (%)	Winning Margin Votes (%)	Third Party	Third Party Votes (%)	Other Votes (%)
58	INC	328 (54.94)	SDPI	169 (28.31)	159 (26.63)	JD(S)	66 (11.06)	34 (5.7)
59	INC	365 (63.04)	SDPI	171 (29.53)	194 (33.51)	BJP	16 (2.76)	27 (4.66)
60	BJP	427 (77.36)	INC	47 (8.51)	380 (68.85)	JD(S)	41 (7.43)	37 (6.7)
61	INC	170 (37.61)	BJP	103 (22.79)	67 (14.82)	SDPI	80 (17.7)	99 (21.9)
61A	INC	197 (42.92)	BJP	103 (22.44)	94 (20.48)	SDPI	80 (17.43)	79 (17.21)
62	INC	261 (54.95)	SDPI	91 (19.16)	170 (35.79)	BJP	82 (17.26)	41 (8.63)
63	INC	425 (60.46)	BJP	140 (19.91)	285 (40.55)	SDPI	82 (11.66)	56 (7.97)
64	INC	484 (59.24)	SDPI	264 (32.31)	220 (26.93)	JD(S)	52 (6.36)	17 (2.08)
65	INC	275 (47.83)	SDPI	226 (39.3)	49 (8.53)	BJP	41 (7.13)	33 (5.74)
65A	INC	258 (45.99)	SDPI	176 (31.37)	82 (14.62)	BJP	63 (11.23)	64 (11.41)
66	BJP	290 (33.45)	SP	275 (31.72)	15 (1.73)	INC	138 (15.92)	164 (18.92)
67	INC	230 (42.67)	BJP	134 (24.86)	96 (17.81)	JD(S)	91 (16.88)	84 (15.58)
68	BJP	194 (33.62)	INC	148 (25.65)	46 (7.97)	JD(S)	127 (22.01)	108 (18.72)
69	BJP	233 (39.29)	INC	189 (31.87)	44 (7.42)	JD(S)	87 (14.67)	84 (14.17)
70	BJP	244 (36.8)	INC	206 (31.07)	38 (5.73)	JD(S)	133 (20.06)	80 (12.07)
71	BJP	144 (30.44)	SP	101 (21.35)	43 (9.09)	INC	84 (17.76)	144 (30.44)
71A	BJP	133 (31.22)	INC	91 (21.36)	42 (9.86)	SP	77 (18.08)	125 (29.34)
72	INC	193 (34.96)	BJP	155 (28.08)	38 (6.88)	SP	67 (12.14)	137 (24.82)
72A	INC	229 (37.54)	BJP	161 (26.39)	68 (11.15)	SDPI	89 (14.59)	131 (21.48)
73	BJP	155 (30.04)	INC	142 (27.52)	13 (2.52)	SDPI	105 (20.35)	114 (22.09)
73A	SDPI	257 (42.98)	INC	215 (35.95)	42 (7.03)	BJP	68 (11.37)	58 (9.7)
74	INC	308 (41.18)	SDPI	239 (31.95)	69 (9.23)	BJP	100 (13.37)	101 (13.5)
75	BJP	192 (41.11)	INC	119 (25.48)	73 (15.63)	SDPI	69 (14.78)	87 (18.63)
76	SDPI	256 (47.23)	INC	190 (35.06)	66 (12.17)	SP	33 (6.09)	63 (11.62)
76A	SDPI	268 (49.72)	INC	168 (31.17)	100 (18.55)	BJP	53 (9.83)	50 (9.28)
77	SDPI	269 (50.37)	INC	200 (37.45)	69 (12.92)	JD(S)	25 (4.68)	40 (7.49)
78	BJP	241 (56.31)	INC	97 (22.66)	144 (33.65)	JD(S)	31 (7.24)	59 (13.79)
78A	BJP	155 (39.74)	INC	129 (33.08)	26 (6.66)	SDPI	49 (12.56)	57 (14.62)
79	BJP	338 (65.13)	INC	90 (17.34)	248 (47.79)	SP	43 (8.29)	48 (9.25)
79A	BJP	404 (63.03)	INC	96 (14.98)	308 (48.05)	JD(S)	58 (9.05)	83 (12.95)
80	BJP	295 (46.6)	INC	181 (28.59)	114 (18.01)	JD(S)	76 (12.01)	81 (12.8)
81	INC	239 (43.14)	BJP	177 (31.95)	62 (11.19)	SDPI	73 (13.18)	65 (11.73)
82	BJP	268 (52.65)	INC	108 (21.22)	160 (31.43)	SP	48 (9.43)	85 (16.7)
83	INC	232 (46.12)	SDPI	174 (34.59)	58 (11.53)	BJP	45 (8.95)	52 (10.34)
83A	INC	260 (51.18)	SDPI	202 (39.76)	58 (11.42)	BJP	24 (4.72)	22 (4.33)

Contd....





#### DISCLAIMER

The Terms of Use and Disclaimer of Datanet India Private Limited (hereinafter referred to as "Datanet") for use of this analysis report of **Narasimharaja Assembly Constituency (Narasimharaja Vidhan Sabha)** :-

- 1. **Assembly Factbook**<sup>™</sup> is a Registered Trade Mark owned by Datanet.
- 2. All the maps are sketched and graphical representation only and have not been drawn to the scale and also not to represent the actual geographical area or boundary of the unit.
- 3. The data for the aforesaid analysis is based on authentic sources and has been culled from the various publications of Census, CSO and NSSO for district and block level data, various central and state government departments, Central & State Elections Commissions and the concerned Returning Officers' releases, Electoral Rolls, Election results and allied publications, internal assessment, surveys, estimates and analysis. Therefore, certain adjustment of data at micro level may have been done to arrive closer to the macro data.
- 4. Data have been provided on an "As Is" and "As AVAILABLE" basis
- 5. The colours shown in the maps or diagram and charts of a particular party, alliance or AC are indicative and do not represent them.
- 6. This publication which includes maps, sheets, graphs and data would be the property under copyright of Datanet only. The user may use these for its internal study, analysis and research purposes. It's public display, re-selling or any commercial uses by the user are not allowed.
- 7. Datanet has taken due care and caution in compilation and processing of data and allied information, but does not guarantee the accuracy, adequacy or completeness of any information/analysis and will be not responsible for any errors or omissions or for the results obtained from the use of such information/analysis.
- 8. All the contents for the publication have been culled from various authentic sources and Datanet reasonably believes such sources to be reliable, but does not make any representations, express or implied as to the accuracy or fitness of use of such information. The information or contents of the information/analysis do not constitute advice and should not be relied upon in making (or refraining from making) any decision. Any reliance placed upon the information provided by Datanet is the sole responsibility and strictly at the user's risk.
- 9. In no event will Datanet be liable for any damages (including, without limitation, damages for loss of business projects, or loss of profits) arising in contract, tort or otherwise from the use of or inability to use any of its contents, or from any action taken (or refrained from being taken) as a result of using the analysis or any of its contents. Datanet its directors, owners, editors, officials, employees, distributor and agents or any associate will not be liable for any errors in the information contained or any consequences arising from the use of the contents of the provided information/analysis.
- 10. If any provision of these terms and conditions is held invalid or illegal or unenforceable for any reason by any court of competent jurisdiction, such provision shall be severed and the remainder of provisions of the terms and conditions shall continue in full force and effect as if the Term of Use had been executed with the invalid, illegal or unenforceable provision eliminated.
- 11. If there are any discrepancies in the information provided, please bring it to attention of Datanet for suitable rectification measures.

## **Buy Online This Complete Book At**

## **Datanet India eBooks Store**

### www.indiastatpublications.com

or go directly at

http://www.indiastatpublications.com/ Assembly\_factbook/Karnataka/Mysore/ Narasimharaja

## indiastatelections

