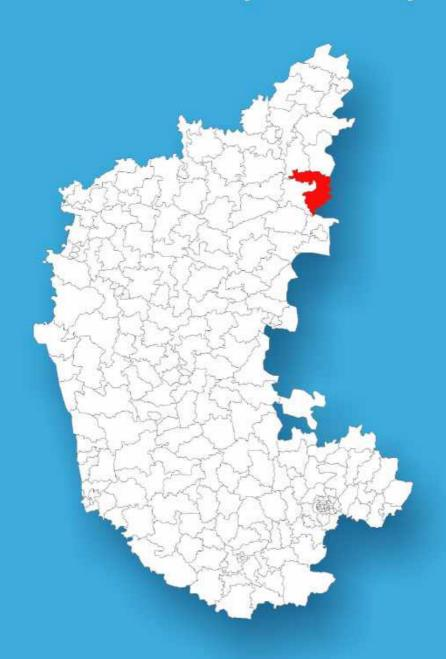


Karnataka

Assembly Factbook™

Gurmitkal Assembly Constituency



Key Electoral Data of Gurmitkal Assembly Constituency (Vidhan Sabha)



Karnataka Assembly Factbook[™]

Gurmitkal Assembly Constituency



Gurmitkal Vidhan Sabha

Editor & Director

Dr. R.K. Thukral

Research Editor

Dr. Shafeeq Rahman

Compiled, Researched and Published by

Datanet India Pvt. Ltd.

D-100, 1st Floor, Okhla Industrial Area, Phase-I, New Delhi- 110020.

Ph.: 91-11- 43580781-84

Email: support@indiastatpublications.com Website: http://www.indiastatelections.com

Online Book Store:

www.indiastatpublications.com

Report No.: AFB/KA-039-0125

ISBN: 978-93-5802-060-1

First Edition: January, 2018

Eighth Updated Edition: January, 2025

Price: Rs.11500/-

US\$ 310

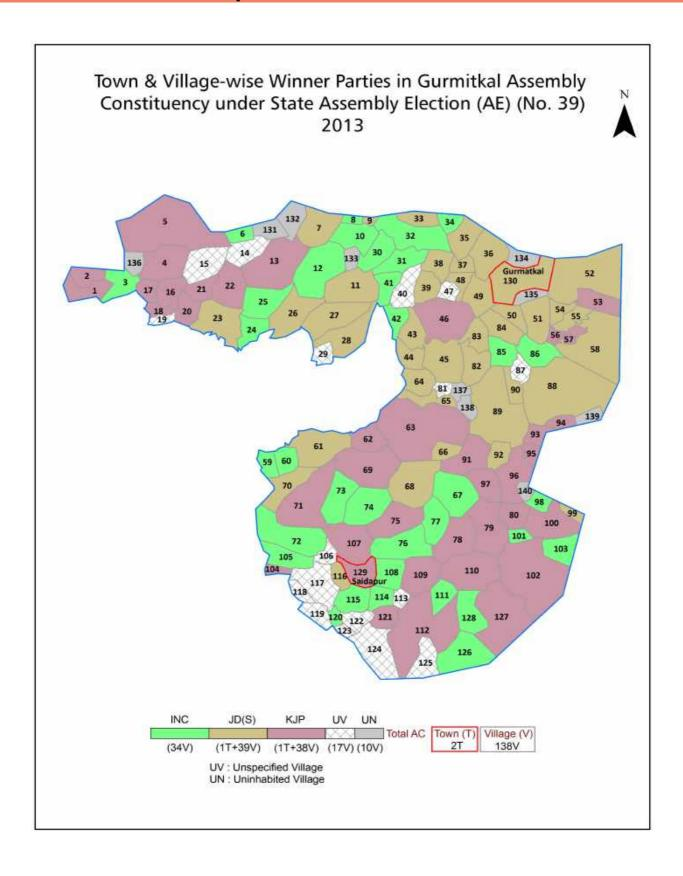
© Datanet India Pvt. Ltd.

All rights reserved. No part of this book may be reproduced, stored in a retrieval system or transmitted in any form or by any means, mechanical photocopying, photographing, scanning, recording or otherwise without the prior written permission of the publisher. Please refer to Disclaimer at page no. 233 for the use of this publication.

Printed in India

No.	Particulars	Page No.			
1	Introduction Assembly Constituency - (Vidhan Sabha) at a Glance Features of Assembly as per Delimitation Commission of India (2008)	1-2			
	Location and Political Maps				
2	Location Map Boundaries of Assembly Constituency - (Vidhan Sabha) in District Boundaries of Assembly Constituency under Parliamentary Constituency - (Lok Sabha) Town & Village-wise Winner Parties- 2024, 2023, 2019, 2018, 2014, 2013 and 2009	3-11			
	Administrative Setup (2011)				
3	District Sub-district Towns Villages Inhabited Villages Uninhabited Villages Village Panchayat Intermediate Panchayat	12-19			
	Demographics (2011)				
4	Population Households Rural/Urban Population Towns and Villages by Population Size Sex Ratio (Total & 0-6 Years) Religious Population Social Population Literacy Rate	20-21			
	Electoral Features				
5	Important Dates of Last Elections Held Electors by Gender Service Electors Voters Voters Turnout Polling Stations & Average Number of Electors per Polling Station Electors by Age Group Present Elected Representatives	22-27			
	Historical Summary Election Results				
6	Vote Share of Major Parties Winning Margin (Number & Percentage) Polarity of Parties Summary Result of Assembly Segment of Parliamentary Elections 2024, 2019, 2014, 2009, 2004 and 1999 Summary Result of Assembly Elections 2023, 2018, 2013, 2008, 2004, 1999, 1994, 1989, 1985, 1983, 1978, 1972, 1967 and 1962	28-50			
	Polling Station Level Election Results				
7	Name and Number of Polling Station 2024, 2023, 2019, 2018, 2014, 2013 and 2009 Polling Station-wise Electors, Voters & Voters Turnout 2024, 2023, 2019, 2018, 2014, 2013 and 2009 Polling Station wise Elections Results 2024, 2023, 2019, 2018, 2014, 2013 and 2009	51-213			
	Share of Assembly Constituency				
8	Share of Assembly Constituency - (Vidhan Sabha) in State, District and Parliamentary Constituency - (Lok Sabha)	214			
	Socio-Economic Amenities (2011)				
9	Access to Administrative Units Agricultural, Manufacturing and Industrial Commodities Demographic Indicators Education Health & Manpower Drinking Water Supply Sanitation Entertainment and Recreations Infrastructure Power Food Allocation Distribution and Marketing of Agriculture Commodities Infrastructure Transport and Road Infrastructure Communication Banking and Financial Services Land Use Irrigation Source	216-230			
10	Abbreviation & Sources	231-232			
11	Disclaimer	233			

Location & Political Map



Administrative Setup

List of Village Panchayat & Intermediate Panchayat (Block) Name - 2011

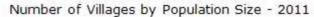
Village Name	Village Panchayat Name	Intermediate Panchayat Name
Achola	Arkera(B)	Yadgir
Alipur	Alipur	Yadgir
Anpur	Anpur	Yadgir
Anur	Belgunda	Yadgir
Anur(K)	Belgunda	Yadgir
Arkera(B)	Arkera(B)	Yadgir
Ashinal	Ramasamudra	Yadgir
Azalapur	Azalapur	Yadgir
Bachwar	Hattikuni	Yadgir
Badepalli	Azalapur	Yadgir
Badiyal	Badiyal	Yadgir
Balajinagar	Arkera(B)	Yadgir
Balched	Saidapur	Yadgir
Balichakkar	Balichakkar	Yadgir
Bandhalli	Bandhalli	Yadgir
Baswanthpur	Arkera(B)	Yadgir
Belgera	Munderga	Yadgir
Belgunda	Belgunda	Yadgir
Bettadhalli	Chinakhar	Yadgir
Bhimenhalli	Belgunda	Yadgir
Bomraldoddi	Kadechur	Yadgir
Borabanda	Kakalwar	Yadgir
Budur	Kakalwar	Yadgir
Chaler	Azalapur	Yadgir
Chamenhalli	Bandhalli	Yadgir
Chandapur	Kadechur	Yadgir
Chanderki	Chanderki	Yadgir
Chapetla	Chapetla	Yadgir
Chinakhar	Chinakhar	Yadgir

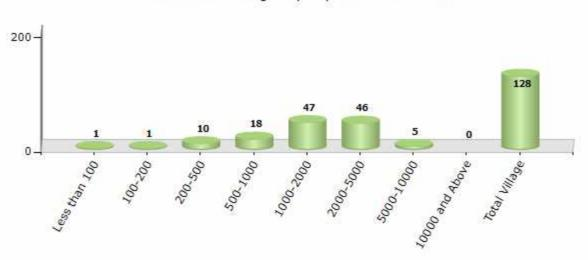


Demographic

Number of Villages by Population Size - 2011

Less than 100	100- 200	200- 500	500- 1000	1000- 2000	2000- 5000	5000- 10000	10000 and Above	Total Village
1	1	10	18	47	46	5	0	128

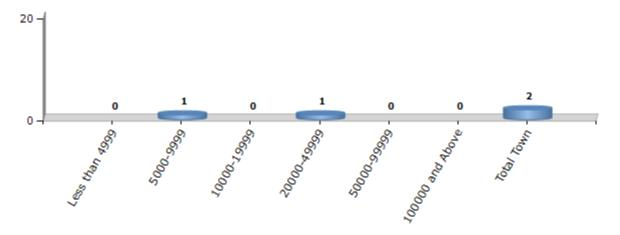




Number of Towns by Population Size - 2011

Less than 4999	5000-9999	10000- 19999	20000- 49999	50000- 99999	100000 and Above	Total Town
0	1	0	1	0	0	2

Number of Towns by Population Size - 2011



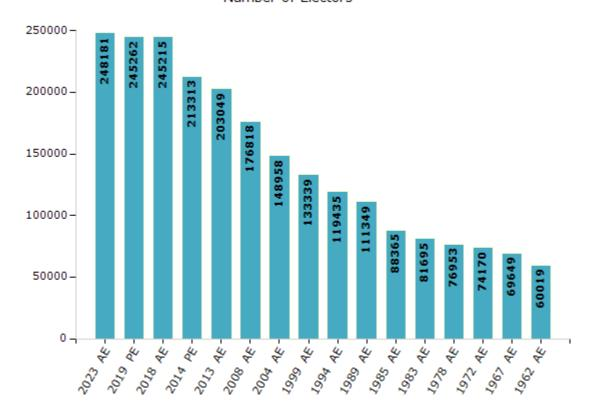
Electoral Features

Electors by Male & Female

Year	Male	Female	Others	Total
2023 AE	123861	124317	3	248181
2019 PE	122092	123142	28	245262
2018 AE	122321	122866	28	245215
2014 PE	106891	106410	12	213313
2013 AE	101432	101613	4	203049
2009 PE	-	-	-	-
2008 AE	87025	89793	-	176818
2004 PE	-	-	-	-
2004 AE	73446	75512	-	148958
1999 PE	-	-	-	-

Year	Male	Female	Others	Total
1999 AE	65352	67987	-	133339
1994 AE	58657	60778	-	119435
1989 AE	54683	56666	-	111349
1985 AE	42686	45679	-	88365
1983 AE	39839	41856	-	81695
1978 AE	36911	40042	-	76953
1972 AE	37287	36883	-	74170
1967 AE	-	-	-	69649
1962 AE	-	-	-	60019
1957 AF	_	_	_	_

Number of Electors



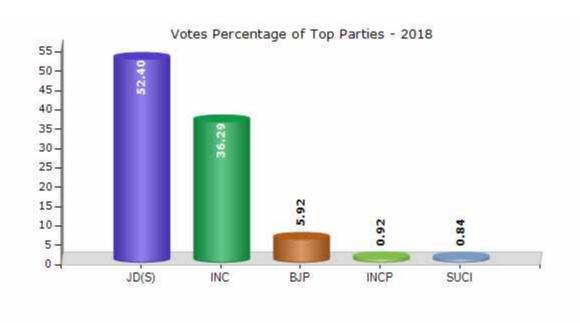
Note: AE: Assembly Election, PE: Assembly Segment of Parliamentary Election



Historical Summary Election Results

Summary Result of Assembly Election - 2018

Candidate Name	Party	Votes	Votes %
Nagangouda Kandkur	JD(S)	79627	52.4
Baburao Chinchansur	INC	55147	36.29
Sayibanna	ВЈР	8995	5.92
Chandrashekar T.Dasankeri	INCP	1392	0.92
K. Somashekar	SUCI	1272	0.84
Satyanarayana Yadav	SP	584	0.38
Ashok	NAC	569	0.37
Babankumar	BBKD	543	0.36
Venkatesh	DRAPP	427	0.28
Jafar Hussain	AIMEP	386	0.25
Bhaskar	ВРКР	333	0.22
Papanna	НЈР	281	0.18
	NOTA	2418	1.59



Polling Station Level Election Results

Number and Name of Polling Stations (PS) (2023)

Number of Polling Stations	Name of Polling Stations	Number of Polling Stations	Name of Polling Stations
1	Government Senior Primary School Building (Central) Yaragola	22	Gram Panchayat Office Building Gajrakota
2	Government Senior Primary School Building (Left Side) Yaragola	23	General Training Center Gram Panchayat Building Gajrakota
3	Government Senior Primary School New Building (Left Side) Gudi Katti Oni Yaragola	24	Government Model Primary School New Building (Left Side) Gajrakota
4	Government Senior Primary School New Building (Right Side) Gudi Katti Oni Yaragola	25	Government Model Primary School New Building (Right Side) Gujarat
5	Government Senior Primary School Building (Right Side) Yaragola	26	Government High School Building (Left Side) Gajrakota
6	Gram Panchayat Office Building Yaragola	27	Government High School Building (Right Side) Gujarat
7	Government High School Building (Front Side) Yaragola	28	Government Senior Primary School Building (Left Side) Shivpur
8	Pre Matric Boys Hostel Yaragola	29	Government Senior Primary School Building (Right Side) Shivpur
9	Government Senior Primary School Building Malkapanalli	30	Government Senior Primary School New Building (Left Side) Rampur (G)
10	Government Senior Primary School New Building Bachawara	31	Government Senior Primary School New Building (Right Side) Rampur (G)
11	Government Junior Primary School Building Bachawara New Tanda	32	Government Senior Primary School Building Devarahalli
12	Government Senior Primary School Building Samanapura Tanda	33	Government Senior Primary School Building (Right Side) Kotagera
13	Government Senior Primary School Building Saudagar Tanda	34	Government Senior Primary School Building (Left Side) Kotagera
14	Government Senior Primary School Building (Right Side) Motnalli	35	Government Senior Primary School Building (Central) Kotagera
15	Government Senior Primary School Building (Central Section) Motnalli	36	Government Senior Primary School Building (Left Side) Katagi Shahapur
16	Government Senior Primary School Building (Left Side) Motnalli	37	Government Senior Primary School Building (Right Side) Katagi Shahapur
17	Government Senior Primary School Building K Hosalli	38	Government C.R.C. The Building Is Steep
18	Government Senior Primary School Building (Left Side) Chintakunta	39	Gram Panchayat Building Hattikuni
19	Government Senior Primary School Building (Right Side) Chintakunta	40	Government Senior Primary School Building Hathikuni
20	Government Senior Primary School Building Mt Pally	41	Government Senior Primary School Building (Left Side) Government Pre-Graduation College Compound Hattikuni
21	Government Junior Primary School Old Building Siddapur(B)	42	Government Pre-Graduation College (Higher Division) (Right Side) Hattikuni



Polling Station Level Election Results

Polling Station-wise Votes Secured by Overall Top Five Parties in Gurmitkal Assembly in Assembly Election (AE) under Gulbarga Parliamentary Constituency in Karnataka (2023)

of Polling	Winner - Sharana Gowda (andakur (JD(S))	Runner-up - Baburao Chinchansoor (INC)	3rd - Anpur Lalita Moulali (BJP)	4th - K.B. Vasu (BSP)	5th - S. Nijalingappa Doddasambra (KRS)	NOTA	Other	Total Votes Secured
36	243	271	44	4	1	3	0	566
37	191	264	21	4	4	3	2	489
38	262	313	28	3	2	9	5	622
39	199	253	22	0	3	5	1	483
40	210	510	18	9	5	10	1	763
41	251	199	7	3	2	1	0	463
42	252	215	43	3	5	8	2	528
43	260	162	19	2	9	4	2	458
44	276	258	13	1	3	1	2	554
45	218	232	8	0	3	0	0	461
46	186	131	52	2	6	0	1	378
47	371	432	35	1	1	3	1	844
48	159	346	8	2	3	2	0	520
49	223	114	17	1	5	2	1	363
50	99	38	3	1	2	0	0	143
51	94	42	22	2	2	3	0	165
52	412	134	37	5	6	2	0	596
53	405	489	47	2	7	8	9	967
54	212	11	8	3	1	1	1	237
55	319	148	13	4	1	3	0	488
56	388	207	21	6	5	5	2	634
57	159	107	19	3	1	2	0	291
58	205	245	37	2	6	5	2	502
59	216	82	17	5	4	2	3	329
60	308	333	26	3	2	3	2	677
61	327	177	25	4	4	3	1	541
62	308	360	14	6	5	4	2	699
63	163	85	6	2	2	1	1	260
64	190	164	22	2	0	0	5	383
65	207	139	65	7	2	1	1	422
66	214	175	41	8	1	4	2	445
67	229	224	42	2	3	2	1	503
68	168	179	5	3	3	6	0	364
69	455	292	23	4	8	8	1	791
70	386	361	24	1	2	6	1	781



Polling Station Level Election Results

Winner, Runner-up and 3rd Party Position & Winning Margin According to Polling Stations in Gurmitkal Assembly in Assembly Election (AE) under Gulbarga Parliamentary Constituency in Karnataka (2023)

Polling Station Number	Winner Party	Winner Votes (%)	Runner- up Party	Runner- up Votes (%)	Winning Margin Votes (%)	Third Party	Third Party Votes (%)	Other Votes (%)
71	INC	551 (57.28)	JD(S)	348 (36.17)	203 (21.11)	ВЈР	44 (4.57)	19 (1.98)
72	INC	482 (60.4)	JD(S)	225 (28.2)	257 (32.2)	ВЈР	74 (9.27)	17 (2.13)
73	INC	215 (44.89)	JD(S)	197 (41.13)	18 (3.76)	ВЈР	60 (12.53)	7 (1.46)
74	INC	429 (43.12)	JD(S)	411 (41.31)	18 (1.81)	ВЈР	142 (14.27)	13 (1.31)
75	JD(S)	367 (50.34)	INC	317 (43.48)	50 (6.86)	ВЈР	33 (4.53)	12 (1.65)
76	JD(S)	380 (52.56)	INC	297 (41.08)	83 (11.48)	ВЈР	37 (5.12)	9 (1.24)
77	INC	421 (56.36)	JD(S)	264 (35.34)	157 (21.02)	ВЈР	45 (6.02)	17 (2.28)
78	INC	382 (45.48)	JD(S)	301 (35.83)	81 (9.65)	ВЈР	125 (14.88)	32 (3.81)
79	JD(S)	373 (52.46)	INC	278 (39.1)	95 (13.36)	ВЈР	54 (7.59)	6 (0.84)
80	JD(S)	253 (49.32)	INC	225 (43.86)	28 (5.46)	ВЈР	28 (5.46)	7 (1.36)
81	JD(S)	205 (40.2)	INC	176 (34.51)	29 (5.69)	ВЈР	120 (23.53)	9 (1.76)
82	JD(S)	183 (45.64)	INC	167 (41.65)	16 (3.99)	ВЈР	42 (10.47)	9 (2.24)
83	JD(S)	95 (47.03)	INC	51 (25.25)	44 (21.78)	ВЈР	51 (25.25)	5 (2.48)
84	INC	393 (50.58)	JD(S)	307 (39.51)	86 (11.07)	ВЈР	57 (7.34)	20 (2.57)
85	INC	390 (66.78)	JD(S)	156 (26.71)	234 (40.07)	ВЈР	25 (4.28)	13 (2.23)
86	JD(S)	352 (64.23)	INC	160 (29.2)	192 (35.03)	ВЈР	26 (4.74)	10 (1.82)
87	JD(S)	349 (54.62)	INC	242 (37.87)	107 (16.75)	ВЈР	23 (3.6)	25 (3.91)
88	INC	292 (51.68)	JD(S)	202 (35.75)	90 (15.93)	BSP	44 (7.79)	27 (4.78)
89	JD(S)	262 (66.16)	INC	93 (23.48)	169 (42.68)	ВЈР	17 (4.29)	24 (6.06)
90	JD(S)	269 (83.02)	INC	34 (10.49)	235 (72.53)	BSP	10 (3.09)	11 (3.4)
91	JD(S)	488 (63.21)	INC	186 (24.09)	302 (39.12)	ВЈР	76 (9.84)	22 (2.85)
92	JD(S)	300 (39.22)	INC	293 (38.3)	7 (0.92)	BSP	80 (10.46)	92 (12.03)
93	INC	390 (48.57)	JD(S)	349 (43.46)	41 (5.11)	ВЈР	40 (4.98)	24 (2.99)
94	JD(S)	311 (60.15)	INC	153 (29.59)	158 (30.56)	ВЈР	30 (5.8)	23 (4.45)
95	INC	391 (47.34)	JD(S)	286 (34.62)	105 (12.72)	ВЈР	113 (13.68)	36 (4.36)
96	INC	323 (45.24)	JD(S)	187 (26.19)	136 (19.05)	ВЈР	108 (15.13)	96 (13.45)
97	JD(S)	407 (44.1)	INC	359 (38.89)	48 (5.21)	ВЈР	109 (11.81)	48 (5.2)
98	JD(S)	404 (56.42)	INC	181 (25.28)	223 (31.14)	ВЈР	94 (13.13)	37 (5.17)
99	JD(S)	361 (57.95)	INC	145 (23.27)	216 (34.68)	ВЈР	88 (14.13)	29 (4.65)
100	JD(S)	227 (78.55)	INC	45 (15.57)	182 (62.98)	ВЈР	13 (4.5)	4 (1.38)
101	INC	390 (47.68)	JD(S)	313 (38.26)	77 (9.42)	ВЈР	77 (9.41)	38 (4.65)
102	JD(S)	216 (44.17)	INC	187 (38.24)	29 (5.93)	ВЈР	79 (16.16)	7 (1.43)
103	JD(S)	184 (64.34)	INC	88 (30.77)	96 (33.57)	ВЈР	7 (2.45)	7 (2.45)
104	JD(S)	308 (39.04)	INC	255 (32.32)	53 (6.72)	ВЈР	194 (24.59)	32 (4.06)
105	JD(S)	191 (41.79)	INC	170 (37.2)	21 (4.59)	ВЈР	82 (17.94)	14 (3.06)



Socio-Economic Amenities - Rural

Access to Education Facilities

	ation)					
Particulars	Available	Not Available		If Not Available (Distance of Nearest Facility)		
			A	В	С	
Govt. Primary School	119 (97)	9 (3)	9 (3)	0 (0)	0 (0)	
Private Primary School	7 (13)	121 (87)	0 (0)	0 (0)	0 (0)	
Govt. Middle School	97 (90)	31 (10)	14 (5)	16 (5)	0 (0)	
Private Middle School	2 (6)	126 (94)	0 (0)	1 (0)	0 (0)	
Govt. Secondary School	23 (34)	105 (66)	35 (23)	42 (25)	28 (18)	
Private Secondary School	2 (6)	126 (94)	0 (0)	0 (0)	0 (0)	
Govt. Senior Secondary School	3 (5)	125 (95)	4 (3)	32 (25)	55 (44)	
Private Senior Secondary School	1 (0)	127 (100)	6 (4)	13 (7)	14 (11)	
Govt. Arts and Science Degree College	0 (0)	128 (100)	12 (10)	28 (19)	73 (61)	
Private Arts and Science Degree College	0 (0)	128 (100)	5 (3)	0 (0)	10 (8)	
Govt. Engineering College	0 (0)	128 (100)	0 (0)	1 (1)	44 (27)	
Private Engineering College	0 (0)	128 (100)	0 (0)	2 (1)	81 (71)	
Govt. Medicine College	0 (0)	128 (100)	4 (3)	11 (6)	26 (16)	
Private Medicine College	0 (0)	128 (100)	12 (9)	9 (10)	66 (56)	
Govt. Management Institute	0 (0)	128 (100)	0 (0)	6 (7)	110 (83)	
Private Management Institute	0 (0)	128 (100)	0 (0)	0 (0)	0 (0)	
Govt. Polytechnic	0 (0)	128 (100)	0 (0)	10 (8)	38 (26)	
Private Polytechnic	0 (0)	128 (100)	2 (2)	11 (8)	67 (55)	
Govt. Vocational Training School/ITI	0 (0)	128 (100)	0 (0)	6 (6)	39 (26)	
Private Vocational Training School/ITI	0 (0)	128 (100)	2 (2)	17 (14)	64 (53)	
Govt. Non Formal Training Centre	0 (0)	128 (100)	1 (2)	8 (6)	62 (43)	
Private Non Formal Training Centre	0 (0)	128 (100)	1 (1)	13 (11)	43 (38)	
Govt. School For Disabled	0 (0)	128 (100)	0 (0)	1 (1)	74 (54)	
Private School For Disabled	0 (0)	128 (100)	0 (0)	0 (0)	53 (45)	
Government Others	3 (4)	125 (96)	5 (3)	6 (2)	65 (47)	
Private Others	0 (0)	128 (100)	0 (0)	1 (1)	48 (43)	

 $Note: Distance\ A: Less\ than\ 5\ km;\ B: Between\ 5-10\ km;\ C: 10+\ km.;\ Source: Data\ Analysis\ is\ based\ on\ 2011\ Census.$



DISCLAIMER

The Terms of Use and Disclaimer of Datanet India Private Limited (hereinafter referred to as "Datanet") for use of this analysis report of **Gurmitkal Assembly Constituency (Gurmitkal Vidhan Sabha)**:-

- 1. **Assembly Factbook™** is a Registered Trade Mark owned by Datanet.
- 2. All the maps are sketched and graphical representation only and have not been drawn to the scale and also not to represent the actual geographical area or boundary of the unit.
- 3. The data for the aforesaid analysis is based on authentic sources and has been culled from the various publications of Census, CSO and NSSO for district and block level data, various central and state government departments, Central & State Elections Commissions and the concerned Returning Officers' releases, Electoral Rolls, Election results and allied publications, internal assessment, surveys, estimates and analysis. Therefore, certain adjustment of data at micro level may have been done to arrive closer to the macro data.
- 4. Data have been provided on an "As Is" and "As AVAILABLE" basis
- 5. The colours shown in the maps or diagram and charts of a particular party, alliance or AC are indicative and do not represent them.
- 6. This publication which includes maps, sheets, graphs and data would be the property under copyright of Datanet only. The user may use these for its internal study, analysis and research purposes. It's public display, re-selling or any commercial uses by the user are not allowed.
- 7. Datanet has taken due care and caution in compilation and processing of data and allied information, but does not guarantee the accuracy, adequacy or completeness of any information/analysis and will be not responsible for any errors or omissions or for the results obtained from the use of such information/analysis.
- 8. All the contents for the publication have been culled from various authentic sources and Datanet reasonably believes such sources to be reliable, but does not make any representations, express or implied as to the accuracy or fitness of use of such information. The information or contents of the information/analysis do not constitute advice and should not be relied upon in making (or refraining from making) any decision. Any reliance placed upon the information provided by Datanet is the sole responsibility and strictly at the user's risk.
- 9. In no event will Datanet be liable for any damages (including, without limitation, damages for loss of business projects, or loss of profits) arising in contract, tort or otherwise from the use of or inability to use any of its contents, or from any action taken (or refrained from being taken) as a result of using the analysis or any of its contents. Datanet its directors, owners, editors, officials, employees, distributor and agents or any associate will not be liable for any errors in the information contained or any consequences arising from the use of the contents of the provided information/analysis.
- 10. If any provision of these terms and conditions is held invalid or illegal or unenforceable for any reason by any court of competent jurisdiction, such provision shall be severed and the remainder of provisions of the terms and conditions shall continue in full force and effect as if the Term of Use had been executed with the invalid, illegal or unenforceable provision eliminated.
- 11. If there are any discrepancies in the information provided, please bring it to attention of Datanet for suitable rectification measures.

Buy Online This Complete Book At

Datanet India eBooks Store

www.indiastatpublications.com

or go directly at

http://www.indiastatpublications.com/ Assembly_factbook/Karnataka/Gulbarga/ Gurmitkal indiastatelections

