

Karnataka

Assembly Factbook™

Kundgol Assembly Constituency



Key Electoral Data of Kundgol Assembly Constituency (Vidhan Sabha)



Karnataka Assembly Factbook[™]

Kundgol Assembly Constituency



Kundgol Vidhan Sabha

Editor & Director

Dr. R.K. Thukral

Research Editor

Dr. Shafeeq Rahman

Compiled, Researched and Published by

Datanet India Pvt. Ltd.

D-100, 1st Floor, Okhla Industrial Area, Phase-I, New Delhi- 110020.

Ph.: 91-11- 43580781-84

Email: support@indiastatpublications.com Website: http://www.indiastatelections.com

Online Book Store:

www.indiastatpublications.com

Report No.: AFB/KA-070-0125

ISBN: 978-93-5802-077-9

First Edition: January, 2018

Eighth Updated Edition: January, 2025

Price: Rs.11500/-

US\$ 310

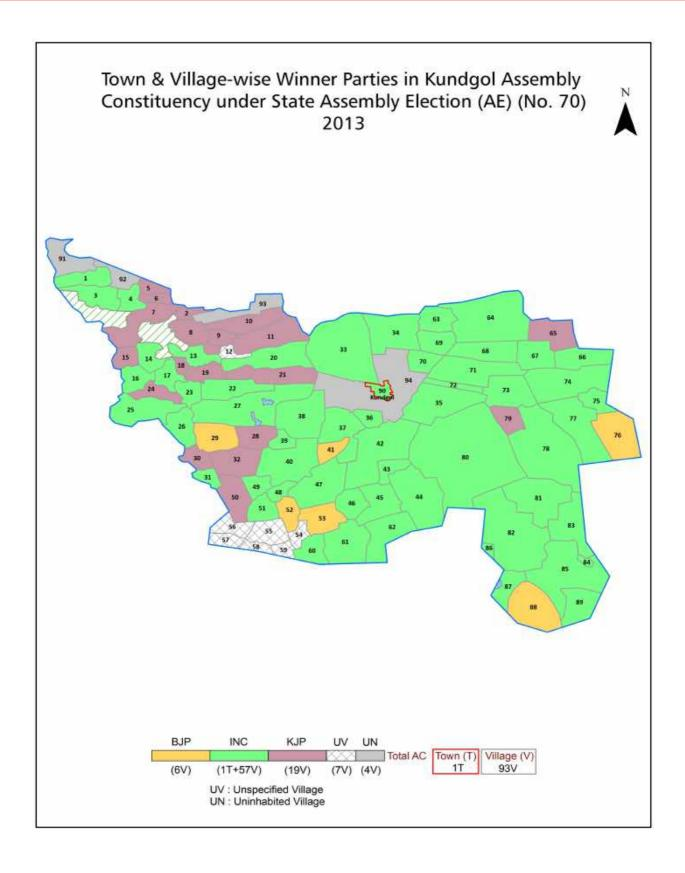
© Datanet India Pvt. Ltd.

All rights reserved. No part of this book may be reproduced, stored in a retrieval system or transmitted in any form or by any means, mechanical photocopying, photographing, scanning, recording or otherwise without the prior written permission of the publisher. Please refer to Disclaimer at page no. 202 for the use of this publication.

Printed in India

No.	Particulars	Page No.
1	Introduction Assembly Constituency - (Vidhan Sabha) at a Glance Features of Assembly as per Delimitation Commission of India (2008)	1-2
2	Location and Political Maps Location Map Boundaries of Assembly Constituency - (Vidhan Sabha) in District Boundaries of Assembly Constituency under Parliamentary Constituency - (Lok Sabha) Town & Village-wise Winner Parties- 2024, 2023, 2019, 2018, 2014, 2013 and 2009	3-11
3	Administrative Setup (2011) District Sub-district Towns Villages Inhabited Villages Uninhabited Villages Village Panchayat Intermediate Panchayat	12-18
4	Demographics (2011) Population Households Rural/Urban Population Towns and Villages by Population Size Sex Ratio (Total & 0-6 Years) Religious Population Social Population Literacy Rate	19-20
5	Electoral Features Important Dates of Last Elections Held Electors by Gender Service Electors Voters Voters Turnout Polling Stations & Average Number of Electors per Polling Station Electors by Age Group Present Elected Representatives	21-26
6	Historical Summary Election Results Vote Share of Major Parties Winning Margin (Number & Percentage) Polarity of Parties Summary Result of Assembly Segment of Parliamentary Elections 2024, 2019, 2014, 2009, 2004 and 1999 Summary Result of Assembly Elections 2023, 2018, 2013, 2008, 2004, 1999, 1994, 1989, 1985, 1983, 1978, 1972, 1967, 1962 and 1957	27-50
7	Polling Station Level Election Results Name and Number of Polling Station 2024, 2023, 2019, 2018, 2014, 2013 and 2009 Polling Station-wise Electors, Voters & Voters Turnout 2024, 2023, 2019, 2018, 2014, 2013 and 2009 Polling Station wise Elections Results 2024, 2023, 2019, 2018, 2014, 2013 and 2009	51-182
8	Share of Assembly Constituency Share of Assembly Constituency - (Vidhan Sabha) in State, District and Parliamentary Constituency - (Lok Sabha)	183
9	Socio-Economic Amenities (2011) Access to Administrative Units Agricultural, Manufacturing and Industrial Commodities Demographic Indicators Education Health & Manpower Drinking Water Supply Sanitation Entertainment and Recreations Infrastructure Power Food Allocation Distribution and Marketing of Agriculture Commodities Infrastructure Transport and Road Infrastructure Communication Banking and Financial Services Land Use Irrigation Source	185-199
10	Abbreviation & Sources	200-201
11	Disclaimer	202

Location & Political Map



Administrative Setup

List of Village Panchayat & Intermediate Panchayat (Block) Name - 2011

Village Name	Village Panchayat Name	Intermediate Panchayat Name
A.Timmasagar	Anchatgeri	Hubli
Adargunchi	Adargunchi	Hubli
Agadi	B.Aralikatti	Hubli
Anchatgeri	Anchatgeri	Hubli
B.Aralikatti	B.Aralikatti	Hubli
Bagawad	Hiregunjal	Kundgol
Bardwad	Rottigawad	Kundgol
Basapur	Hirenarti	Kundgol
Belegali	Belagali	Hubli
Belligatti	Ramanakoppa	Kundgol
Benakanahalli	Hirenarti	Kundgol
Betadur	Betadur	Kundgol
Bilebal	Shirur	Kundgol
Bommasamudra	Belagali	Hubli
Budarsingi	Katnur	Hubli
Bujruk Tarlaghatta	Bujjruk Tarlaghatta	Kundgol
Bullappanakoppa	Bujjruk Tarlaghatta	Kundgol
Chakalabbi	Hirenarti	Kundgol
Channapur	Anchatgeri	Hubli
Chavargudd	Anchatgeri	Hubli
Chebbi	Chabbi	Hubli
Chikkagunjal	Hiregunjal	Kundgol
Chikkaharakuni	Hireharakuni	Kundgol
Chikkanarti	Yaraguppi	Kundgol
Devanur	Shirur	Kundgol
Devargudihal	Rayanal	Hubli
Gangiwal	Rayanal	Hubli
Giriyal	Katnur	Hubli
Goudgeri	Goudageri	Kundgol

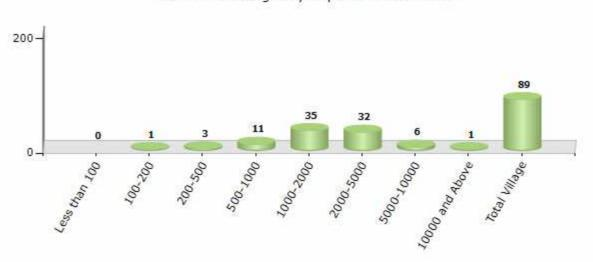


Demographic

Number of Villages by Population Size - 2011

Less than 100	100- 200	200- 500	500- 1000	1000- 2000	2000- 5000	5000- 10000	10000 and Above	Total Village
0	1	3	11	35	32	6	1	89

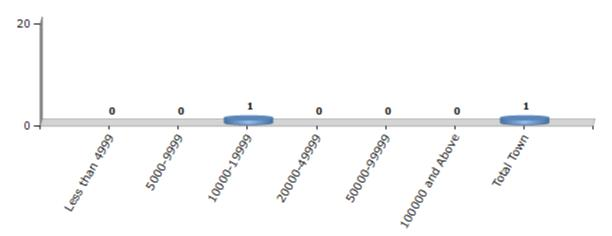
Number of Villages by Population Size - 2011



Number of Towns by Population Size - 2011

Less than	5000-9999	10000-	20000-	50000-	100000 and	Total
4999		19999	49999	99999	Above	Town
0	0	1	0	0	0	1

Number of Towns by Population Size - 2011



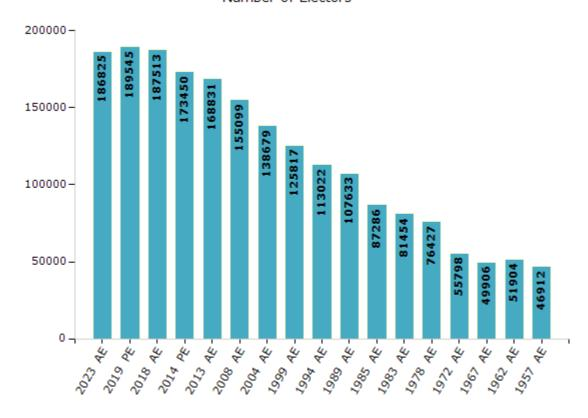
Electoral Features

Electors by Male & Female

Year	Male	Female	Others	Total
2023 AE	96083	90734	8	186825
2019 PE	97718	91823	4	189545
2018 AE	96923	90590	0	187513
2014 PE	90335	83111	4	173450
2013 AE	87914	80917	0	168831
2009 PE	-	-	-	-
2008 AE	80474	74625	-	155099
2004 PE	-	-	-	-
2004 AE	72257	66422	-	138679
1999 PE	-	-	-	-

Year	Male	Female	Others	Total
1999 AE	65709	60108	-	125817
1994 AE	59229	53793	-	113022
1989 AE	56234	51399	-	107633
1985 AE	44566	42720	-	87286
1983 AE	41092	40362	-	81454
1978 AE	38743	37684	-	76427
1972 AE	29149	26649	-	55798
1967 AE	-	-	-	49906
1962 AE	-	-	-	51904
1957 AE	-	-	-	46912

Number of Electors



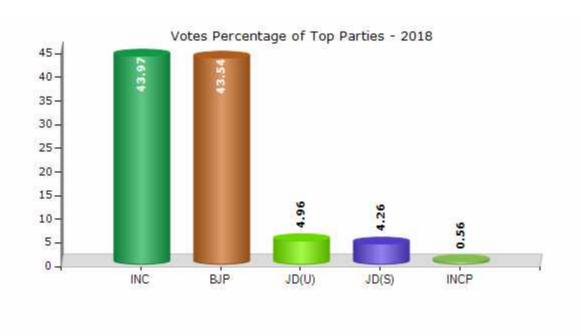
Note: AE: Assembly Election, PE: Assembly Segment of Parliamentary Election



Historical Summary Election Results

Summary Result of Assembly Election - 2018

Candidate Name	Party	Votes	Votes %
Channabasappa Sathyappa Shivalli	INC	64871	43.97
Chikkanagoudra Siddanagoud Ishwaragod	ВЈР	64237	43.54
Hajaratali A Shekh Jodamani	JD(U)	7318	4.96
Akki Mallikarjuna Sahadevappa	JD(S)	6280	4.26
Basavaraj Shivappa Somavarad	INCP	827	0.56
Shantappa Veerappa Aladakatti	IND	684	0.46
Veerappa Gurushantappa Maradagi	IND	604	0.41
Shaila Suresh Goni	AIMEP	476	0.32
Nagappa Yallappa Balagali	IND	308	0.21
Irayya Shivalingayya Hiremath	IND	302	0.2
Yallappa Hanamappa Dabagondi	IND	297	0.2
Ningappa Siddappa Badiger	IND	288	0.2
	NOTA	1032	0.7



Polling Station Level Election Results

Number and Name of Polling Stations (PS) (2023)

Number of Polling Stations	Name of Polling Stations	Number of Polling Stations	Name of Polling Stations
1	Government Higher Primary School Revadihal	22	Senior Primary School Yarinarayanapura
2	Government Senior Primary School Devaragudihal	23	Government Senior Primary Boys' School (East Wing) Yaraguppi
3	Govt Senior Primary School Parasapur	24	Government Senior Primary Boys' School (Central Division) Yaraguppi
4	Karnataka Public School Rayanala (Primary)	25	Government High School (East Wing) Yaraguppi
5	Karnataka Public School Rayanala (Primary)	26	Senior Primary School (East Wing) Rottigavad
6	Govt Senior Primary School Gangiwala	27	Senior Primary School (West Wing) Rottigavad
7	Government Senior Primary School Room No 2 Anchatageri	28	Junior Primary School Kodliwada
8	Government Senior Primary School Room No 4 Anchatageri	29	Senior Primary School Konkankurahatti
9	Government Senior Primary School Room No.3 Anchatageri	30	Govt Senior Primary School Chikkanarthi
10	Government Senior Primary School Room No.5 Anchatageri	31	Government Higher Primary School (West Wing) Hirenarthi
11	Government Senior Primary School Room No. 2 A. Thimmasagar	32	Government Senior Primary School New Building (East Side) No 2 Hirenarthi
12	Govt Junior Primary School Mavanur	33	Government Senior Primary School New Building (West Side) Rs No 1 Hirenarthi
13	Government Higher Primary School Budarashingi	34	Govt Junior Primary School Basapur
14	Government Senior Primary School Room No.1 Kotagondahunasi	35	Government Kannada Senior Primary School Pura (East Side) Kundagola.
15	Government Senior Primary School (New Building) East Side Kadapatti	36	Government Kannada Senior Primary School Pura (West Wing) Kundagola
16	Government Higher Primary School (West Wing) Kadapatti	37	Taluka Panchayat Office (New Building) Kundagola
17	Government Junior Primary School (New Building) Allapur	38	Government Urdu High School Room No.1 (New Building) Near Court, Kundagola
18	Government Senior Primary School Old Building North Side	39	Town Panchayat Office (Old Building) Kundagola
19	Government Senior Primary School New Building (East Side) Gudenakatti	40	Assistant Executive Engineer P.R.Im. Sub Division Kundagola
20	Senior Primary School Benakanahalli	41	Government Senior Primary School No.2 (South Side) 8 Room Building Near Hydera Ali Dargah, Room No. 1 Kundagola
21	Junior Primary School Mullolli	42	Government Senior Primary School No.2 (North Part) 8 Room Building Near Hydera Ali Darga, Room No.8 Kundagola



Polling Station Level Election Results

Polling Station-wise Votes Secured by Overall Top Five Parties in Kundgol Assembly in Assembly Election (AE) under Dharwad Parliamentary Constituency in Karnataka (2023)

Number of Polling Station	- M R	Runner-up - Kusumavathi Channabasappa Shivalli (INC)	3rd - Chikkanagoudra Siddanagouda Iswaragouda (IND)	Hazratali Shaikh	5th - Shivana Gouda Basana Gouda Kuratti (IND)	NOTA	Other	Total Votes Secured
36	323	335	133	7	7	3	13	821
37	244	135	163	7	6	7	9	571
38	207	152	190	10	1	5	6	571
39	210	272	93	4	10	6	8	603
40	310	166	179	5	2	9	7	678
41	289	127	194	1	4	3	16	634
42	261	262	176	7	9	6	9	730
43	403	211	115	5	0	3	9	746
44	167	157	132	6	1	5	7	475
45	146	209	157	8	6	6	3	535
46	642	152	142	5	5	7	12	965
47	753	104	121	3	10	4	14	1009
48	390	66	199	7	8	4	9	683
49	236	152	199	4	5	6	8	610
50	549	106	242	6	9	6	11	929
51	223	51	234	10	1	9	2	530
52	368	44	274	7	2	6	4	705
53	537	70	248	15	2	7	13	892
54	496	110	260	22	5	5	6	904
55	214	116	308	31	2	7	7	685
56	94	122	142	18	3	4	4	387
57	62	373	204	66	2	5	10	722
58	430	408	235	15	4	14	5	1111
59	461	78	169	6	3	1	4	722
60	419	497	112	34	4	9	12	1087
61	139	117	638	45	9	8	15	971
62	279	47	281	18	6	4	10	645
63	178	34	258	10	0	0	4	484
64	330	146	418	10	5	9	19	937
65	256	125	505	13	6	5	14	924
66	106	136	236	11	2	4	6	501
67	110	72	364	3	1	3	4	557
68	338	81	141	1	6	4	6	577
69	324	204	142	5	4	4	7	690
70	439	368	140	13	2	3	10	975



Polling Station Level Election Results

Winner, Runner-up and 3rd Party Position & Winning Margin According to Polling Stations in Kundgol Assembly in Assembly Election (AE) under Dharwad Parliamentary Constituency in Karnataka (2023)

Polling Station Number	Winner Party	Winner Votes (%)	Runner- up Party	Runner- up Votes (%)	Winning Margin Votes (%)	Third Party	Third Party Votes (%)	Other Votes (%)
71	ВЈР	592 (49.54)	INC	512 (42.85)	80 (6.69)	IND (CSI)	35 (2.93)	56 (4.69)
72	ВЈР	287 (36.65)	INC	229 (29.25)	58 (7.4)	IND (CSI)	228 (29.12)	39 (4.98)
73	ВЈР	500 (61.8)	INC	230 (28.43)	270 (33.37)	IND (CSI)	44 (5.44)	35 (4.33)
74	IND (CSI)	366 (38.41)	ВЈР	291 (30.54)	75 (7.87)	INC	261 (27.39)	35 (3.67)
75	IND (CSI)	179 (45.55)	INC	132 (33.59)	47 (11.96)	ВЈР	75 (19.08)	7 (1.78)
76	INC	364 (45.79)	ВЈР	232 (29.18)	132 (16.61)	IND (CSI)	162 (20.38)	37 (4.65)
77	INC	421 (47.25)	IND (CSI)	227 (25.48)	194 (21.77)	ВЈР	205 (23.01)	38 (4.26)
78	INC	226 (36.51)	IND (CSI)	208 (33.6)	18 (2.91)	ВЈР	162 (26.17)	23 (3.72)
79	INC	244 (37.95)	ВЈР	213 (33.13)	31 (4.82)	IND (CSI)	157 (24.42)	29 (4.51)
80	ВЈР	387 (46.07)	IND (CSI)	231 (27.5)	156 (18.57)	INC	190 (22.62)	32 (3.81)
81	ВЈР	329 (46.4)	IND (CSI)	244 (34.41)	85 (11.99)	INC	109 (15.37)	27 (3.81)
82	ВЈР	403 (55.59)	IND (CSI)	230 (31.72)	173 (23.87)	INC	64 (8.83)	28 (3.86)
83	INC	343 (53.18)	ВЈР	215 (33.33)	128 (19.85)	IND (CSI)	71 (11.01)	16 (2.48)
84	ВЈР	284 (49.31)	INC	231 (40.1)	53 (9.21)	IND (CSI)	47 (8.16)	14 (2.43)
85	ВЈР	395 (65.94)	INC	126 (21.04)	269 (44.9)	IND (CSI)	57 (9.52)	21 (3.51)
86	ВЈР	517 (79.17)	INC	71 (10.87)	446 (68.3)	IND (CSI)	57 (8.73)	8 (1.23)
87	ВЈР	393 (66.5)	INC	134 (22.67)	259 (43.83)	IND (CSI)	42 (7.11)	22 (3.72)
88	IND (CSI)	289 (37.19)	ВЈР	272 (35.01)	17 (2.18)	INC	186 (23.94)	30 (3.86)
89	ВЈР	396 (56.81)	INC	195 (27.98)	201 (28.83)	IND (CSI)	82 (11.76)	24 (3.44)
90	ВЈР	411 (57.08)	INC	215 (29.86)	196 (27.22)	JD(S)	43 (5.97)	51 (7.08)
91	INC	378 (44.47)	ВЈР	372 (43.76)	6 (0.71)	IND (CSI)	52 (6.12)	48 (5.65)
92	ВЈР	408 (54.77)	INC	256 (34.36)	152 (20.41)	IND (CSI)	48 (6.44)	33 (4.43)
93	ВЈР	359 (45.27)	IND (CSI)	241 (30.39)	118 (14.88)	INC	152 (19.17)	41 (5.17)
94	ВЈР	457 (41.55)	INC	348 (31.64)	109 (9.91)	IND (CSI)	204 (18.55)	91 (8.27)
95	ВЈР	445 (47.95)	INC	310 (33.41)	135 (14.54)	IND (CSI)	134 (14.44)	39 (4.2)
96	ВЈР	494 (53.35)	INC	243 (26.24)	251 (27.11)	IND (CSI)	156 (16.85)	33 (3.56)
97	ВЈР	329 (50.85)	INC	160 (24.73)	169 (26.12)	IND (CSI)	107 (16.54)	51 (7.88)
98	INC	268 (52.86)	ВЈР	90 (17.75)	178 (35.11)	JD(S)	83 (16.37)	66 (13.02)
99	INC	283 (43.47)	IND (CSI)	171 (26.27)	112 (17.2)	ВЈР	98 (15.05)	99 (15.21)
100	ВЈР	467 (72.63)	IND (CSI)	142 (22.08)	325 (50.55)	INC	19 (2.95)	15 (2.33)
101	ВЈР	289 (51.52)	IND (CSI)	153 (27.27)	136 (24.25)	INC	99 (17.65)	20 (3.57)
102	ВЈР	240 (46.88)	INC	136 (26.56)	104 (20.32)	IND (CSI)	78 (15.23)	58 (11.33)
103	INC	203 (42.12)	ВЈР	152 (31.54)	51 (10.58)	IND (CSI)	72 (14.94)	55 (11.41)
104	ВЈР	344 (67.45)	IND (CSI)	107 (20.98)	237 (46.47)	INC	34 (6.67)	25 (4.9)
105	ВЈР	223 (44.42)	INC	143 (28.49)	80 (15.93)	IND (CSI)	68 (13.55)	68 (13.55)



Socio-Economic Amenities - Rural

Access to Education Facilities

	e (% of Popul	ation)				
Particulars	Available	Not Available	If Not Available (Distance of Nearest Facility)			
			A	В	С	
Govt. Primary School	89 (100)	0 (0)	0 (0)	0 (0)	0 (0)	
Private Primary School	11 (24)	78 (76)	0 (0)	0 (0)	0 (0)	
Govt. Middle School	76 (96)	13 (4)	10 (3)	3 (1)	0 (0)	
Private Middle School	8 (22)	81 (78)	0 (0)	0 (0)	0 (0)	
Govt. Secondary School	30 (59)	59 (41)	27 (18)	20 (11)	3 (4)	
Private Secondary School	5 (15)	84 (85)	5 (4)	3 (3)	0 (0)	
Govt. Senior Secondary School	11 (29)	78 (71)	15 (11)	40 (38)	17 (19)	
Private Senior Secondary School	2 (7)	87 (93)	1 (0)	4 (2)	0 (0)	
Govt. Arts and Science Degree College	1 (5)	88 (95)	6 (4)	26 (36)	53 (50)	
Private Arts and Science Degree College	0 (0)	89 (100)	1 (3)	1 (1)	1 (1)	
Govt. Engineering College	0 (0)	89 (100)	1 (0)	13 (16)	66 (69)	
Private Engineering College	0 (0)	89 (100)	0 (0)	2 (2)	7 (13)	
Govt. Medicine College	0 (0)	89 (100)	25 (31)	13 (15)	51 (55)	
Private Medicine College	0 (0)	89 (100)	0 (0)	0 (0)	0 (0)	
Govt. Management Institute	0 (0)	89 (100)	0 (0)	0 (0)	0 (0)	
Private Management Institute	0 (0)	89 (100)	0 (0)	0 (0)	0 (0)	
Govt. Polytechnic	0 (0)	89 (100)	3 (3)	25 (35)	54 (56)	
Private Polytechnic	2 (2)	87 (98)	2 (1)	3 (4)	0 (0)	
Govt. Vocational Training School/ITI	0 (0)	89 (100)	2 (2)	28 (39)	55 (51)	
Private Vocational Training School/ITI	1 (5)	88 (95)	1 (2)	2 (2)	0 (0)	
Govt. Non Formal Training Centre	0 (0)	89 (100)	2 (2)	26 (31)	61 (67)	
Private Non Formal Training Centre	0 (0)	89 (100)	0 (0)	0 (0)	0 (0)	
Govt. School For Disabled	0 (0)	89 (100)	0 (0)	13 (16)	76 (84)	
Private School For Disabled	0 (0)	89 (100)	0 (0)	0 (0)	0 (0)	
Government Others	0 (0)	89 (100)	0 (0)	13 (16)	76 (84)	
Private Others	0 (0)	89 (100)	0 (0)	0 (0)	0 (0)	

 $Note: Distance\ A: Less\ than\ 5\ km;\ B: Between\ 5-10\ km;\ C: 10+\ km.;\ Source: Data\ Analysis\ is\ based\ on\ 2011\ Census.$



DISCLAIMER

The Terms of Use and Disclaimer of Datanet India Private Limited (hereinafter referred to as "Datanet") for use of this analysis report of **Kundgol Assembly Constituency (Kundgol Vidhan Sabha)**:-

- 1. **Assembly Factbook™** is a Registered Trade Mark owned by Datanet.
- 2. All the maps are sketched and graphical representation only and have not been drawn to the scale and also not to represent the actual geographical area or boundary of the unit.
- 3. The data for the aforesaid analysis is based on authentic sources and has been culled from the various publications of Census, CSO and NSSO for district and block level data, various central and state government departments, Central & State Elections Commissions and the concerned Returning Officers' releases, Electoral Rolls, Election results and allied publications, internal assessment, surveys, estimates and analysis. Therefore, certain adjustment of data at micro level may have been done to arrive closer to the macro data.
- 4. Data have been provided on an "As Is" and "As AVAILABLE" basis
- 5. The colours shown in the maps or diagram and charts of a particular party, alliance or AC are indicative and do not represent them.
- 6. This publication which includes maps, sheets, graphs and data would be the property under copyright of Datanet only. The user may use these for its internal study, analysis and research purposes. It's public display, re-selling or any commercial uses by the user are not allowed.
- 7. Datanet has taken due care and caution in compilation and processing of data and allied information, but does not guarantee the accuracy, adequacy or completeness of any information/analysis and will be not responsible for any errors or omissions or for the results obtained from the use of such information/analysis.
- 8. All the contents for the publication have been culled from various authentic sources and Datanet reasonably believes such sources to be reliable, but does not make any representations, express or implied as to the accuracy or fitness of use of such information. The information or contents of the information/analysis do not constitute advice and should not be relied upon in making (or refraining from making) any decision. Any reliance placed upon the information provided by Datanet is the sole responsibility and strictly at the user's risk.
- 9. In no event will Datanet be liable for any damages (including, without limitation, damages for loss of business projects, or loss of profits) arising in contract, tort or otherwise from the use of or inability to use any of its contents, or from any action taken (or refrained from being taken) as a result of using the analysis or any of its contents. Datanet its directors, owners, editors, officials, employees, distributor and agents or any associate will not be liable for any errors in the information contained or any consequences arising from the use of the contents of the provided information/analysis.
- 10. If any provision of these terms and conditions is held invalid or illegal or unenforceable for any reason by any court of competent jurisdiction, such provision shall be severed and the remainder of provisions of the terms and conditions shall continue in full force and effect as if the Term of Use had been executed with the invalid, illegal or unenforceable provision eliminated.
- 11. If there are any discrepancies in the information provided, please bring it to attention of Datanet for suitable rectification measures.

Buy Online This Complete Book At

Datanet India eBooks Store

www.indiastatpublications.com

or go directly at

http://www.indiastatpublications.com/
Assembly_factbook/Karnataka/Dharwad/ Kundgol

indiastatelections

