

Karnataka

Assembly Factbook™

Nippani Assembly Constituency



Key Electoral Data of Nippani Assembly Constituency (Vidhan Sabha)



Karnataka Assembly Factbook[™]

Nippani Assembly Constituency



Nippani Vidhan Sabha

Editor & Director

Dr. R.K. Thukral

Research Editor

Dr. Shafeeq Rahman

Compiled, Researched and Published by

Datanet India Pvt. Ltd.

D-100, 1st Floor, Okhla Industrial Area, Phase-I, New Delhi- 110020.

Ph.: 91-11- 43580781-84

Email: support@indiastatpublications.com Website: http://www.indiastatelections.com

Online Book Store:

www.indiastatpublications.com

Report No.: AFB/KA-001-0125

ISBN: 978-93-5802-043-4

First Edition: January, 2018

Eighth Updated Edition: January, 2025

Price: Rs.11500/-

US\$ 310

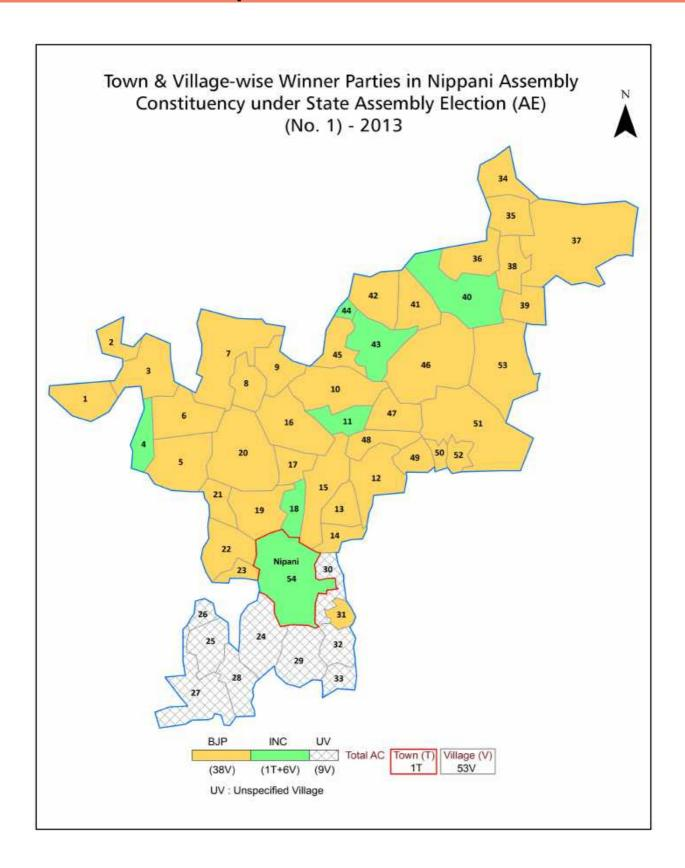
© Datanet India Pvt. Ltd.

All rights reserved. No part of this book may be reproduced, stored in a retrieval system or transmitted in any form or by any means, mechanical photocopying, photographing, scanning, recording or otherwise without the prior written permission of the publisher. Please refer to Disclaimer at page no. 192 for the use of this publication.

Printed in India

| No. | Particulars | Page No. | | | |
|-----|--|----------|--|--|--|
| 1 | Introduction Assembly Constituency - (Vidhan Sabha) at a Glance Features of Assembly as per Delimitation Commission of India (2008) | 1-2 | | | |
| 2 | Location and Political Maps Location Map Boundaries of Assembly Constituency - (Vidhan Sabha) in District Boundaries of Assembly Constituency under Parliamentary Constituency - (Lok Sabha) Town & Village-wise Winner Parties- 2024, 2023, 2019, 2018, 2014 and 2013 | 3-11 | | | |
| 3 | Administrative Setup (2011) District Sub-district Towns Villages Inhabited Villages Uninhabited Villages Village Panchayat Intermediate Panchayat | 12-14 | | | |
| 4 | Demographics (2011) Population Households Rural/Urban Population Towns and Villages by Population Size Sex Ratio (Total & 0-6 Years) Religious Population Social Population Literacy Rate | 15-16 | | | |
| 5 | Electoral Features Important Dates of Last Elections Held Electors by Gender Service Electors Voters Voters Turnout Polling Stations & Average Number of Electors per Polling Station Electors by Age Group Present Elected Representatives | 17-22 | | | |
| 6 | Historical Summary Election Results Vote Share of Major Parties Winning Margin (Number & Percentage) Polarity of Parties Summary Result of Assembly Segment of Parliamentary Elections 2024, 2019, 2014, 2009, 2004 and 1999 Summary Result of Assembly Elections 2023, 2018, 2013, 2008, 2004, 1999, 1994, 1989, 1985, 1983, 1978, 1972, 1967, 1962 and 1957 | 23-46 | | | |
| 7 | Polling Station Level Election Results Name and Number of Polling Station 2024, 2023, 2019, 2018, 2014 and 2013 Polling Station-wise Electors, Voters & Voters Turnout 2024, 2023, 2019, 2018, 2014 and 2013 Polling Station wise Elections Results 2024, 2023, 2019, 2018, 2014 and 2013 | 47-172 | | | |
| 8 | Share of Assembly Constituency Share of Assembly Constituency - (Vidhan Sabha) in State, District and Parliamentary Constituency - (Lok Sabha) | 173 | | | |
| 9 | Socio-Economic Amenities (2011) Access to Administrative Units Agricultural, Manufacturing and Industrial Commodities Demographic Indicators Education Health & Manpower Drinking Water Supply Sanitation Entertainment and Recreations Infrastructure Power Food Allocation Distribution and Marketing of Agriculture Commodities Infrastructure Transport and Road Infrastructure Communication Banking and Financial Services Land Use Irrigation Source | | | | |
| 10 | Abbreviation & Sources | 190-191 | | | |
| 11 | Disclaimer | 192 | | | |

Location & Political Map



Administrative Setup

List of Village Panchayat & Intermediate Panchayat (Block) Name - 2011

| Village Name | Village Panchayat Name | Intermediate Panchayat Name |
|------------------|------------------------|--------------------------------|
| Akkol | Akkol | Chikodi |
| Amalzari | Pattankudi | Chikodi |
| Appachiwadi | Appachiwadi | Chikodi |
| Barwad | Barwad | Chikodi |
| Bedkihal | Bedkihal | Chikodi |
| Benadi | Benadi | Chikodi |
| Bhatnaganur | Kurli | Chikodi |
| Bhimapurwadi | Galatga | Chikodi |
| Bhivashi | Soundalga | Chikodi |
| Bhoj | Bhoj | Chikodi |
| Bolewadi | Benadi | Chikodi |
| Boragaon | Boragaon | Chikodi |
| Boragaonwadi | Boragaon | Chikodi |
| Budihal | Yamagarni | Chikodi |
| Budulmukh | Shirguppi | Chikodi |
| Dilalapurwadi | Galatga | Chikodi |
| Donewadi | Karadaga | Chikodi |
| Gajabarwadi | Kunnur | Chikodi |
| Galatga | Galatga | Chikodi |
| Gavan | Yarnal | Chikodi |
| Gayakanawadi | Kodni | Chikodi |
| Gondikuppi | Shendur | Chikodi |
| Hadnal | Appachiwadi | Chikodi |
| Hanabarawadi | Koganoli | Chikodi |
| Hanchinal (K.S.) | Adi | Chikodi |
| Hunnaragi | Hunnaragi | Chikodi |
| Jatrat | Jatrat | Chikodi |
| Karadaga | Karadaga | Chikodi |
| Kasanal | Manakapur | Chikodi |

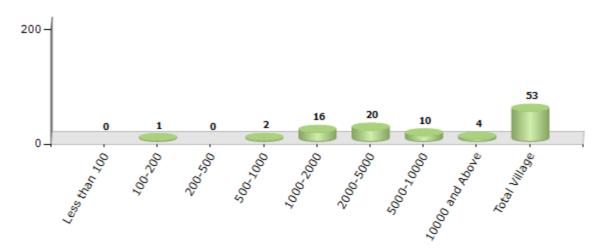


Demographic

Number of Villages by Population Size - 2011

| Less than 100 | 100- 200 | 200- 500 | 500- 1000 | 1000- 2000 | 2000- 5000 | 5000- 10000 | 10000 and Above | Total Village |
|---------------------|-------------|-------------|--------------|---------------|---------------|----------------|-----------------------|------------------|
| 0 | 1 | 0 | 2 | 16 | 20 | 10 | 4 | 53 |

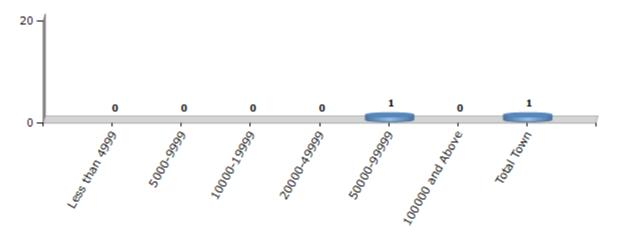
Number of Villages by Population Size - 2011



Number of Towns by Population Size - 2011

| Less than 4999 | 5000-9999 | 10000- 19999 | 20000- 49999 | 50000- 99999 | 100000 and Above | Total Town |
|-------------------|-----------|-----------------|-----------------|-----------------|---------------------|---------------|
| 0 | 0 | 0 | 0 | 1 | 0 | 1 |

Number of Towns by Population Size - 2011



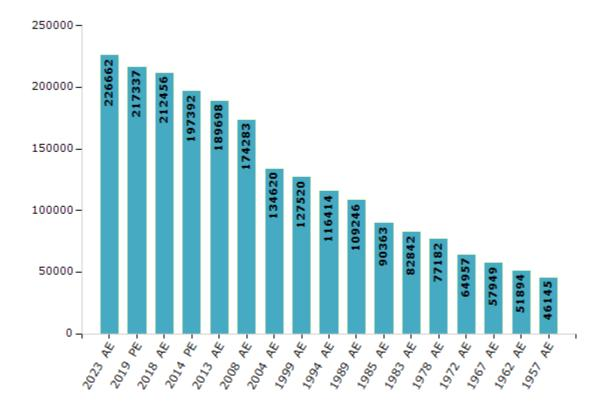
Electoral Features

Electors by Male & Female

| Year | Male | Female | Others | Total |
|---------|--------|--------|--------|--------|
| 2023 AE | 114809 | 111844 | 9 | 226662 |
| 2019 PE | 110851 | 106479 | 7 | 217337 |
| 2018 AE | 108492 | 103954 | 10 | 212456 |
| 2014 PE | 101374 | 96013 | 5 | 197392 |
| 2013 AE | 97821 | 91875 | 2 | 189698 |
| 2009 PE | - | - | - | - |
| 2008 AE | 89188 | 85095 | - | 174283 |
| 2004 PE | - | - | - | - |
| 2004 AE | 67897 | 66723 | - | 134620 |
| 1999 PE | - | - | - | - |

| Year | Male | Female | Others | Total |
|---------|-------|--------|--------|--------|
| 1999 AE | 64529 | 62991 | - | 127520 |
| 1994 AE | 59025 | 57389 | - | 116414 |
| 1989 AE | 55459 | 53787 | - | 109246 |
| 1985 AE | 45046 | 45317 | - | 90363 |
| 1983 AE | 41914 | 40928 | - | 82842 |
| 1978 AE | 38646 | 38536 | - | 77182 |
| 1972 AE | 32860 | 32097 | - | 64957 |
| 1967 AE | - | - | - | 57949 |
| 1962 AE | - | - | - | 51894 |
| 1957 AE | - | - | - | 46145 |

Number of Electors



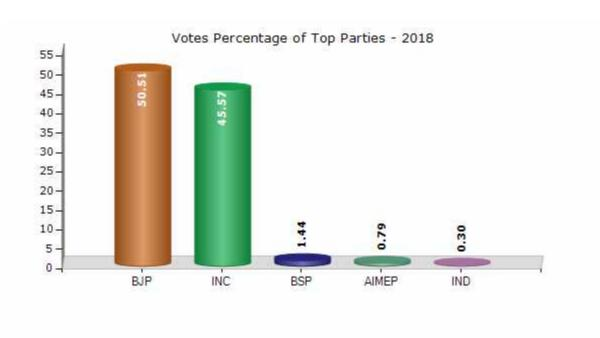
Note: AE: Assembly Election, PE: Assembly Segment of Parliamentary Election



Historical Summary Election Results

Summary Result of Assembly Election - 2018

| Candidate Name | Party | Votes | Votes % |
|----------------------------------|-------|-------|---------|
| Jolle Shashikala Annasaheb | ВЈР | 87006 | 50.51 |
| Kakaso Pandurang Patil | INC | 78500 | 45.57 |
| Kamat Ramesh Ishwar | BSP | 2476 | 1.44 |
| Rohini Shrimant Dixit | AIMEP | 1353 | 0.79 |
| Sharad Ramagowda Patil | IND | 525 | 0.3 |
| Jayaram Parasharam Mirajakarkaka | IND | 270 | 0.16 |
| Sambhaji Bapuso Thoravat | IND | 266 | 0.15 |
| Vijaylakshmi Appasaheb Kurane | BRPP | 165 | 0.1 |
| Sachin Kallappa Madhale | BMUP | 133 | 0.08 |
| Anil Shivaji Kamate | IND | 110 | 0.06 |
| | NOTA | 1447 | 0.84 |



Polling Station Level Election Results

Number and Name of Polling Stations (PS) (2023)

| Number of Polling Stations | Name of Polling Stations | Number of Polling Stations | Name of Polling Stations |
|----------------------------------|---|----------------------------|--|
| 1 | S.H.P. Marathi Boys' School, Sulagaon | 22 | S.H.P. Marathi Boys' School Room No. 6 Mangur |
| 2 | S.H.P. Marathi Girls' School Kone No.2 Koganoli | 23 | S.H.P. Marathi Boys' School Room No. 5 Mangur |
| 3 | S.H.P. Marathi Girls' School Room No.4 Koganoli | 24 | Chavadi Building Mangoor |
| 4 | S.H.Primary Marathi Boys' School, North Part, Koganolli | 25 | Gram Panchayat Building Mangur |
| 5 | Govt H. P. Marathi Girls School Room No. 12, Koganolli | 26 | S.H.P. Marathi Girls' School, Mangur |
| 6 | Govt H. P. Marathi Girls School Room No. 14, Koganoli | 27 | S.H.P. Marathi Girls' School East Part Mangur |
| 7 | S.H.P. Marathi Boys' School Room No.18 Koganoli | 28 | S.H.P. Marathi Boys' School (West Side) Barwad |
| 8 | Govt Senior Primary Marathi Boys Room No.21 Koganolli | 29 | Government Senior Primary Marathi Boys School, North Part, Paschi Chamba, Barwada |
| 9 | S.H.P.Marathi Boys' School Room No.27 Koganoli | 30 | Govt Senior Primary Marathi Boys School, North East Hall. Barwad |
| 10 | S.H.P.Kannada Children'S School Room No.30 Koganoli | 31 | Govt Senior Primary Marathi Boys School, South Side Room No 5 Karadaga |
| 11 | S.H.P. Marathi Boys' School New Building Manbarawadi | 32 | S. Hi. Prof. Marathi Children'S School, South Side Room No. 7 Karadaga |
| 12 | Govt Marathi Boys' School.West Side, Hanchinala K.S. | 33 | Gram Panchayat Building, Karadaga |
| 13 | Government Junior Primary Kannada Boys' School, Uttara Bhaga Hanchinala K.S. | 34 | Gram Panchayat Library Building Karadaga |
| 14 | S.H.P. Marathi Boys' School, South Side Hanchinal K.S. | 35 | S.H.P. Marathi School North Part East Direction Karadaga |
| 15 | S.H.P.Marathi Boys' School Room No.2 South Side Kunnoor | 36 | S.H.P. Marathi School North Side West Direction Karadaga |
| 16 | S.H.P.Marathi Girls' School East Part Room No.2 Kunnur | 37 | S.H.P. Kannada Boys' School, West Side, Karadaga |
| 17 | S.H.P.Marathi Girls' School East Part Room No.3, Kunnura | 38 | S.H.P. Kannada Boys' School East Part Karadaga |
| 18 | S.H.P. Marathi Boys School Uttarbhag Room No.4 Kunnur | 39 | Govt. Higher Primary New Marathi Boys School North Part West Part Donewadi |
| 19 | S.H.P. Marathi Boys School Uttarbhag Room No.5 Kunnur | 40 | Govt. Higher Primary New Marathi Boys School North Part East Donewadi |
| 20 | Government Senior Kannada Boys' School, Shivapoorwadi | 41 | S.H.P.M.G.Khild School, South Side, West Side, Dhonewadi |
| 21 | S.H.P. Marathi Boys' School (Room No. 1), Gajabarawadi | 42 | S.H.P.M.G.Khild School, South Side, East Direction, Dhonewadi |



Polling Station Level Election Results

Polling Station-wise Votes Secured by Overall Top Five Parties in Nippani Assembly in Assembly Election (AE) under Chikkodi Parliamentary Constituency in Karnataka (2023)

| Number of Polling Station | Winner - Jolle Shashikala Annasaheb (BJP) | Runner-up - Uttam Raosaheb Patil (NCP) | 3rd - Kakasaheb P. Patil (INC) | 4th - Shakuntala Ashok Teli (KRPP) | 5th - Rajaram Urf Raju Powar (JD(S)) | NOTA | Other | Total Votes Secured |
|------------------------------------|---|--|---|---|--|------|-------|---------------------------|
| 36 | 204 | 283 | 240 | 3 | 3 | 7 | 5 | 745 |
| 37 | 319 | 241 | 363 | 0 | 0 | 5 | 4 | 932 |
| 38 | 345 | 197 | 367 | 2 | 2 | 7 | 8 | 928 |
| 39 | 336 | 283 | 64 | 3 | 5 | 3 | 3 | 697 |
| 40 | 262 | 361 | 27 | 4 | 4 | 2 | 5 | 665 |
| 41 | 312 | 271 | 60 | 1 | 1 | 3 | 3 | 651 |
| 42 | 388 | 228 | 99 | 3 | 9 | 3 | 7 | 737 |
| 43 | 369 | 314 | 200 | 4 | 2 | 3 | 8 | 900 |
| 44 | 350 | 314 | 120 | 2 | 13 | 4 | 8 | 811 |
| 45 | 467 | 232 | 91 | 3 | 4 | 5 | 9 | 811 |
| 46 | 335 | 224 | 145 | 1 | 2 | 3 | 5 | 715 |
| 47 | 301 | 330 | 156 | 4 | 11 | 5 | 10 | 817 |
| 48 | 313 | 298 | 226 | 1 | 1 | 11 | 9 | 859 |
| 49 | 259 | 231 | 150 | 4 | 2 | 3 | 5 | 654 |
| 50 | 494 | 289 | 102 | 1 | 1 | 1 | 6 | 894 |
| 51 | 262 | 660 | 175 | 7 | 1 | 5 | 8 | 1118 |
| 52 | 233 | 490 | 81 | 8 | 0 | 3 | 7 | 822 |
| 53 | 193 | 439 | 132 | 11 | 2 | 2 | 9 | 788 |
| 54 | 203 | 557 | 119 | 3 | 5 | 4 | 8 | 899 |
| 55 | 211 | 533 | 112 | 5 | 0 | 9 | 15 | 885 |
| 56 | 224 | 522 | 175 | 8 | 3 | 3 | 11 | 946 |
| 57 | 164 | 544 | 97 | 9 | 1 | 3 | 6 | 824 |
| 58 | 136 | 462 | 109 | 6 | 3 | 6 | 9 | 731 |
| 59 | 154 | 519 | 191 | 8 | 2 | 5 | 11 | 890 |
| 60 | 116 | 345 | 131 | 5 | 3 | 5 | 15 | 620 |
| 61 | 248 | 456 | 166 | 6 | 1 | 3 | 9 | 889 |
| 62 | 120 | 391 | 233 | 6 | 6 | 4 | 14 | 774 |
| 63 | 165 | 357 | 113 | 2 | 0 | 5 | 5 | 647 |
| 64 | 204 | 348 | 53 | 5 | 1 | 2 | 7 | 620 |
| 65 | 597 | 382 | 86 | 6 | 1 | 5 | 6 | 1083 |
| 66 | 447 | 389 | 162 | 5 | 1 | 4 | 6 | 1014 |
| 67 | 199 | 318 | 88 | 1 | 1 | 3 | 3 | 613 |
| 68 | 211 | 285 | 112 | 3 | 3 | 4 | 8 | 626 |
| 69 | 265 | 185 | 307 | 2 | 1 | 1 | 11 | 772 |
| 70 | 277 | 285 | 228 | 2 | 0 | 3 | 7 | 802 |



Polling Station Level Election Results

Winner, Runner-up and 3rd Party Position & Winning Margin According to Polling Stations in Nippani Assembly in Assembly Election (AE) under Chikkodi Parliamentary Constituency in Karnataka (2023)

| Polling Station Number | Winner Party | Winner Votes (%) | Runner- up Party | Runner- up Votes (%) | Winning Margin Votes (%) | Third Party | Third Party Votes (%) | Other Votes (%) |
|------------------------------|-----------------|---------------------|---------------------|----------------------------|-----------------------------------|----------------|--------------------------------|-----------------------|
| 71 | NCP | 378 (45.38) | ВЈР | 374 (44.9) | 4 (0.48) | INC | 76 (9.12) | 5 (0.6) |
| 72 | NCP | 259 (38.83) | ВЈР | 254 (38.08) | 5 (0.75) | INC | 142 (21.29) | 12 (1.8) |
| 73 | NCP | 287 (39.1) | ВЈР | 218 (29.7) | 69 (9.4) | INC | 217 (29.56) | 12 (1.63) |
| 74 | INC | 424 (55.57) | ВЈР | 201 (26.34) | 223 (29.23) | NCP | 120 (15.73) | 18 (2.36) |
| 75 | INC | 318 (52.48) | NCP | 182 (30.03) | 136 (22.45) | ВЈР | 92 (15.18) | 14 (2.31) |
| 76 | INC | 337 (47.07) | NCP | 291 (40.64) | 46 (6.43) | ВЈР | 79 (11.03) | 9 (1.26) |
| 77 | INC | 501 (52.52) | NCP | 292 (30.61) | 209 (21.91) | ВЈР | 137 (14.36) | 24 (2.52) |
| 78 | ВЈР | 385 (46.55) | NCP | 381 (46.07) | 4 (0.48) | INC | 52 (6.29) | 9 (1.09) |
| 79 | NCP | 387 (44.79) | ВЈР | 364 (42.13) | 23 (2.66) | INC | 108 (12.5) | 5 (0.58) |
| 80 | NCP | 337 (46.94) | ВЈР | 300 (41.78) | 37 (5.16) | INC | 72 (10.03) | 9 (1.25) |
| 81 | NCP | 240 (37.68) | INC | 232 (36.42) | 8 (1.26) | ВЈР | 151 (23.7) | 14 (2.2) |
| 82 | INC | 344 (47.32) | ВЈР | 197 (27.1) | 147 (20.22) | NCP | 176 (24.21) | 10 (1.38) |
| 83 | INC | 228 (36.08) | ВЈР | 207 (32.75) | 21 (3.33) | NCP | 189 (29.91) | 8 (1.27) |
| 84 | ВЈР | 287 (38.89) | INC | 235 (31.84) | 52 (7.05) | NCP | 206 (27.91) | 10 (1.36) |
| 85 | ВЈР | 327 (39.11) | INC | 308 (36.84) | 19 (2.27) | NCP | 178 (21.29) | 23 (2.75) |
| 86 | ВЈР | 315 (49.07) | NCP | 227 (35.36) | 88 (13.71) | INC | 91 (14.17) | 9 (1.4) |
| 87 | ВЈР | 329 (43.4) | NCP | 266 (35.09) | 63 (8.31) | INC | 158 (20.84) | 5 (0.66) |
| 88 | ВЈР | 298 (51.47) | NCP | 157 (27.12) | 141 (24.35) | INC | 104 (17.96) | 20 (3.45) |
| 89 | ВЈР | 292 (56.48) | NCP | 157 (30.37) | 135 (26.11) | INC | 49 (9.48) | 19 (3.68) |
| 90 | ВЈР | 363 (62.8) | NCP | 154 (26.64) | 209 (36.16) | INC | 49 (8.48) | 12 (2.08) |
| 91 | ВЈР | 266 (54.29) | NCP | 167 (34.08) | 99 (20.21) | INC | 47 (9.59) | 10 (2.04) |
| 92 | ВЈР | 412 (44.16) | NCP | 283 (30.33) | 129 (13.83) | INC | 226 (24.22) | 12 (1.29) |
| 93 | NCP | 359 (52.33) | ВЈР | 224 (32.65) | 135 (19.68) | INC | 87 (12.68) | 16 (2.33) |
| 94 | NCP | 360 (43.74) | ВЈР | 325 (39.49) | 35 (4.25) | INC | 108 (13.12) | 30 (3.65) |
| 95 | ВЈР | 573 (58.23) | NCP | 266 (27.03) | 307 (31.2) | INC | 126 (12.8) | 19 (1.93) |
| 96 | ВЈР | 517 (50.59) | INC | 281 (27.5) | 236 (23.09) | NCP | 201 (19.67) | 23 (2.25) |
| 97 | INC | 222 (39.93) | ВЈР | 180 (32.37) | 42 (7.56) | NCP | 133 (23.92) | 21 (3.78) |
| 98 | INC | 324 (43.72) | ВЈР | 234 (31.58) | 90 (12.14) | NCP | 161 (21.73) | 22 (2.97) |
| 99 | ВЈР | 273 (43.47) | NCP | 193 (30.73) | 80 (12.74) | INC | 145 (23.09) | 17 (2.71) |
| 100 | ВЈР | 275 (41.6) | INC | 239 (36.16) | 36 (5.44) | NCP | 138 (20.88) | 9 (1.36) |
| 101 | ВЈР | 257 (52.99) | NCP | 132 (27.22) | 125 (25.77) | INC | 88 (18.14) | 8 (1.65) |
| 102 | ВЈР | 203 (39.26) | NCP | 161 (31.14) | 42 (8.12) | INC | 146 (28.24) | 7 (1.35) |
| 103 | ВЈР | 283 (50.99) | NCP | 131 (23.6) | 152 (27.39) | INC | 130 (23.42) | 11 (1.98) |
| 104 | ВЈР | 213 (42.6) | NCP | 154 (30.8) | 59 (11.8) | INC | 123 (24.6) | 10 (2) |
| 105 | ВЈР | 347 (44.6) | INC | 241 (30.98) | 106 (13.62) | NCP | 144 (18.51) | 46 (5.91) |



Socio-Economic Amenities - Rural

Access to Education Facilities

| | e (% of Popul | ation) | | | | |
|---|---------------|---------------|--|---------|----------|--|
| Particulars | Available | Not Available | If Not Available (Distance of Nearest Facility) | | | |
| | | | A | В | С | |
| Govt. Primary School | 53 (100) | 0 (0) | 0 (0) | 0 (0) | 0 (0) | |
| Private Primary School | 8 (25) | 45 (75) | 0 (0) | 0 (0) | 0 (0) | |
| Govt. Middle School | 38 (80) | 15 (20) | 6 (5) | 8 (12) | 0 (0) | |
| Private Middle School | 7 (23) | 46 (77) | 0 (0) | 0 (0) | 0 (0) | |
| Govt. Secondary School | 13 (42) | 40 (58) | 16 (16) | 7 (7) | 1 (1) | |
| Private Secondary School | 8 (30) | 45 (70) | 6 (6) | 3 (3) | 1 (4) | |
| Govt. Senior Secondary School | 5 (23) | 48 (77) | 14 (20) | 13 (18) | 13 (24) | |
| Private Senior Secondary School | 2 (7) | 51 (93) | 3 (4) | 4 (8) | 0 (0) | |
| Govt. Arts and Science Degree College | 0 (0) | 53 (100) | 6 (7) | 16 (28) | 20 (34) | |
| Private Arts and Science Degree College | 0 (0) | 53 (100) | 1 (1) | 5 (15) | 5 (15) | |
| Govt. Engineering College | 0 (0) | 53 (100) | 0 (0) | 0 (0) | 0 (0) | |
| Private Engineering College | 0 (0) | 53 (100) | 6 (6) | 15 (19) | 32 (75) | |
| Govt. Medicine College | 0 (0) | 53 (100) | 6 (14) | 7 (8) | 24 (42) | |
| Private Medicine College | 1 (5) | 52 (95) | 4 (10) | 9 (16) | 2 (5) | |
| Govt. Management Institute | 0 (0) | 53 (100) | 0 (0) | 0 (0) | 0 (0) | |
| Private Management Institute | 0 (0) | 53 (100) | 0 (0) | 0 (0) | 53 (100) | |
| Govt. Polytechnic | 1 (1) | 52 (99) | 4 (4) | 14 (27) | 21 (34) | |
| Private Polytechnic | 0 (0) | 53 (100) | 2 (3) | 5 (11) | 6 (21) | |
| Govt. Vocational Training School/ITI | 0 (0) | 53 (100) | 6 (5) | 17 (28) | 20 (34) | |
| Private Vocational Training School/ITI | 1 (8) | 52 (92) | 1 (2) | 6 (15) | 2 (8) | |
| Govt. Non Formal Training Centre | 1 (4) | 52 (96) | 8 (10) | 15 (34) | 21 (31) | |
| Private Non Formal Training Centre | 0 (0) | 53 (100) | 2 (3) | 2 (6) | 4 (12) | |
| Govt. School For Disabled | 0 (0) | 53 (100) | 0 (0) | 1 (1) | 41 (68) | |
| Private School For Disabled | 1 (5) | 52 (95) | 1 (2) | 1 (3) | 8 (20) | |
| Government Others | 0 (0) | 53 (100) | 0 (0) | 1 (1) | 10 (13) | |
| Private Others | 1 (5) | 52 (95) | 1 (2) | 2 (7) | 2 (8) | |

 $Note: Distance\ A: Less\ than\ 5\ km;\ B: Between\ 5-10\ km;\ C: 10+\ km.;\ Source: Data\ Analysis\ is\ based\ on\ 2011\ Census.$



DISCLAIMER

The Terms of Use and Disclaimer of Datanet India Private Limited (hereinafter referred to as "Datanet") for use of this analysis report of **Nippani Assembly Constituency (Nippani Vidhan Sabha)**:-

- 1. **Assembly Factbook™** is a Registered Trade Mark owned by Datanet.
- 2. All the maps are sketched and graphical representation only and have not been drawn to the scale and also not to represent the actual geographical area or boundary of the unit.
- 3. The data for the aforesaid analysis is based on authentic sources and has been culled from the various publications of Census, CSO and NSSO for district and block level data, various central and state government departments, Central & State Elections Commissions and the concerned Returning Officers' releases, Electoral Rolls, Election results and allied publications, internal assessment, surveys, estimates and analysis. Therefore, certain adjustment of data at micro level may have been done to arrive closer to the macro data.
- 4. Data have been provided on an "As Is" and "As AVAILABLE" basis
- 5. The colours shown in the maps or diagram and charts of a particular party, alliance or AC are indicative and do not represent them.
- 6. This publication which includes maps, sheets, graphs and data would be the property under copyright of Datanet only. The user may use these for its internal study, analysis and research purposes. It's public display, re-selling or any commercial uses by the user are not allowed.
- 7. Datanet has taken due care and caution in compilation and processing of data and allied information, but does not guarantee the accuracy, adequacy or completeness of any information/analysis and will be not responsible for any errors or omissions or for the results obtained from the use of such information/analysis.
- 8. All the contents for the publication have been culled from various authentic sources and Datanet reasonably believes such sources to be reliable, but does not make any representations, express or implied as to the accuracy or fitness of use of such information. The information or contents of the information/analysis do not constitute advice and should not be relied upon in making (or refraining from making) any decision. Any reliance placed upon the information provided by Datanet is the sole responsibility and strictly at the user's risk.
- 9. In no event will Datanet be liable for any damages (including, without limitation, damages for loss of business projects, or loss of profits) arising in contract, tort or otherwise from the use of or inability to use any of its contents, or from any action taken (or refrained from being taken) as a result of using the analysis or any of its contents. Datanet its directors, owners, editors, officials, employees, distributor and agents or any associate will not be liable for any errors in the information contained or any consequences arising from the use of the contents of the provided information/analysis.
- 10. If any provision of these terms and conditions is held invalid or illegal or unenforceable for any reason by any court of competent jurisdiction, such provision shall be severed and the remainder of provisions of the terms and conditions shall continue in full force and effect as if the Term of Use had been executed with the invalid, illegal or unenforceable provision eliminated.
- 11. If there are any discrepancies in the information provided, please bring it to attention of Datanet for suitable rectification measures.

Buy Online This Complete Book At

Datanet India eBooks Store

www.indiastatpublications.com

or go directly at

http://www.indiastatpublications.com/ Assembly factbook/Karnataka/Chikkodi/ Nippani indiastatelections

