

# Karnataka Assembly Factbook<sup>™</sup>

**Bidar South Assembly Constituency** 



Key Electoral Data of Bidar South Assembly Constituency (Vidhan Sabha)

(i) indiastat publications

# Karnataka Assembly Factbook<sup>™</sup> Bidar South Assembly Constituency



## **Bidar South Vidhan Sabha**

#### **Editor & Director**

Dr. R.K. Thukral

#### **Research Editor**

Dr. Shafeeq Rahman

### Compiled, Researched and Published by

Datanet India Pvt. Ltd. D-100, 1st Floor, Okhla Industrial Area, Phase-I, New Delhi- 110020. Ph.: 91-11- 43580781-84 Email : support@indiastatpublications.com Website : http://www.indiastatelections.com

#### **Online Book Store :**

www.indiastatpublications.com

**Report No. :** AFB/KA-049-0125

**ISBN :** 978-93-5763-999-6

First Edition : January, 2018

#### Eighth Updated Edition : January, 2025

Price : Rs.11500/-

US\$ 310

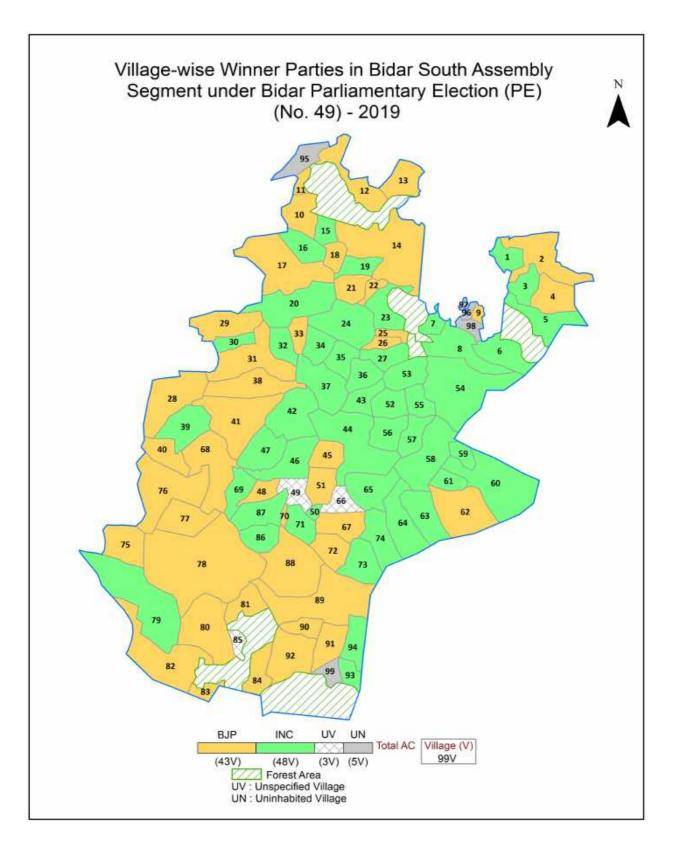
#### © Datanet India Pvt. Ltd.

All rights reserved. No part of this book may be reproduced, stored in a retrieval system or transmitted in any form or by any means, mechanical photocopying, photographing, scanning, recording or otherwise without the prior written permission of the publisher. Please refer to Disclaimer at page no. 129 for the use of this publication.

Printed in India

No.	Particulars	Page No.
1	Introduction Assembly Constituency - (Vidhan Sabha) at a Glance   Features of Assembly	1-2
	as per Delimitation Commission of India (2008)	
	Location and Political Maps	
2	Location Map   Boundaries of Assembly Constituency - (Vidhan Sabha) in District   Boundaries of Assembly Constituency under Parliamentary Constituency - (Lok Sabha)   Village-wise Winner Parties- 2024, 2023, 2019 and 2014	3-11
	Administrative Setup (2011)	
3	District   Sub-district   Towns   Villages   Inhabited Villages   Uninhabited Villages   Village Panchayat   Intermediate Panchayat	12-18
	Demographics (2011)	
4	Population   Households   Rural/Urban Population   Villages by Population Size   Sex Ratio (Total & 0-6 Years)   Religious Population   Social Population   Literacy Rate	19-20
	Electoral Features	
5	Important Dates of Last Elections Held   Electors by Gender   Service Electors   Voters   Voters Turnout   Polling Stations & Average Number of Electors per Polling Station   Electors by Age Group   Present Elected Representatives	21-26
	Historical Summary Election Results	
6	Vote Share of Major Parties   Winning Margin (Number & Percentage)   Polarity of Parties   Summary Result of Assembly Segment of Parliamentary Elections 2024, 2019, 2014 and 2009   Summary Result of Assembly Elections 2023, 2018, 2013 and 2008	27-37
	Polling Station Level Election Results	
7	Name and Number of Polling Station 2024, 2023, 2019 and 2014   Polling Station-wise Electors, Voters & Voters Turnout 2024, 2023, 2019 and 2014   Polling Station-wise Elections Results 2024, 2023, 2019 and 2014	38-109
_	Share of Assembly Constituency	
8	Share of Assembly Constituency - (Vidhan Sabha) in State, District and Parliamentary Constituency - (Lok Sabha)	110
	Socio-Economic Amenities (2011)	
9	Access to Administrative Units   Agricultural, Manufacturing and Industrial Commodities   Demographic Indicators   Education   Health & Manpower   Drinking Water Supply   Sanitation   Entertainment and Recreations Infrastructure   Power   Food Allocation Distribution and Marketing of Agriculture Commodities Infrastructure   Transport and Road Infrastructure   Communication   Banking and Financial Services   Land Use   Irrigation Source	112-126
10	Abbreviation & Sources	127-128
11	Disclaimer	129

### **Location & Political Map**





#### **Administrative Setup**

#### List of Village Panchayat & Intermediate Panchayat (Block) Name - 2011

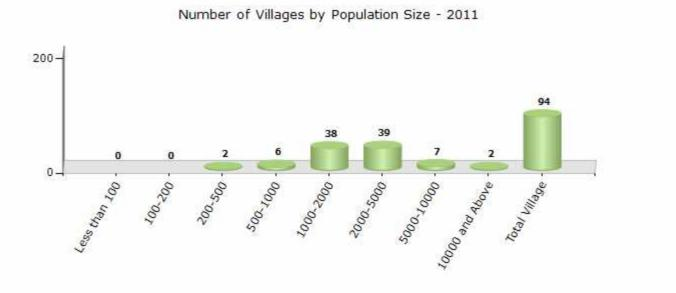
Village Name	Village Panchayat Name	Intermediate Panchayat Name
Devgir	Changler	Homnabad
Dharmapur	Barur	Bidar
Gandhi Nagar	Sindhol	Bidar
Ghodepalli	Nagur	Bidar
Goonalli	Chitta	Bidar
Gornalli(B)	Amlapur	Bidar
Gouspur	Barur	Bidar
Hochaknalli	Ranjolkheni	Bidar
Hokrana(B)	Barur	Bidar
Hokrana(K)	Barur	Bidar
Honaddi	Chatnalli	Bidar
Honnakheri	Kapplapur (A)	Bidar
Indira Nagar	Bagdal	Bidar
Kadwad	Kadwad	Bidar
Kamthana	Kamthana	Bidar
Kangankot	Mandaknalli	Bidar
Kapplapur (A)	Kapplapur (A)	Bidar
Karaknalli	Udamnalli	Homnabad
Karpakpalli	Udamnalli	Homnabad
Kasimpur (Chitgoppa)	Sirsi (A)	Bidar
Kasimpur (Pan)	Kadwad	Bidar
Khadernagar	Andura	Bidar
Kolhar (B)	Kapplapur (A)	Bidar
Kolhar (K)	Kolhar (K)	Bidar
Madaknalli	Mandaknalli	Bidar
Madargi	Muthangi	Homnabad
Magdal	Markunda	Bidar
Malik Mirzapur	Kadwad	Bidar
Alipur	Changler	Homnabad



### Demographic

#### Number of Villages by Population Size - 2011

Less than 100	100- 200	200- 500	500- 1000	1000- 2000	2000- 5000	5000- 10000	10000 and Above	Total Village
0	0	2	6	38	39	7	2	94

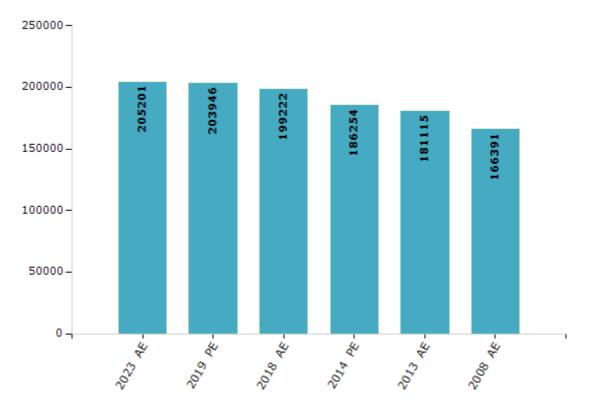




#### **Electoral Features**

#### **Electors by Male & Female**

Year	Male	Female	Others	Total	Year	Male	Female	Others	Total
2023 AE	105990	99208	3	205201	1999 AE	-	-	-	-
2019 PE	105258	98684	4	203946	1994 AE	-	-	-	-
2018 AE	103138	96084	0	199222	1989 AE	-	-	-	-
2014 PE	97166	89081	7	186254	1985 AE	-	-	-	-
2013 AE	94375	86732	8	181115	1983 AE	-	-	-	-
2009 PE	-	-	-	-	1978 AE	-	-	-	-
2008 AE	85669	80722	-	166391	1972 AE	-	-	-	-
2004 PE	-	-	-	-	1967 AE	-	-	-	-
2004 AE	-	-	-	-	1962 AE	-	-	-	-
1999 PE	-	-	-	-	1957 AE	-	-	-	-



Number of Electors

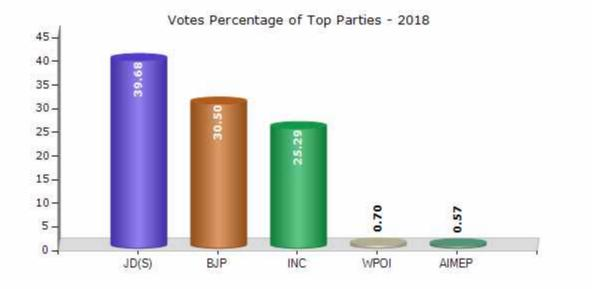
 $\textbf{Note:} \mathsf{AE}: \mathsf{Assembly \ Election, \ PE}: \mathsf{Assembly \ Segment \ of \ Parliamentary \ Election}$ 



#### **Historical Summary Election Results**

#### **Summary Result of Assembly Election - 2018**

Candidate Name	Party	Votes	Votes %
Bandeppa	JD(S)	55107	39.68
Dr Shailendra Beldale	BJP	42365	30.5
Ashok Kheny	INC	35131	25.29
Nazeer Ahmed	WPOI	968	0.7
Mohammed Azmath	AIMEP	792	0.57
Syed Rahamathulla Hussaini	IND	779	0.56
A Saleem	ВРЈР	690	0.5
Syed Rafiulla	IND	555	0.4
Shivraj(Babu)	IND	381	0.27
Abraham T J	IND	345	0.25
Ravindarkumar	IND	312	0.22
Narsappa	IND	265	0.19
Rajkumar	PPOI	240	0.17
	NOTA	957	0.69





#### **Polling Station Level Election Results**

#### Number and Name of Polling Stations (PS) (2023)

Number of Polling Stations	Name of Polling Stations
1	Govt. Higher Primary School Building Honnikeri Honnekeri
2	Govt. Lower Primary School Building Chondi Chondi
3	Govt. Higher Primary School Building Chouli Chawli
4	Govt. Higher Primary School Building Kaplapur-A
5	Gram Panchayat Office Building Kaplapur (A) Kaplapur-A
6	Govt. Higher Primary School Building Atiwal Atiwal
7	Govt. Higher Primary School Building Kolar (K) Kolar-K
8	Gram Panchayat Office Building (Kolar (K) Kolar-K
9	Govt. Library Building, Kolar (K) Kolar-K
10	Govt. Lower Primary School Building (Left Wing) Nizampur
11	Govt. Lower Primary School Building (Punarvasa Ti Kendra) Nizampur
12	Govt. H.R.P.S. Building (Right Wing) Kolar-B Kolar- B
13	Govt. H.R.P.S. Building (Left Wing) Kolar-B Kolar-B
14	Govt. Model Primary School Building Andoor
15	Govt. Higher Primary School Building, Andoor Andoor
16	Gram Panchayat Office Building Andoor
17	P.K.P.S. Bank Bulding Andoor
18	Govt. H.R.P.S. Building Qadarnagar
19	Govt. Higher Primary School Buildinr (Right Wing) Bakchawdi
20	Govt. Higher Primary School Building (Left Wing) Bakchawdi
21	Govt. Higher Primary School Building (Right Wing) Bellura

Number of Polling Stations	Name of Polling Stations
22	Govt. Higher Primary School Building (Left Wing) Bellura
23	Govt. Higher Primary School Building Zamistanpur
24	Govt. Higher Primary School Building (Urdu) (Rightwing) Zamistanpur
25	Govt. Higher Primary School Building (Urdu) (Left Wing) Zamistanpur
26	Gram Panchayat Office Building Ashtoor
27	Govt. Highe R Primary School Building Ashtoor Ashtoor
28	Govt. Lower Primary School Building Mirzapur-T
29	Gram Panchayat Building Sultanpur (J) Sultanpur-J
30	Govt. Higher Primary School New Building (Right Wing) Malkapur
31	Govt. Higher Primary School (New Building ) - Left Wing, Malkapur Malkapur
32	Govt. Higher Primary School Building (East Wing) Amlapur
33	Govt. Higher Primary School Building (North Wing) Amlapur
34	Govt. Higher Primary School Building (South Wing) Amlapur
35	Govt. Higher Primary School Building (West Wing) Amlapur
36	Old Gram Panchayat Office Building Sikindrapur
37	Govt. Higher Primary School Building Sikindrapur
38	Community Hall Building ( Punarvasat I Kendra) Sangolgi
39	Govt. Higher Primary School (Punarvasa Ti Kendra) Sangolgi
40	Ashrama School Building Sangolgi
41	Govt. Higher Primary School Building (Right Wing) Shamshirnagar
42	Govt. Higher Primary School Building (Left Wing) Shamshirnagar

#### **Polling Station Level Election Results**

#### Polling Station-wise Votes Secured by Overall Top Five Parties in Bidar South Assembly in Assembly Election (AE) under Bidar Parliamentary Constituency in Karnataka (2023)

Number of Polling Station	Winner - Dr. Shailendra Beldale (BJP)	Runner- up - Ashok Kheny (INC)	3rd - Bandeppa Khashempur (JD(S))	4th - Chandra Singh (IND)	5th - M. Naseemuddin Patel (AAP)	ΝΟΤΑ	Other	Total Votes Secured
36	442	222	206	31	27	2	14	944
37	95	248	190	134	9	6	20	702
38	365	147	160	173	20	4	15	884
39	130	270	100	32	6	3	7	548
40	253	145	89	56	12	15	33	603
41	99	316	71	21	34	0	9	550
42	175	221	60	30	16	2	11	515
43	353	138	218	19	23	1	16	768
44	300	401	162	26	4	2	9	904
45	212	295	142	49	10	4	11	723
46	19	142	43	41	5	0	1	251
47	305	301	162	60	17	8	12	865
48	67	285	256	14	18	3	7	650
49	37	67	161	4	6	0	3	278
50	52	407	263	16	25	5	9	777
51	73	635	112	69	34	6	16	945
52	87	368	257	21	1	1	9	744
53	48	119	127	40	4	0	7	345
54	368	226	99	15	9	0	13	730
55	279	219	149	90	4	4	10	755
56	380	65	121	47	7	4	6	630
57	156	326	63	333	6	6	25	915
58	372	160	91	135	4	12	17	791
59	286	61	109	109	5	4	12	586
60	24	281	91	97	4	4	14	515
61	394	176	298	103	18	6	14	1009
62	250	109	254	21	12	1	8	655
63	126	230	268	44	9	2	7	686
64	320	57	154	3	5	5	1	545
65	166	361	257	27	26	7	15	859
66	358	57	289	66	11	0	12	793
67	208	162	353	80	17	5	33	858
68	278	210	268	63	20	2	13	854
69	134	308	140	52	5	3	9	651
70	283	257	218	53	17	4	14	846





#### **Polling Station Level Election Results**

#### Winner, Runner-up and 3rd Party Position & Winning Margin According to Polling Stations in Bidar South Assembly in Assembly Election (AE) under Bidar Parliamentary **Constituency in Karnataka (2023)**

Station	/inner Party	Winner Votes (%)	Runner- up Party	Runner- up Votes (%)	Winning Margin Votes (%)	Third Party	Third Party Votes (%)	Other Votes (%)
71	INC	200 (35.71)	JD(S)	159 (28.39)	41 (7.32)	BJP	143 (25.54)	58 (10.36)
72	INC	364 (42.42)	BJP	249 (29.02)	115 (13.4)	JD(S)	138 (16.08)	107 (12.47)
73	JD(S)	403 (39.9)	BJP	227 (22.48)	176 (17.42)	INC	215 (21.29)	165 (16.34)
74	JD(S)	522 (71.31)	BJP	136 (18.58)	386 (52.73)	IND (CS)	26 (3.55)	48 (6.56)
75	JD(S)	589 (75.42)	BJP	94 (12.04)	495 (63.38)	IND (CS)	44 (5.63)	54 (6.91)
76	INC	212 (38.34)	BJP	149 (26.94)	63 (11.4)	JD(S)	123 (22.24)	69 (12.48)
77	INC	209 (38.92)	BJP	171 (31.84)	38 (7.08)	JD(S)	131 (24.39)	26 (4.84)
78	BJP	395 (51.63)	INC	204 (26.67)	191 (24.96)	JD(S)	91 (11.9)	75 (9.8)
79	BJP	223 (50.45)	INC	155 (35.07)	68 (15.38)	JD(S)	49 (11.09)	15 (3.39)
80	INC	421 (55.25)	JD(S)	137 (17.98)	284 (37.27)	BJP	101 (13.25)	103 (13.52)
81	INC	117 (36.22)	JD(S)	94 (29.1)	23 (7.12)	BJP	78 (24.15)	34 (10.53)
82	BJP	353 (37.2)	INC	296 (31.19)	57 (6.01)	JD(S)	185 (19.49)	115 (12.12)
83	INC	290 (47.15)	BJP	188 (30.57)	102 (16.58)	JD(S)	81 (13.17)	56 (9.11)
84	BJP	298 (43.5)	INC	263 (38.39)	35 (5.11)	JD(S)	58 (8.47)	66 (9.64)
85	INC	417 (75.68)	BJP	72 (13.07)	345 (62.61)	JD(S)	25 (4.54)	37 (6.72)
86	INC	311 (71.33)	BJP	96 (22.02)	215 (49.31)	JD(S)	13 (2.98)	16 (3.67)
87	INC	297 (62.79)	BJP	126 (26.64)	171 (36.15)	JD(S)	21 (4.44)	29 (6.13)
88	INC	484 (77.44)	AAP	48 (7.68)	436 (69.76)	BJP	39 (6.24)	54 (8.64)
89	BJP	228 (38.26)	INC	156 (26.17)	72 (12.09)	JD(S)	113 (18.96)	99 (16.61)
90	BJP	298 (52.28)	INC	120 (21.05)	178 (31.23)	JD(S)	104 (18.25)	48 (8.42)
91	BJP	213 (44.75)	INC	128 (26.89)	85 (17.86)	JD(S)	67 (14.08)	68 (14.29)
92	INC	173 (35.52)	BJP	106 (21.77)	67 (13.75)	JD(S)	97 (19.92)	111 (22.79)
93	BJP	398 (54.67)	INC	145 (19.92)	253 (34.75)	JD(S)	70 (9.62)	115 (15.8)
94	INC	290 (49.49)	JD(S)	175 (29.86)	115 (19.63)	BJP	56 (9.56)	65 (11.09)
95	JD(S)	211 (43.69)	INC	127 (26.29)	84 (17.4)	BJP	97 (20.08)	48 (9.94)
96	JD(S)	237 (29.81)	INC	211 (26.54)	26 (3.27)	IND (CS)	184 (23.14)	163 (20.5)
97 IN	ND (CS)	219 (32.59)	INC	175 (26.04)	44 (6.55)	BJP	153 (22.77)	125 (18.6)
98	BJP	176 (35.13)	IND (CS)	145 (28.94)	31 (6.19)	JD(S)	117 (23.35)	63 (12.57)
99	INC	244 (45.44)	BJP	166 (30.91)	78 (14.53)	JD(S)	72 (13.41)	55 (10.24)
100	INC	345 (58.28)	BJP	154 (26.01)	191 (32.27)	JD(S)	39 (6.59)	54 (9.12)
101	INC	384 (61.84)	BJP	95 (15.3)	289 (46.54)	JD(S)	94 (15.14)	48 (7.73)
102	INC	188 (31.13)	IND (CS)	166 (27.48)	22 (3.65)	JD(S)	120 (19.87)	130 (21.52)
103	INC	192 (31.22)	JD(S)	172 (27.97)	20 (3.25)	IND (CS)	119 (19.35)	132 (21.46)
104	BJP	502 (57.31)	JD(S)	180 (20.55)	322 (36.76)	INC	151 (17.24)	43 (4.91)
105	INC	604 (61.26)	BJP	130 (13.18)	474 (48.08)	JD(S)	126 (12.78)	126 (12.78)





#### **Socio-Economic Amenities - Rural**

#### **Access to Education Facilities**

	e (% of Popula	ation)			
Particulars	Available	Not Available	If Not (Distance of	t Available Nearest Fac	ility)
			Α	В	С
Govt. Primary School	94 (100)	0 (0)	0 (0)	0 (0)	0 (0)
Private Primary School	48 (66)	46 (34)	0 (0)	0 (0)	0 (0)
Govt. Middle School	80 (94)	14 (6)	8 (3)	5 (2)	0 (0)
Private Middle School	30 (46)	64 (54)	0 (0)	0 (0)	0 (0)
Govt. Secondary School	26 (48)	68 (52)	36 (25)	29 (23)	0 (0)
Private Secondary School	8 (21)	86 (79)	0 (0)	0 (0)	0 (0)
Govt. Senior Secondary School	6 (17)	88 (83)	24 (20)	37 (34)	25 (23)
Private Senior Secondary School	5 (14)	89 (86)	0 (0)	0 (0)	0 (0)
Govt. Arts and Science Degree College	0 (0)	94 (100)	6 (5)	16 (19)	71 (71)
Private Arts and Science Degree College	1 (5)	93 (95)	0 (0)	0 (0)	0 (0)
Govt. Engineering College	0 (0)	94 (100)	0 (0)	0 (0)	0 (0)
Private Engineering College	0 (0)	94 (100)	5 (3)	13 (16)	76 (81)
Govt. Medicine College	0 (0)	94 (100)	25 (35)	8 (10)	60 (54)
Private Medicine College	0 (0)	94 (100)	0 (0)	0 (0)	1 (2)
Govt. Management Institute	0 (0)	94 (100)	0 (0)	0 (0)	1 (1)
Private Management Institute	0 (0)	94 (100)	8 (7)	10 (13)	75 (78)
Govt. Polytechnic	0 (0)	94 (100)	5 (4)	16 (19)	72 (77)
Private Polytechnic	0 (0)	94 (100)	0 (0)	0 (0)	1 (1)
Govt. Vocational Training School/ITI	0 (0)	94 (100)	5 (4)	15 (19)	64 (67)
Private Vocational Training School/ITI	3 (5)	91 (95)	2 (2)	2 (2)	3 (2)
Govt. Non Formal Training Centre	0 (0)	94 (100)	4 (3)	18 (21)	71 (75)
Private Non Formal Training Centre	1 (1)	93 (99)	0 (0)	0 (0)	0 (0)
Govt. School For Disabled	0 (0)	94 (100)	5 (4)	13 (17)	35 (40)
Private School For Disabled	0 (0)	94 (100)	1 (1)	0 (0)	40 (38)
Government Others	1 (1)	93 (99)	8 (7)	11 (15)	33 (38)
Private Others	1 (1)	93 (99)	0 (0)	0 (0)	41 (39)

Note : Distance A : Less than 5 km; B : Between 5-10 km; C : 10+ km.; Source : Data Analysis is based on 2011 Census.



#### DISCLAIMER

The Terms of Use and Disclaimer of Datanet India Private Limited (hereinafter referred to as "Datanet") for use of this analysis report of **Bidar South Assembly Constituency (Bidar South Vidhan Sabha)** :-

- 1. **Assembly Factbook**<sup>™</sup> is a Registered Trade Mark owned by Datanet.
- 2. All the maps are sketched and graphical representation only and have not been drawn to the scale and also not to represent the actual geographical area or boundary of the unit.
- 3. The data for the aforesaid analysis is based on authentic sources and has been culled from the various publications of Census, CSO and NSSO for district and block level data, various central and state government departments, Central & State Elections Commissions and the concerned Returning Officers' releases, Electoral Rolls, Election results and allied publications, internal assessment, surveys, estimates and analysis. Therefore, certain adjustment of data at micro level may have been done to arrive closer to the macro data.
- 4. Data have been provided on an "As Is" and "As AVAILABLE" basis
- 5. The colours shown in the maps or diagram and charts of a particular party, alliance or AC are indicative and do not represent them.
- 6. This publication which includes maps, sheets, graphs and data would be the property under copyright of Datanet only. The user may use these for its internal study, analysis and research purposes. It's public display, re-selling or any commercial uses by the user are not allowed.
- 7. Datanet has taken due care and caution in compilation and processing of data and allied information, but does not guarantee the accuracy, adequacy or completeness of any information/analysis and will be not responsible for any errors or omissions or for the results obtained from the use of such information/analysis.
- 8. All the contents for the publication have been culled from various authentic sources and Datanet reasonably believes such sources to be reliable, but does not make any representations, express or implied as to the accuracy or fitness of use of such information. The information or contents of the information/analysis do not constitute advice and should not be relied upon in making (or refraining from making) any decision. Any reliance placed upon the information provided by Datanet is the sole responsibility and strictly at the user's risk.
- 9. In no event will Datanet be liable for any damages (including, without limitation, damages for loss of business projects, or loss of profits) arising in contract, tort or otherwise from the use of or inability to use any of its contents, or from any action taken (or refrained from being taken) as a result of using the analysis or any of its contents. Datanet its directors, owners, editors, officials, employees, distributor and agents or any associate will not be liable for any errors in the information contained or any consequences arising from the use of the contents of the provided information/analysis.
- 10. If any provision of these terms and conditions is held invalid or illegal or unenforceable for any reason by any court of competent jurisdiction, such provision shall be severed and the remainder of provisions of the terms and conditions shall continue in full force and effect as if the Term of Use had been executed with the invalid, illegal or unenforceable provision eliminated.
- 11. If there are any discrepancies in the information provided, please bring it to attention of Datanet for suitable rectification measures.

## **Buy Online This Complete Book At**

# **Datanet India eBooks Store**

## www.indiastatpublications.com

or go directly at

http://www.indiastatpublications.com/ Assembly\_factbook/Karnataka/Bidar/ Bidar\_South

# indiastatelections

