

# Karnataka Assembly Factbook<sup>™</sup>

**Bhalki Assembly Constituency** 



Key Electoral Data of Bhalki Assembly Constituency (Vidhan Sabha)



## Karnataka Assembly Factbook<sup>™</sup> Bhalki Assembly Constituency



## Bhalki Vidhan Sabha

#### **Editor & Director**

Dr. R.K. Thukral

#### **Research Editor**

Dr. Shafeeq Rahman

#### Compiled, Researched and Published by

Datanet India Pvt. Ltd. D-100, 1st Floor, Okhla Industrial Area, Phase-I, New Delhi- 110020. Ph.: 91-11- 43580781-84 Email : support@indiastatpublications.com Website : http://www.indiastatelections.com

#### **Online Book Store :**

www.indiastatpublications.com

**Report No. :** AFB/KA-051-0125

**ISBN :** 978-93-5763-986-6

First Edition : January, 2018

#### Eighth Updated Edition : January, 2025

Price : Rs.11500/-

US\$ 310

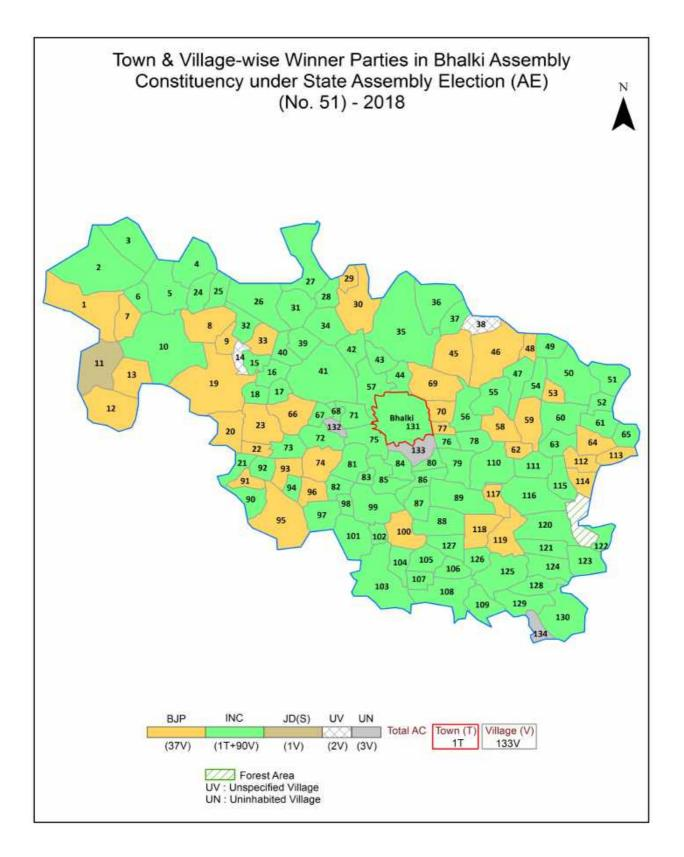
#### © Datanet India Pvt. Ltd.

All rights reserved. No part of this book may be reproduced, stored in a retrieval system or transmitted in any form or by any means, mechanical photocopying, photographing, scanning, recording or otherwise without the prior written permission of the publisher. Please refer to Disclaimer at page no. 230 for the use of this publication.

Printed in India

No.	Particulars	Page No.				
1	<b>Introduction</b> Assembly Constituency - (Vidhan Sabha) at a Glance   Features of Assembly as per Delimitation Commission of India (2008)	1-2				
	Location and Political Maps					
2	Location Map   Boundaries of Assembly Constituency - (Vidhan Sabha) in District   Boundaries of Assembly Constituency under Parliamentary Constituency - (Lok Sabha)   Town & Village-wise Winner Parties- 2024, 2023, 2019, 2018, 2014, 2013 and 2009	3-11				
	Administrative Setup (2011)					
3	District   Sub-district   Towns   Villages   Inhabited Villages   Uninhabited Villages   Village Panchayat   Intermediate Panchayat	12-19				
	Demographics (2011)					
4	Population   Households   Rural/Urban Population   Towns and Villages by Population Size   Sex Ratio (Total & 0-6 Years)   Religious Population   Social Population   Literacy Rate	20-21				
	Electoral Features					
5	Important Dates of Last Elections Held   Electors by Gender   Service Electors   Voters   Voters Turnout   Polling Stations & Average Number of Electors per Polling Station   Electors by Age Group   Present Elected Representatives	22-27				
	Historical Summary Election Results					
6	Vote Share of Major Parties   Winning Margin (Number & Percentage)   Polarity of Parties   Summary Result of Assembly Segment of Parliamentary Elections 2024, 2019, 2014, 2009, 2004 and 1999   Summary Result of Assembly Elections 2023, 2018, 2013, 2008, 2004, 1999, 1994, 1989, 1985, 1983, 1978, 1972, 1967, 1962 and 1957	28-51				
	Polling Station Level Election Results					
7	Name and Number of Polling Station 2024, 2023, 2019, 2018, 2014, 2013 and 2009   Polling Station-wise Electors, Voters & Voters Turnout 2024, 2023, 2019, 2018, 2014, 2013 and 2009   Polling Station wise Elections Results 2024, 2023, 2019, 2018, 2014, 2013 and 2009	52-210				
_	Share of Assembly Constituency					
8	Share of Assembly Constituency - (Vidhan Sabha) in State, District and Parliamentary Constituency - (Lok Sabha)	211				
	Socio-Economic Amenities (2011)					
9	Access to Administrative Units   Agricultural, Manufacturing and Industrial Commodities   Demographic Indicators   Education   Health & Manpower   Drinking Water Supply   Sanitation   Entertainment and Recreations Infrastructure   Power   Food Allocation Distribution and Marketing of Agriculture Commodities Infrastructure   Transport and Road Infrastructure   Communication   Banking and Financial Services   Land Use   Irrigation Source					
10	Abbreviation & Sources	228-229				
11	Disclaimer	230				

#### **Location & Political Map**



indiastatelections



#### **Administrative Setup**

#### List of Village Panchayat & Intermediate Panchayat (Block) Name - 2011

Village Name	Village Panchayat Name	Intermediate Panchayat Name
Ahmadabad	Konmelkunda	Bhalki
Alandi	Dongapur	Bhalki
Allabad	Halbarga	Bhalki
Alwai	Alwai	Bhalki
Ambesangu	Ambesangu	Bhalki
Anandwadi	Bhatambra	Bhalki
Atnoor	Lakhangaon	Bhalki
Atterga	Alwai	Bhalki
Badjawalga	Madkatti	Bhalki
Balur	Balur	Bhalki
Bardapur	Dawargaon	Bhalki
Beeri	Beeri(B)	Bhalki
Beeri (K)	Nittur(B)	Bhalki
Bhatambra	Bhatambra	Bhalki
Bhatsangvi	Methimelkunda	Bhalki
Bolegaon	Mehkar	Bhalki
Byalhalli	Byalhalli	Bhalki
Bylhalli	Warwatti	Bhalki
Chalkapur	Chalkapur	Bhalki
Chandapur	Balur	Bhalki
Chikalchanda	Siddeshwar	Bhalki
Chitta	Dawargaon	Bhalki
Dadgi	Dadgi	Bhalki
Dawargaon	Dawargaon	Bhalki
Dhanura	Dhanoora	Bhalki
Dharajwadi	Talwada (K)	Bhalki
Dongapur	Dongapur	Bhalki
Dongargi	Balur	Bhalki
Eklaspur	Madkatti	Bhalki

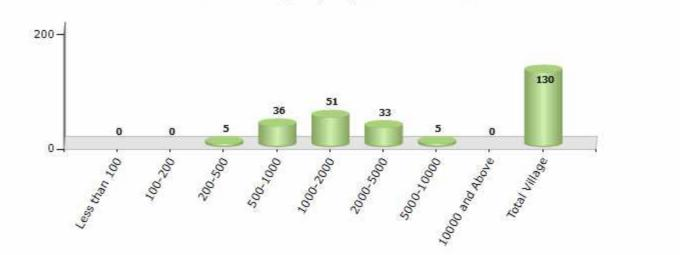


#### **Demographic**

#### Number of Villages by Population Size - 2011

Less than 100	100- 200	200- 500	500- 1000	1000- 2000	2000- 5000	5000- 10000	10000 and Above	Total Village
0	0	5	36	51	33	5	0	130

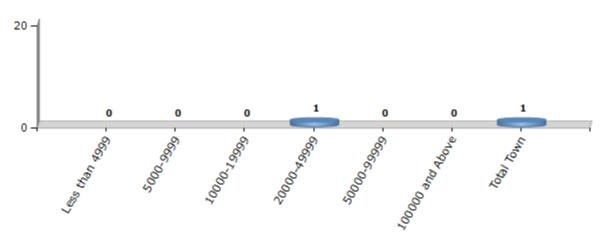
Number of Villages by Population Size - 2011



#### Number of Towns by Population Size - 2011

Less than	5000-9999	10000-	20000-	50000-	100000 and	Total
4999		19999	49999	99999	Above	Town
0	0	0	1	0	0	1

Number of Towns by Population Size - 2011





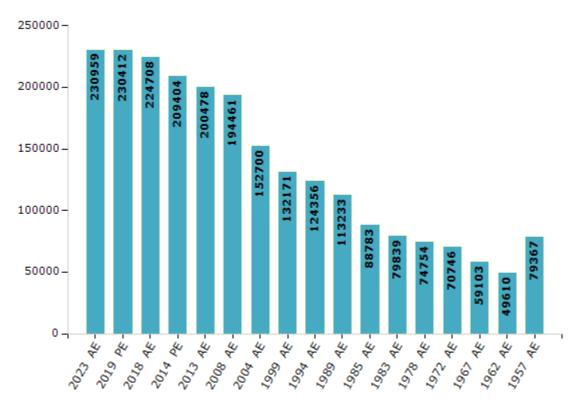


#### **Electoral Features**

#### **Electors by Male & Female**

Year	Male	Female	Others	Total	Year	Male	Female	Others	Total
2023 AE	120404	110552	3	230959	1999 AE	67353	64818	-	132171
2019 PE	120411	109996	5	230412	1994 AE	63631	60725	-	124356
2018 AE	117884	106815	9	224708	1989 AE	57753	55480	-	113233
2014 PE	110480	98921	3	209404	1985 AE	45319	43464	-	88783
2013 AE	105708	94766	4	200478	1983 AE	41233	38606	-	79839
2009 PE	-	-	-	-	1978 AE	37348	37406	-	74754
2008 AE	101112	93349	-	194461	1972 AE	36408	34338	-	70746
2004 PE	-	-	-	-	1967 AE	-	-	-	59103
2004 AE	78277	74423	-	152700	1962 AE	-	-	-	49610
1999 PE	-	-	-	-	1957 AE	-	-	-	79367

Number of Electors



Note : AE : Assembly Election, PE : Assembly Segment of Parliamentary Election

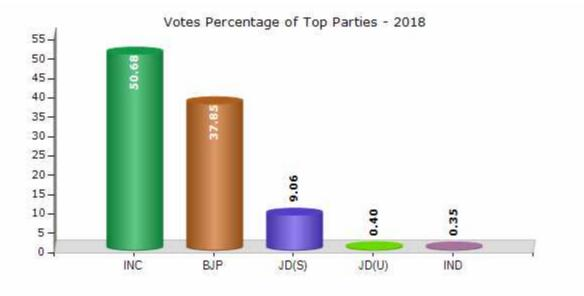




#### **Historical Summary Election Results**

#### **Summary Result of Assembly Election - 2018**

Candidate Name	Party	Votes	Votes %
Eshwar Khandre	INC	84673	50.68
D K Sidram	BJP	63235	37.85
Khandre Prakash	JD(S)	15142	9.06
Eshwarappa Chakote Advocate	JD(U)	668	0.4
Vaijinath Shapure	IND	577	0.35
Balajirao	IND	468	0.28
Sharad	IND	419	0.25
Venkat Rao Biradar	SHS	280	0.17
Puttaraj	SP	209	0.13
Umesh	IND	183	0.11
Bansilal	IND	162	0.1
	NOTA	1042	0.62





#### **Polling Station Level Election Results**

#### Number and Name of Polling Stations (PS) (2023)

Number of Polling Stations	Name of Polling Stations
1	Gram Panchayat Builiding Lakhangaon
2	Govt Model Primary School Builiding Lakhagaon (South Part)
3	Govt Model Primary School Builiding Lakhagaon North Wing
4	Govt Model Primary School Builiding East Wing Lakhagaon
5	Govt Hrps Builiding Sompur
6	Govt Hrps Builiding Atnoor
7	Govt Model Primary School Builiding Alandi
8	Anganwadi Kendra Builiding Alandi
9	Govt Hrps Builiding Hunaji (A)
10	Govt Hrps Builiding Hacchikamath
11	Govt Hrps Builiding Dongapur
12	Govt Hrps Builiding Dongapur
13	Govt High School New Builiding Dongapur
14	Govt High School New Builiding Left Part Dongapur
15	Govt Hrps Builiding Talwad (M) North Part
16	Govt Hrps Builiding Talwad (M) South Part
17	Govt Hrps Builiding Lanjawad
18	Govt Hrps Builiding East Wing Lanjawad
19	Govt Hrps Builiding Kaknal (East Wing)
20	Govt Hrps Builiding Kaknal (West Wing)
21	Gram Panchayat Builiding Shivani

Number of Polling Stations	Name of Polling Stations
22	Govt Hrps Builiding Shivani (East Wing)
23	Govt Hrps Builiding Shivani (North Wing)
24	Govt Hrps Builiding Kasartugaon (East Wing)
25	Govt Hrps Builiding Kasartugaon (West Wing)
26	Govt Hrps Builiding Kasartugaon (Wadi)
27	Govt Hrps Builiding Manikeshwar
28	Govt Hrps Builiding Yellamawadi
29	Govt Hrps Builiding Alawai (South Wing)
30	Govt Hrps Builiding Alawai (North Wing)
31	Govt Hrps Builiding Alawai (East Wing)
32	Govt Hrps Builiding Gunjarga
33	Govt Model Primary School Builiding (East Wing) Attarga
34	Govt Model Primary School Builiding (West Wing)Attarga
35	Govt Hrps Builiding East Wing Bolegaon
36	Govt Hrps Builiding West Wing Bolegaon
37	Govt Hrps Builiding (East Wing) Bhatasangavi
38	Govt Hrps Builiding (West Wing) Bhatasangavi
39	Govt Hrps Builiding Tamgyala
40	Gram Panchayat Builiding Methimelkunda
41	Govt Hrps Builiding Methimelkunda
42	Govt Hrps Builiding Methimelkunda (Wadi)



#### **Polling Station Level Election Results**

#### Polling Station-wise Votes Secured by Overall Top Five Parties in Bhalki Assembly in Assembly Election (AE) under Bidar Parliamentary Constituency in Karnataka (2023)

Number of Polling Station	Winner - Eshwar Khandre (INC)	Runner-up - Prakash Khandre (BJP)	3rd - Tukaram Hajare S/O Narayanrao (AAP)	4th - Rouf Patel (JD(S))	5th - Vaijinath S/O Bajirao Tagare (IND)	ΝΟΤΑ		Total Votes Secured
36	193	127	0	0	3	2	0	325
37	201	301	3	4	2	1	1	513
38	549	246	6	4	1	11	3	820
39	256	152	2	3	0	0	1	414
40	377	367	2	3	3	4	1	757
41	322	95	5	0	1	3	1	427
42	342	136	1	0	0	3	1	483
43	582	334	6	2	1	5	4	934
44	582	340	3	3	0	2	0	930
45	243	379	1	0	0	0	2	625
46	416	411	2	1	2	3	0	835
47	400	387	3	2	4	5	2	803
48	424	462	3	6	2	3	3	903
49	354	239	0	2	2	2	4	603
50	273	293	4	1	5	1	3	580
51	407	325	2	0	1	3	4	742
52	524	196	3	3	2	12	6	746
53	273	275	4	0	0	1	3	556
54	388	162	2	3	3	5	4	567
55	730	313	4	2	1	6	5	1061
56	275	183	1	1	1	0	1	462
57	349	292	1	2	0	5	1	650
58	490	278	6	6	0	8	1	789
59	236	505	1	4	1	2	1	750
60	535	223	2	1	0	2	1	764
61	341	307	2	0	0	1	0	651
62	469	278	1	0	4	1	3	756
63	359	405	2	1	4	3	4	778
64	515	292	5	5	3	3	2	825
65	357	149	1	3	1	5	2	518
66	257	388	3	0	0	0	6	654
67	289	303	0	3	0	2	1	598
68	348	136	0	1	2	1	0	488
69	275	316	0	1	3	2	3	600
70	315	254	4	3	2	1	6	585

#### **Polling Station Level Election Results**

#### Winner, Runner-up and 3rd Party Position & Winning Margin According to Polling Stations in Bhalki Assembly in Assembly Election (AE) under Bidar Parliamentary Constituency in Karnataka (2023)

Polling Station Number	Winner Party	Winner Votes (%)	Runner- up Party	Runner- up Votes (%)	Winning Margin Votes (%)	Third Party	Third Party Votes (%)	Other Votes (%)
71	INC	451 (71.93)	BJP	163 (26)	288 (45.93)	AAP	2 (0.32)	11 (1.75)
72	BJP	349 (49.15)	INC	347 (48.87)	2 (0.28)	AAP	5 (0.7)	9 (1.27)
73	INC	371 (83.18)	BJP	68 (15.25)	303 (67.93)	JD(S)	3 (0.67)	4 (0.9)
74	INC	522 (53.98)	BJP	425 (43.95)	97 (10.03)	AAP	4 (0.41)	16 (1.65)
75	INC	461 (63.59)	BJP	257 (35.45)	204 (28.14)	AAP	5 (0.69)	2 (0.28)
76	INC	346 (54.83)	BJP	273 (43.26)	73 (11.57)	AAP	4 (0.63)	8 (1.27)
77	INC	321 (61.14)	BJP	199 (37.9)	122 (23.24)	JD(S)	1 (0.19)	4 (0.76)
78	INC	561 (64.33)	BJP	297 (34.06)	264 (30.27)	AAP	3 (0.34)	11 (1.26)
79	INC	351 (59.29)	BJP	240 (40.54)	111 (18.75)	AAP	0 (0)	1 (0.17)
80	BJP	260 (52.74)	INC	227 (46.04)	33 (6.7)	AAP	1 (0.2)	5 (1.01)
81	BJP	283 (57.64)	INC	203 (41.34)	80 (16.3)	AAP	2 (0.41)	3 (0.61)
82	BJP	261 (61.7)	INC	154 (36.41)	107 (25.29)	JD(S)	3 (0.71)	5 (1.18)
83	BJP	374 (51.44)	INC	333 (45.8)	41 (5.64)	AAP	4 (0.55)	16 (2.2)
84	INC	359 (49.31)	BJP	345 (47.39)	14 (1.92)	IND (V)	8 (1.1)	16 (2.2)
85	INC	292 (51.68)	BJP	268 (47.43)	24 (4.25)	AAP	1 (0.18)	4 (0.71)
86	INC	338 (63.77)	BJP	180 (33.96)	158 (29.81)	AAP	5 (0.94)	7 (1.32)
87	INC	310 (52.28)	BJP	272 (45.87)	38 (6.41)	IND (V)	3 (0.51)	8 (1.35)
88	BJP	328 (49.7)	INC	319 (48.33)	9 (1.37)	AAP	2 (0.3)	11 (1.67)
89	INC	523 (62.41)	BJP	289 (34.49)	234 (27.92)	JD(S)	5 (0.6)	21 (2.51)
90	INC	401 (65.63)	BJP	194 (31.75)	207 (33.88)	JD(S)	5 (0.82)	11 (1.8)
91	INC	577 (64.18)	BJP	295 (32.81)	282 (31.37)	AAP	8 (0.89)	19 (2.11)
92	BJP	478 (60.89)	INC	286 (36.43)	192 (24.46)	JD(S)	6 (0.76)	15 (1.91)
93	BJP	163 (58.84)	INC	103 (37.18)	60 (21.66)	AAP	2 (0.72)	9 (3.25)
94	INC	356 (50.35)	BJP	336 (47.52)	20 (2.83)	JD(S)	4 (0.57)	11 (1.56)
95	INC	363 (52.61)	BJP	315 (45.65)	48 (6.96)	JD(S)	5 (0.72)	7 (1.01)
96	INC	471 (55.28)	BJP	370 (43.43)	101 (11.85)	AAP	3 (0.35)	8 (0.94)
97	INC	318 (59.66)	BJP	208 (39.02)	110 (20.64)	JD(S)	2 (0.38)	5 (0.94)
98	INC	394 (68.76)	BJP	159 (27.75)	235 (41.01)	AAP	5 (0.87)	15 (2.62)
99	INC	343 (50.97)	BJP	317 (47.1)	26 (3.87)	JD(S)	5 (0.74)	8 (1.19)
100	INC	520 (63.41)	BJP	280 (34.15)	240 (29.26)	AAP	9 (1.1)	11 (1.34)
101	INC	411 (54.08)	BJP	334 (43.95)	77 (10.13)	JD(S)	4 (0.53)	11 (1.45)
102	BJP	430 (63.14)	INC	241 (35.39)	189 (27.75)	AAP	2 (0.29)	8 (1.17)
103	INC	523 (61.1)	BJP	308 (35.98)	215 (25.12)	AAP	6 (0.7)	19 (2.22)
104	INC	403 (70.7)	ВЈР	158 (27.72)	245 (42.98)	IND (V)	3 (0.53)	6 (1.05)
105	BJP	343 (51.58)	INC	316 (47.52)	27 (4.06)	AAP	1 (0.15)	5 (0.75)





#### **Socio-Economic Amenities - Rural**

#### **Access to Education Facilities**

	Number of Village (% of Population)							
Particulars	Available	Not Available	If Not (Distance of	cility)				
			Α	В	С			
Govt. Primary School	128 (99)	2 (1)	0 (0)	2 (1)	0 (0)			
Private Primary School	20 (30)	110 (70)	0 (0)	0 (0)	0 (0)			
Govt. Middle School	103 (92)	27 (8)	9 (2)	8 (3)	0 (0)			
Private Middle School	13 (19)	117 (81)	2 (1)	7 (2)	0 (0)			
Govt. Secondary School	33 (47)	97 (53)	41 (20)	45 (23)	0 (0)			
Private Secondary School	12 (18)	118 (82)	0 (0)	2 (1)	0 (0)			
Govt. Senior Secondary School	6 (9)	124 (91)	14 (9)	34 (23)	72 (52)			
Private Senior Secondary School	6 (10)	124 (90)	0 (0)	0 (0)	0 (0)			
Govt. Arts and Science Degree College	0 (0)	130 (100)	10 (8)	17 (16)	57 (42)			
Private Arts and Science Degree College	0 (0)	130 (100)	4 (2)	7 (5)	35 (28)			
Govt. Engineering College	0 (0)	130 (100)	0 (0)	0 (0)	0 (0)			
Private Engineering College	0 (0)	130 (100)	7 (3)	23 (20)	100 (78)			
Govt. Medicine College	0 (0)	130 (100)	19 (16)	21 (15)	90 (69)			
Private Medicine College	0 (0)	130 (100)	0 (0)	0 (0)	0 (0)			
Govt. Management Institute	0 (0)	130 (100)	0 (0)	0 (0)	0 (0)			
Private Management Institute	1 (1)	129 (99)	5 (2)	22 (18)	102 (80)			
Govt. Polytechnic	0 (0)	130 (100)	0 (0)	0 (0)	8 (9)			
Private Polytechnic	1 (1)	129 (99)	7 (3)	23 (20)	91 (68)			
Govt. Vocational Training School/ITI	0 (0)	130 (100)	0 (0)	1 (2)	8 (10)			
Private Vocational Training School/ITI	0 (0)	130 (100)	6 (2)	25 (20)	90 (66)			
Govt. Non Formal Training Centre	0 (0)	130 (100)	4 (2)	16 (11)	70 (55)			
Private Non Formal Training Centre	1 (1)	129 (99)	3 (1)	7 (9)	29 (23)			
Govt. School For Disabled	0 (0)	130 (100)	0 (0)	0 (0)	30 (28)			
Private School For Disabled	0 (0)	130 (100)	0 (0)	6 (3)	94 (69)			
Government Others	0 (0)	130 (100)	0 (0)	1 (0)	83 (63)			
Private Others	1 (3)	129 (97)	0 (0)	5 (2)	40 (31)			

Note : Distance A : Less than 5 km; B : Between 5-10 km; C : 10+ km.; Source : Data Analysis is based on 2011 Census.



#### DISCLAIMER

The Terms of Use and Disclaimer of Datanet India Private Limited (hereinafter referred to as "Datanet") for use of this analysis report of **Bhalki Assembly Constituency (Bhalki Vidhan Sabha)** :-

- 1. **Assembly Factbook**<sup>™</sup> is a Registered Trade Mark owned by Datanet.
- 2. All the maps are sketched and graphical representation only and have not been drawn to the scale and also not to represent the actual geographical area or boundary of the unit.
- 3. The data for the aforesaid analysis is based on authentic sources and has been culled from the various publications of Census, CSO and NSSO for district and block level data, various central and state government departments, Central & State Elections Commissions and the concerned Returning Officers' releases, Electoral Rolls, Election results and allied publications, internal assessment, surveys, estimates and analysis. Therefore, certain adjustment of data at micro level may have been done to arrive closer to the macro data.
- 4. Data have been provided on an "As Is" and "As AVAILABLE" basis
- 5. The colours shown in the maps or diagram and charts of a particular party, alliance or AC are indicative and do not represent them.
- 6. This publication which includes maps, sheets, graphs and data would be the property under copyright of Datanet only. The user may use these for its internal study, analysis and research purposes. It's public display, re-selling or any commercial uses by the user are not allowed.
- 7. Datanet has taken due care and caution in compilation and processing of data and allied information, but does not guarantee the accuracy, adequacy or completeness of any information/analysis and will be not responsible for any errors or omissions or for the results obtained from the use of such information/analysis.
- 8. All the contents for the publication have been culled from various authentic sources and Datanet reasonably believes such sources to be reliable, but does not make any representations, express or implied as to the accuracy or fitness of use of such information. The information or contents of the information/analysis do not constitute advice and should not be relied upon in making (or refraining from making) any decision. Any reliance placed upon the information provided by Datanet is the sole responsibility and strictly at the user's risk.
- 9. In no event will Datanet be liable for any damages (including, without limitation, damages for loss of business projects, or loss of profits) arising in contract, tort or otherwise from the use of or inability to use any of its contents, or from any action taken (or refrained from being taken) as a result of using the analysis or any of its contents. Datanet its directors, owners, editors, officials, employees, distributor and agents or any associate will not be liable for any errors in the information contained or any consequences arising from the use of the contents of the provided information/analysis.
- 10. If any provision of these terms and conditions is held invalid or illegal or unenforceable for any reason by any court of competent jurisdiction, such provision shall be severed and the remainder of provisions of the terms and conditions shall continue in full force and effect as if the Term of Use had been executed with the invalid, illegal or unenforceable provision eliminated.
- 11. If there are any discrepancies in the information provided, please bring it to attention of Datanet for suitable rectification measures.

### **Buy Online This Complete Book At**

## **Datanet India eBooks Store**

### www.indiastatpublications.com

or go directly at

http://www.indiastatpublications.com/ Assembly\_factbook/Karnataka/Bidar/ Bhalki

## indiastatelections

