

Karnataka

Assembly Factbook™

Gokak Assembly Constituency



Key Electoral Data of Gokak Assembly Constituency (Vidhan Sabha)



Karnataka Assembly Factbook[™]

Gokak Assembly Constituency



Gokak Vidhan Sabha

Editor & Director

Dr. R.K. Thukral

Research Editor

Dr. Shafeeq Rahman

Compiled, Researched and Published by

Datanet India Pvt. Ltd.

D-100, 1st Floor, Okhla Industrial Area, Phase-I, New Delhi- 110020.

Ph.: 91-11- 43580781-84

Email: support@indiastatpublications.com Website: http://www.indiastatelections.com

Online Book Store:

www.indiastatpublications.com

Report No.: AFB/KA-009-0125

ISBN: 978-93-5763-978-1

First Edition: January, 2018

Eighth Updated Edition: January, 2025

Price: Rs.11500/-

US\$ 310

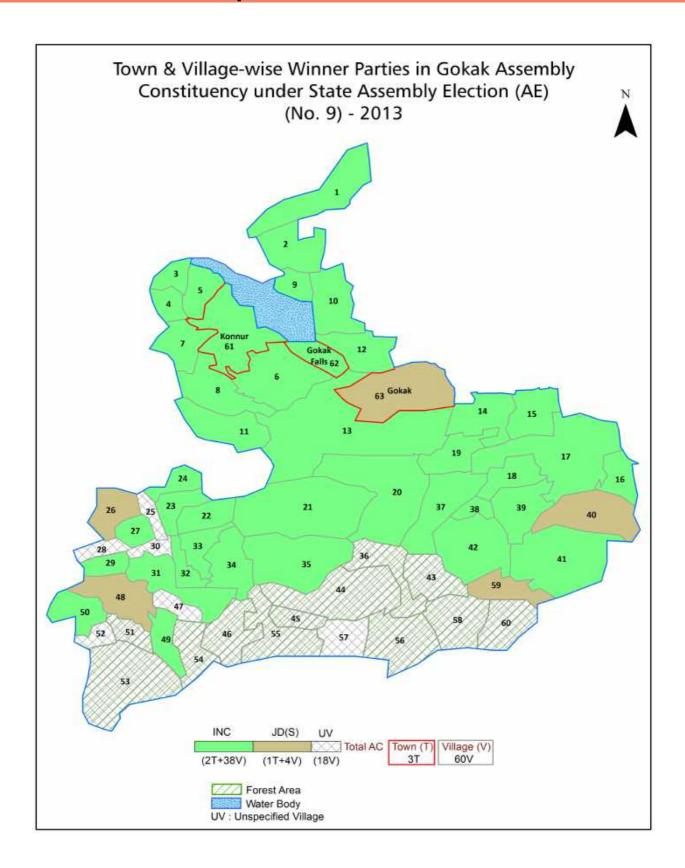
© Datanet India Pvt. Ltd.

All rights reserved. No part of this book may be reproduced, stored in a retrieval system or transmitted in any form or by any means, mechanical photocopying, photographing, scanning, recording or otherwise without the prior written permission of the publisher. Please refer to Disclaimer at page no. 194 for the use of this publication.

Printed in India

No.	Particulars	Page No.
	Introduction	
1	Assembly Constituency - (Vidhan Sabha) at a Glance Features of Assembly as per Delimitation Commission of India (2008)	1-2
	Location and Political Maps	
2	Location Map Boundaries of Assembly Constituency - (Vidhan Sabha) in District Boundaries of Assembly Constituency under Parliamentary Constituency - (Lok Sabha) Town & Village-wise Winner Parties- 2024, 2019, 2018, 2014, 2013 and 2009	3-11
	Administrative Setup (2011)	
3	District Sub-district Towns Villages Inhabited Villages Uninhabited Villages Village Panchayat Intermediate Panchayat	12-15
	Demographics (2011)	
4	Population Households Rural/Urban Population Towns and Villages by Population Size Sex Ratio (Total & 0-6 Years) Religious Population Social Population Literacy Rate	16-17
	Electoral Features	
5	Important Dates of Last Elections Held Electors by Gender Service Electors Voters Voters Turnout Polling Stations & Average Number of Electors per Polling Station Electors by Age Group Present Elected Representatives	18-23
	Historical Summary Election Results	
6	Vote Share of Major Parties Winning Margin (Number & Percentage) Polarity of Parties Summary Result of Assembly Segment of Parliamentary Elections 2024, 2019, 2014, 2009, 2004 and 1999 Summary Result of Assembly Elections 2023, 2018, 2013, 2008, 2004, 1999, 1994, 1989, 1985, 1983, 1978, 1972 and 1967	24-46
	Polling Station Level Election Results	
7	Name and Number of Polling Station 2024, 2019, 2018, 2014, 2013 and 2009 Polling Station-wise Electors, Voters & Voters Turnout 2024, 2019, 2018, 2014, 2013 and 2009 Polling Station wise Elections Results 2024, 2019, 2018, 2014, 2013 and 2009	47-174
	Share of Assembly Constituency	
8	Share of Assembly Constituency - (Vidhan Sabha) in State, District and Parliamentary Constituency - (Lok Sabha)	175
	Socio-Economic Amenities (2011)	
9	Access to Administrative Units Agricultural, Manufacturing and Industrial Commodities Demographic Indicators Education Health & Manpower Drinking Water Supply Sanitation Entertainment and Recreations Infrastructure Power Food Allocation Distribution and Marketing of Agriculture Commodities Infrastructure Transport and Road Infrastructure Communication Banking and Financial Services Land Use Irrigation Source	177-191
10	Abbreviation & Sources	192-193
11	Disclaimer	194

Location & Political Map





Administrative Setup

List of Village Panchayat & Intermediate Panchayat (Block) Name - 2011

Village Name	Village Panchayat Name	Intermediate Panchayat Name
Ajjanakatti	Mamadapur	Gokak
Akkatangerahal	Akkatangerahal	Gokak
Ankalgi	Ankalgi	Gokak
Arabhavi-Dhavalatti	Akkatangerahal	Gokak
Benachinamaradi	Maladinni	Gokak
Benachinamardi	Benachinamardi	Gokak
Budihal	Suladhal	Gokak
Chikkanandi	Herenandi	Gokak
Devagoudanahatti	Khanagaon	Gokak
Dhasanatti	Kundargi	Gokak
Dhupadal	Dhupadal	Gokak
Dum Urabinahatti	Akkatangerahal	Gokak
Gaddiholi	Benachinamardi	Gokak
Ginimar Hosur	Khanagaon	Gokak
Godachinamalaki	Kundargi	Gokak
Gokak (Rural)	Kolavi	Gokak
Gujanal	Gujanal	Gokak
Hanamapur	Makkalageri	Gokak
Herenandi	Herenandi	Gokak
Hirehatti	Makkalageri	Gokak
Hulikatti	Kolavi	Gokak
Iranattti	Madawal	Gokak
Jamanal	Shiltibhavi	Gokak
Kaitanal	Tavag	Gokak
Kesappanatti	Khanagaon	Gokak
Khanagaon	Khanagaon	Gokak
Khanapur	Nandagaon	Gokak
Kolavi	Kolavi	Gokak
Konnur (Rural)	Konnur (Rural)	Gokak

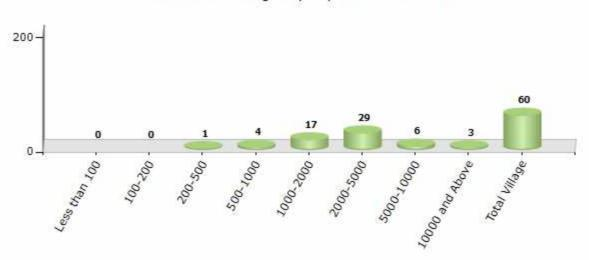


Demographic

Number of Villages by Population Size - 2011

Less than 100	100- 200	200- 500	500- 1000	1000- 2000	2000- 5000	5000- 10000	10000 and Above	Total Village
0	0	1	4	17	29	6	3	60

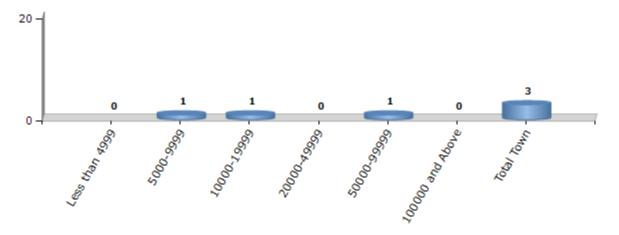




Number of Towns by Population Size - 2011

Less than 4999	5000-9999	10000- 19999	20000- 49999	50000- 99999	100000 and Above	Total Town
0	1	1	0	1	0	3

Number of Towns by Population Size - 2011



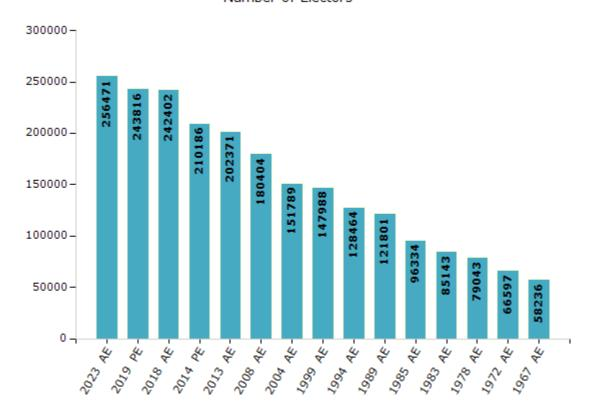
Electoral Features

Electors by Male & Female

Year	Male	Female	Others	Total
2023 AE	127433	129019	19	256471
2019 PE	121407	122395	14	243816
2018 AE	120154	122232	16	242402
2014 PE	106408	103769	9	210186
2013 AE	102842	99529	0	202371
2009 PE	-	-	-	-
2008 AE	91183	89221	-	180404
2004 PE	-	-	-	-
2004 AE	76062	75727	-	151789
1999 PE	-	-	-	-

Year	Male	Female	Others	Total
1999 AE	73621	74367	-	147988
1994 AE	64574	63890	-	128464
1989 AE	61773	60028	-	121801
1985 AE	47950	48384	-	96334
1983 AE	42119	43024	-	85143
1978 AE	39240	39803	-	79043
1972 AE	33208	33389	-	66597
1967 AE	-	-	-	58236
1962 AE	-	-	-	-
1957 AE	_	_	_	_

Number of Electors



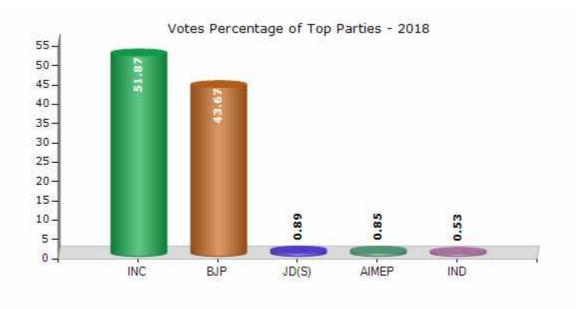
Note : AE : Assembly Election, PE : Assembly Segment of Parliamentary Election



Historical Summary Election Results

Summary Result of Assembly Election - 2018

Candidate Name	Party	Votes	Votes %
Jarkiholi Ramesh Laxmanrao	INC	90249	51.87
Ashok Ningayyaswami Pujari	ВЈР	75969	43.67
Kareppa Lakkappa Talawar	JD(S)	1553	0.89
Paravin Jabbar Tambule	AIMEP	1477	0.85
Shrinath Balappa Kaulagi	IND	923	0.53
Suresh Baburao Patil	IND	656	0.38
Riyazahmed Abdulkhadar Patad	IND	360	0.21
Hidakal Imamasab Husenasab	IND	357	0.21
Babu Mittusab Phaniband	IND	315	0.18
	NOTA	2121	1.22



Polling Station Level Election Results

Number and Name of Polling Stations (PS) (2018)

Number of Polling Stations	Name of Polling Stations	Number of Polling Stations	Name of Polling Stations
1	Shri Jagadguru Shivalingeshwar High School Right Wing Nandagaon	22	Govt. Kannada Higher Boys Primary School North Side Room No -3 Mallapur PG
2	Shri Jagdguru Shivlingeshwar High School Left Wing Nandagaon	23	Govt. Kannada Higher Boys Primary School North Side Room No -8 Mallapur PG
3	Govt. Kannada Boys School Middle Room No. 3 West Wing Mutnal	24	Govt. Kannada Boys Higher Primary School North Side Room No-1 Mallapur PG
4	Govt. Kannada Boys School Room No. 1 East Wing Mutnal	25	Govt. Kannada Boys Higher Primary School North Side Room No-3 Mallapur PG
5	Govt. Kannada Girls School R.C.C Prayer Room Nandagaon	26	Govt. Kannada Higher Primary School West Side Room No-1, New Building Mallapur PG
6	Govt. Kannada Higher Primary School, Prayer Room Nandagaon	27	Govt. Kannada Boys Higher Primary School West Side Anganwadi Room Mallapur PG
7	Govt. Kannada Higher Primary School Front Room Nandagaon	28	Gram Pachayat Office Mallapur PG
8	Govt. Kannada Higher Primary School East Wing Left Side Room Dhoopadal	29	Gram Pachayat Office Left Wing Old Building Mallapur PG
9	Govt. Kannada Higher Primary School East Wing Right Side Room Dhoopadal	30	Govt. Higher Urdu Primary School West Wing North Side Room No-2 Mallapur PG
10	Govt. Kannada Higher Primary School North Wing Dhoopadal	31	Govt. Higher Urdu Primary Boys School West Wing South Side Room No-1 Mallapur PG
11	Govt. Kannada Higher Primary School North Wing Room No. 3 Dhupadal	32	Govt. Urdu Primary School Left Wing Mallapur PG
12	Govt. Kannada Higher Primary School North Wing Room No. 1 Dhupadal	33	Govt. Higher Primary School Janata Plot New Building South Side Mallapur PG
13	Govt. Kannada Higher Primary School North Wing Room No. 4 Dhupadal	34	Govt. Higher Primary School Janata Plot West Wing South Side Room No-4 Mallapur PG
14	Sri Duradundeshwar Boys High School South Wing Dhoopadal (Ghataprabha)	35	Govt. Kannada Higher Primary School West Wing Room No. 1 Pamaldinni
15	Sri Duradundeshwar Boys High School East Wing Dhoopadal (Ghataprabha)	36	Govt. Higher Primary School Room No-1 Pamaldinni
16	Sri Duradundeshwar Boys High School Norht Wing Dhoopadal (Ghataprabha)	37	Govt. Higher Primary School East Wing Room No. 2 Pamaldinni
17	Shri Durdundeshwar Girls High School Right Room Dhupadal (Ghatprabha)	38	Govt. Higher Primary School East Wing Room No. 4 Pamaldinni
18	Sri Duradundeshwar Girls High School East Wing Dhoopadal (Ghataprabha)	39	Govt. Higher Primary School East Wing Room No. 3 Pamaldinni
19	Sri Duradundeshwar Girls High School West Wing Dhoopadal (Ghataprabha)	40	Govt. Higher Primary School East Wing Room No. 5 Pamaldinni
20	Govt. Kannada Higher Primary School South Wing Room No-3 Mallapur PG	41	Govt. High School South Side Room No. 1 Pamaldinni
21	Govt. Kannada Boys Higher Primary School South Wing Room No-7 Mallapur PG	42	Govt. High School South Side Room No. 3 Pamaladinni



Polling Station Level Election Results

Polling Station-wise Votes Secured by Overall Top Five Parties in Gokak Assembly in Assembly Election (AE) under Belgaum Parliamentary Constituency in Karnataka (2018)

36 454 258 5 37 377 341 8 38 123 214 1 39 295 381 6 40 193 187 8	9 6 8 3	3 2 1	9	5	743
38 123 214 1 39 295 381 6	8				/ 73
39 295 381 6	3	1		4	745
			12	8	367
<i>A</i> 0 193 197 9	7	3	15	8	711
TO 133 10/ 0	/	3	5	6	409
41 171 334 2	2	0	2	3	514
42 147 270 5	6	4	8	8	448
43 293 330 4	14	4	13	20	678
44 406 396 5	9	2	7	8	833
45 303 298 0	4	3	10	5	623
46 349 180 5	9	2	8	7	560
47 316 147 0	2	1	4	27	497
48 291 192 2	1	2	2	3	493
49 539 173 2	8	1	10	8	741
50 296 264 2	4	4	4	8	582
51 226 207 4	4	1	2	4	448
52 389 480 10	10	9	16	14	928
53 272 266 5	3	7	6	7	566
54 101 125 0	3	0	0	0	229
55 309 491 1	10	6	15	23	855
56 746 132 5	11	4	4	3	905
57 508 254 3	7	4	6	1	783
58 570 56 1	1	8	3	4	643
59 362 553 3	17	5	13	6	959
60 159 211 0	3	2	1	3	379
61 230 451 4	5	3	13	7	713
62 222 480 1	3	3	17	5	731
63 386 407 6	3	2	15	4	823
64 474 291 9	11	3	10	8	806
65 483 197 14	3	5	11	7	720
66 382 106 3	1	11	1	5	509
67 437 219 4	8	4	10	9	691
68 247 151 3	6	2	3	5	417
69 353 295 7	10	9	6	14	694
70 301 133 3	3	10	3	0	453



Polling Station Level Election Results

Winner, Runner-up and 3rd Party Position & Winning Margin According to Polling Stations in Gokak Assembly in Assembly Election (AE) under Belgaum Parliamentary Constituency in Karnataka (2018)

Polling Station Number	Winner Party	Winner Votes (%)	Runner- up Party	Runner- up Votes (%)	Winning Margin Votes (%)	Third Party	Third Party Votes (%)	Other Votes (%)
71	ВЈР	336 (48.7)	INC	332 (48.12)	4 (0.58)	JD(S)	5 (0.72)	17 (2.46)
72	INC	294 (56.98)	ВЈР	215 (41.67)	79 (15.31)	JD(S)	3 (0.58)	4 (0.78)
73	INC	563 (55.52)	ВЈР	410 (40.43)	153 (15.09)	JD(S)	11 (1.08)	30 (2.96)
74	INC	506 (68.47)	ВЈР	202 (27.33)	304 (41.14)	JD(S)	8 (1.08)	23 (3.11)
75	INC	433 (81.85)	ВЈР	84 (15.88)	349 (65.97)	AIMEP	3 (0.57)	9 (1.7)
76	INC	572 (71.32)	ВЈР	205 (25.56)	367 (45.76)	AIMEP	12 (1.5)	13 (1.62)
77	INC	387 (59.81)	ВЈР	248 (38.33)	139 (21.48)	AIMEP	6 (0.93)	6 (0.93)
78	ВЈР	406 (48.8)	INC	398 (47.84)	8 (0.96)	JD(S)	8 (0.96)	20 (2.4)
79	INC	367 (51.98)	ВЈР	320 (45.33)	47 (6.65)	IND (SBK)	4 (0.57)	15 (2.12)
80	ВЈР	327 (65.66)	INC	161 (32.33)	166 (33.33)	AIMEP	3 (0.6)	7 (1.41)
81	ВЈР	323 (59.48)	INC	204 (37.57)	119 (21.91)	JD(S)	4 (0.74)	12 (2.21)
82	INC	289 (52.45)	ВЈР	244 (44.28)	45 (8.17)	JD(S)	8 (1.45)	10 (1.81)
83	INC	296 (61.67)	ВЈР	176 (36.67)	120 (25)	AIMEP	3 (0.63)	5 (1.04)
84	ВЈР	378 (78.91)	INC	85 (17.75)	293 (61.16)	JD(S)	4 (0.84)	12 (2.51)
85	ВЈР	420 (83.33)	INC	51 (10.12)	369 (73.21)	JD(S)	8 (1.59)	25 (4.96)
86	ВЈР	490 (61.02)	INC	275 (34.25)	215 (26.77)	JD(S)	6 (0.75)	32 (3.99)
87	INC	578 (71.71)	ВЈР	185 (22.95)	393 (48.76)	AIMEP	7 (0.87)	36 (4.47)
88	ВЈР	657 (69.97)	INC	221 (23.54)	436 (46.43)	JD(S)	14 (1.49)	47 (5.01)
89	ВЈР	409 (49.88)	INC	365 (44.51)	44 (5.37)	IND (SBK)	8 (0.98)	38 (4.63)
90	INC	578 (65.53)	ВЈР	282 (31.97)	296 (33.56)	JD(S)	8 (0.91)	14 (1.59)
91	INC	584 (63.69)	ВЈР	306 (33.37)	278 (30.32)	AIMEP	7 (0.76)	20 (2.18)
92	ВЈР	346 (64.55)	INC	173 (32.28)	173 (32.27)	JD(S)	3 (0.56)	14 (2.61)
93	ВЈР	313 (62.35)	INC	179 (35.66)	134 (26.69)	JD(S)	3 (0.6)	7 (1.39)
94	INC	413 (72.46)	ВЈР	143 (25.09)	270 (47.37)	AIMEP	5 (0.88)	9 (1.58)
95	ВЈР	279 (61.59)	INC	160 (35.32)	119 (26.27)	AIMEP	4 (0.88)	10 (2.21)
96	ВЈР	280 (64.37)	INC	137 (31.49)	143 (32.88)	AIMEP	6 (1.38)	12 (2.76)
97	ВЈР	311 (60.15)	INC	182 (35.2)	129 (24.95)	IND (SBK)	5 (0.97)	19 (3.68)
98	ВЈР	557 (71.5)	INC	212 (27.21)	345 (44.29)	AIMEP	3 (0.39)	7 (0.9)
99	INC	274 (67.99)	ВЈР	122 (30.27)	152 (37.72)	JD(S)	2 (0.5)	5 (1.24)
100	INC	327 (65.66)	ВЈР	153 (30.72)	174 (34.94)	JD(S)	4 (0.8)	14 (2.81)
101	ВЈР	287 (51.53)	INC	249 (44.7)	38 (6.83)	JD(S)	6 (1.08)	15 (2.69)
102	INC	290 (58.35)	ВЈР	179 (36.02)	111 (22.33)	AIMEP	5 (1.01)	23 (4.63)
103	INC	400 (73.8)	ВЈР	129 (23.8)	271 (50)	AIMEP	3 (0.55)	10 (1.85)
104	ВЈР	187 (47.58)	INC	183 (46.56)	4 (1.02)	JD(S)	4 (1.02)	19 (4.83)
105	INC	241 (53.2)	ВЈР	209 (46.14)	32 (7.06)	AIMEP	1 (0.22)	2 (0.44)
								Contd



Socio-Economic Amenities - Rural

Access to Education Facilities

	Number of Village (% of Population)							
Particulars	Available	Not Available		If Not Available (Distance of Nearest Facility)				
			A	В	С			
Govt. Primary School	57 (98)	3 (2)	1 (1)	0 (0)	0 (0)			
Private Primary School	19 (52)	41 (48)	0 (0)	0 (0)	0 (0)			
Govt. Middle School	47 (90)	13 (10)	6 (5)	3 (1)	0 (0)			
Private Middle School	17 (53)	43 (47)	3 (1)	0 (0)	0 (0)			
Govt. Secondary School	21 (55)	39 (45)	23 (22)	11 (12)	1 (1)			
Private Secondary School	9 (30)	51 (70)	0 (0)	1 (1)	0 (0)			
Govt. Senior Secondary School	6 (13)	54 (87)	20 (20)	13 (24)	14 (19)			
Private Senior Secondary School	5 (23)	55 (77)	0 (0)	4 (6)	0 (0)			
Govt. Arts and Science Degree College	1 (3)	59 (97)	8 (17)	11 (21)	23 (43)			
Private Arts and Science Degree College	0 (0)	60 (100)	7 (7)	5 (5)	5 (4)			
Govt. Engineering College	0 (0)	60 (100)	0 (0)	0 (0)	16 (33)			
Private Engineering College	0 (0)	60 (100)	0 (0)	0 (0)	44 (67)			
Govt. Medicine College	0 (0)	60 (100)	9 (14)	13 (25)	38 (61)			
Private Medicine College	0 (0)	60 (100)	0 (0)	0 (0)	0 (0)			
Govt. Management Institute	0 (0)	60 (100)	0 (0)	0 (0)	0 (0)			
Private Management Institute	0 (0)	60 (100)	0 (0)	0 (0)	60 (100)			
Govt. Polytechnic	0 (0)	60 (100)	4 (11)	8 (18)	22 (44)			
Private Polytechnic	0 (0)	60 (100)	0 (0)	1 (1)	25 (25)			
Govt. Vocational Training School/ITI	0 (0)	60 (100)	5 (12)	12 (25)	21 (35)			
Private Vocational Training School/ITI	1 (8)	59 (92)	1 (0)	2 (1)	18 (18)			
Govt. Non Formal Training Centre	0 (0)	60 (100)	4 (11)	9 (19)	39 (61)			
Private Non Formal Training Centre	0 (0)	60 (100)	0 (0)	0 (0)	8 (8)			
Govt. School For Disabled	0 (0)	60 (100)	0 (0)	4 (7)	54 (90)			
Private School For Disabled	0 (0)	60 (100)	0 (0)	0 (0)	2 (3)			
Government Others	0 (0)	60 (100)	0 (0)	0 (0)	1 (1)			
Private Others	1 (5)	59 (95)	1 (0)	0 (0)	1 (3)			

 $Note: Distance\ A: Less\ than\ 5\ km;\ B: Between\ 5-10\ km;\ C: 10+\ km.;\ Source: Data\ Analysis\ is\ based\ on\ 2011\ Census.$



DISCLAIMER

The Terms of Use and Disclaimer of Datanet India Private Limited (hereinafter referred to as "Datanet") for use of this analysis report of **Gokak Assembly Constituency (Gokak Vidhan Sabha)**:-

- 1. **Assembly Factbook™** is a Registered Trade Mark owned by Datanet.
- 2. All the maps are sketched and graphical representation only and have not been drawn to the scale and also not to represent the actual geographical area or boundary of the unit.
- 3. The data for the aforesaid analysis is based on authentic sources and has been culled from the various publications of Census, CSO and NSSO for district and block level data, various central and state government departments, Central & State Elections Commissions and the concerned Returning Officers' releases, Electoral Rolls, Election results and allied publications, internal assessment, surveys, estimates and analysis. Therefore, certain adjustment of data at micro level may have been done to arrive closer to the macro data.
- 4. Data have been provided on an "As Is" and "As AVAILABLE" basis
- The colours shown in the maps or diagram and charts of a particular party, alliance or AC are indicative and do not represent them.
- 6. This publication which includes maps, sheets, graphs and data would be the property under copyright of Datanet only. The user may use these for its internal study, analysis and research purposes. It's public display, re-selling or any commercial uses by the user are not allowed.
- 7. Datanet has taken due care and caution in compilation and processing of data and allied information, but does not guarantee the accuracy, adequacy or completeness of any information/analysis and will be not responsible for any errors or omissions or for the results obtained from the use of such information/analysis.
- 8. All the contents for the publication have been culled from various authentic sources and Datanet reasonably believes such sources to be reliable, but does not make any representations, express or implied as to the accuracy or fitness of use of such information. The information or contents of the information/analysis do not constitute advice and should not be relied upon in making (or refraining from making) any decision. Any reliance placed upon the information provided by Datanet is the sole responsibility and strictly at the user's risk.
- 9. In no event will Datanet be liable for any damages (including, without limitation, damages for loss of business projects, or loss of profits) arising in contract, tort or otherwise from the use of or inability to use any of its contents, or from any action taken (or refrained from being taken) as a result of using the analysis or any of its contents. Datanet its directors, owners, editors, officials, employees, distributor and agents or any associate will not be liable for any errors in the information contained or any consequences arising from the use of the contents of the provided information/analysis.
- 10. If any provision of these terms and conditions is held invalid or illegal or unenforceable for any reason by any court of competent jurisdiction, such provision shall be severed and the remainder of provisions of the terms and conditions shall continue in full force and effect as if the Term of Use had been executed with the invalid, illegal or unenforceable provision eliminated.
- 11. If there are any discrepancies in the information provided, please bring it to attention of Datanet for suitable rectification measures.

Buy Online This Complete Book At

Datanet India eBooks Store

www.indiastatpublications.com

or go directly at

http://www.indiastatpublications.com/ Assembly_factbook/Karnataka/Belgaum/ Gokak () indiastatelections

