

Karnataka Assembly Factbook[™]

Belgaum Rural Assembly Constituency



Key Electoral Data of Belgaum Rural Assembly Constituency (Vidhan Sabha)

(i) indiastat publications

Karnataka Assembly Factbook[™] Belgaum Rural Assembly Constituency



Belgaum Rural Vidhan Sabha

Editor & Director

Dr. R.K. Thukral

Research Editor

Dr. Shafeeq Rahman

Compiled, Researched and Published by

Datanet India Pvt. Ltd. D-100, 1st Floor, Okhla Industrial Area, Phase-I, New Delhi- 110020. Ph.: 91-11- 43580781-84 Email : support@indiastatpublications.com Website : http://www.indiastatelections.com

Online Book Store :

www.indiastatpublications.com

Report No. : AFB/KA-013-0125

ISBN : 978-93-5763-990-3

First Edition : January, 2018

Eighth Updated Edition : January, 2025

Price : Rs.11500/-

US\$ 310

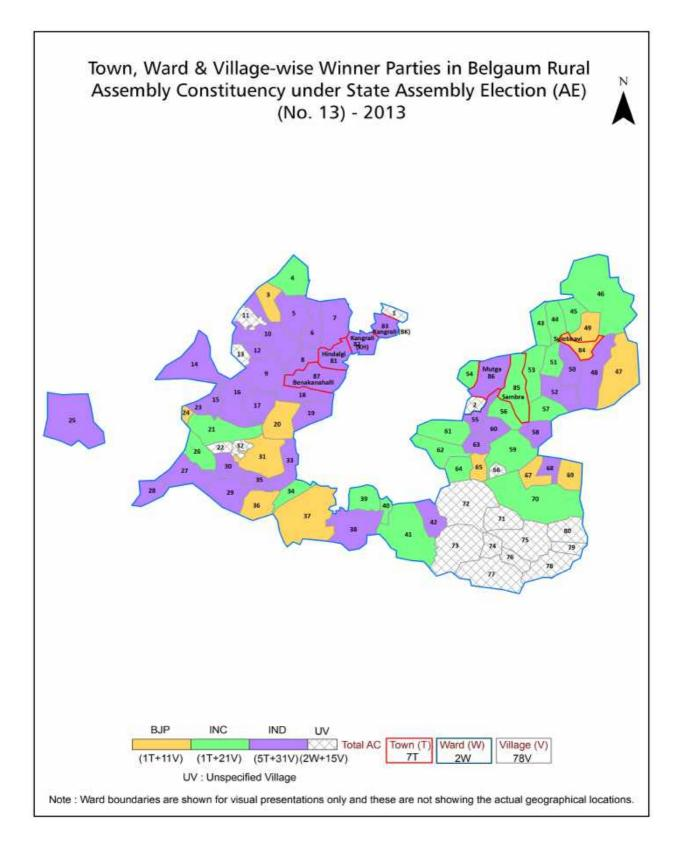
© Datanet India Pvt. Ltd.

All rights reserved. No part of this book may be reproduced, stored in a retrieval system or transmitted in any form or by any means, mechanical photocopying, photographing, scanning, recording or otherwise without the prior written permission of the publisher. Please refer to Disclaimer at page no. 220 for the use of this publication.

Printed in India

No.	Particulars	Page No.
1	Introduction Assembly Constituency - (Vidhan Sabha) at a Glance Features of Assembly as per Delimitation Commission of India (2008)	1-2
2	Location and Political Maps Location Map Boundaries of Assembly Constituency - (Vidhan Sabha) in District Boundaries of Assembly Constituency under Parliamentary Constituency - (Lok Sabha) Town, Ward & Village-wise Winner Parties- 2024, 2023, 2019, 2018, 2014, 2013 and 2009	3-11
3	Administrative Setup (2011) District Sub-district Towns Villages Inhabited Villages Uninhabited Villages Village Panchayat Intermediate Panchayat	12-16
4	Demographics (2011) Population Households Rural/Urban Population Towns, Ward and Villages by Population Size Sex Ratio (Total & 0-6 Years) Religious Population Social Population Literacy Rate	17-19
5	Electoral Features Important Dates of Last Elections Held Electors by Gender Service Electors Voters Voters Turnout Polling Stations & Average Number of Electors per Polling Station Electors by Age Group Present Elected Representatives	20-25
6	Historical Summary Election Results Vote Share of Major Parties Winning Margin (Number & Percentage) Polarity of Parties Summary Result of Assembly Segment of Parliamentary Elections 2024, 2019, 2014 and 2009 Summary Result of Assembly Elections 2023, 2018, 2013 and 2008	26-37
7	Polling Station Level Election Results Name and Number of Polling Station 2024, 2023, 2019, 2018, 2014, 2013 and 2009 Polling Station-wise Electors, Voters & Voters Turnout 2024, 2023, 2019, 2018, 2014, 2013 and 2009 Polling Station wise Elections Results 2024, 2023, 2019, 2018, 2014, 2013 and 2009	38-200
8	Share of Assembly Constituency Share of Assembly Constituency - (Vidhan Sabha) in State, District and Parliamentary Constituency - (Lok Sabha)	201
9	Socio-Economic Amenities (2011) Access to Administrative Units Agricultural, Manufacturing and Industrial Commodities Demographic Indicators Education Health & Manpower Drinking Water Supply Sanitation Entertainment and Recreations Infrastructure Power Food Allocation Distribution and Marketing of Agriculture Commodities Infrastructure Transport and Road Infrastructure Communication Banking and Financial Services Land Use Irrigation Source	203-217
10	Abbreviation & Sources	218-219
11	Disclaimer	220

Location & Political Map





Administrative Setup

List of Village Panchayat & Intermediate Panchayat (Block) Name - 2011

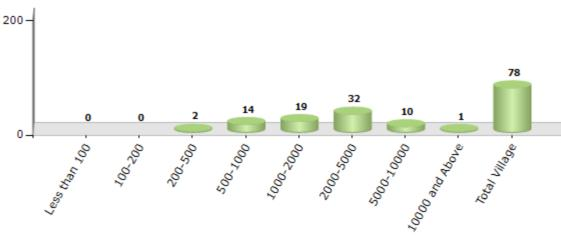
Village Name	Village Panchayat Name	Intermediate Panchayat Name
Ambewadi	Ambewadi	Belgaum
Ankalagi (Badalankalagi)	Ankalagi (Badalankalagi)	Belgaum
Aralikatti	Aralikatti	Belgaum
Attiwad	Bekkinakeri	Belgaum
Bachi	Turamari	Belgaum
Badas (Inam)	Belvatti	Belgaum
Badas (K.H)	Badas (K.H)	Belgaum
Bagewadi	Bagewadi	Belgaum
Bahadarwadi	Kiniye	Belgaum
Baknur	Belvatti	Belgaum
Balekundri (B.K)	Balekundri (B.K)	Belgaum
Balekundri (K.H)	Balekundri (K.H)	Belgaum
Basarikatti	Mastamardi	Belgaum
Bassapur	Aralikatti	Belgaum
Bastawad	Bastawad	Belgaum
Basurte	Uchagaon	Belgaum
Bekkinakeri	Bekkinakeri	Belgaum
Belgundi	Belgundi	Belgaum
Belvatti	Belvatti	Belgaum
Bhendigeri	Bhendigeri	Belgaum
Bijagarni	Bijagarni	Belgaum
Bokanur	Belgundi	Belgaum
Chandanhosur	Tarihal	Belgaum
Chandur	Sulebhavi	Belgaum
Desur	Desur	Belgaum
Dhamne S.Bailur	Belvatti	Belgaum
Gajapati	Badas (K.H)	Belgaum
Gojage	Ambewadi	Belgaum
Halaga	Halaga	Belgaum



Demographic

Number of Villages by Population Size - 2011

Less than 100	100- 200	200- 500	500- 1000	1000- 2000	2000- 5000	5000- 10000	10000 and Above	Total Village
0	0	2	14	19	32	10	1	78

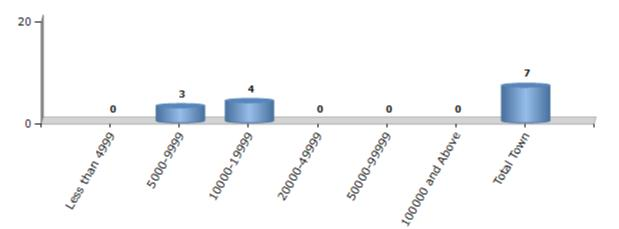


Number of Villages by Population Size - 2011

Number of Towns by Population Size - 2011

Less than	5000-9999	10000-	20000-	50000-	100000 and	Total
4999		19999	49999	99999	Above	Town
0	3	4	0	0	0	7

Number of Towns by Population Size - 2011

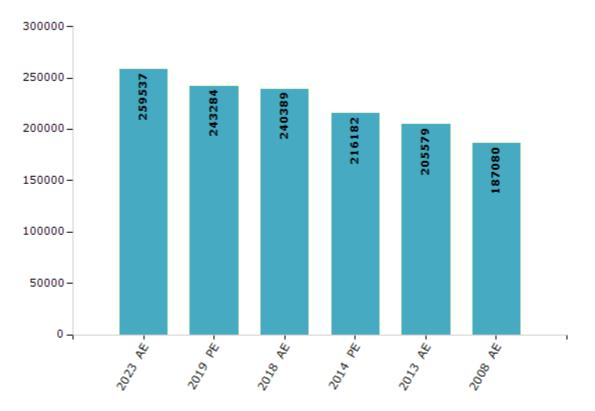




Electoral Features

Electors by Male & Female

Year	Male	Female	Others	Total	Year	Male	Female	Others	Total
2023 AE	132294	127234	9	259537	1999 AE	-	-	-	-
2019 PE	124420	118860	4	243284	1994 AE	-	-	-	-
2018 AE	122945	117442	2	240389	1989 AE	-	-	-	-
2014 PE	110992	105126	64	216182	1985 AE	-	-	-	-
2013 AE	105085	100483	11	205579	1983 AE	-	-	-	-
2009 PE	-	-	-	-	1978 AE	-	-	-	-
2008 AE	93729	93351	-	187080	1972 AE	-	-	-	-
2004 PE	-	-	-	-	1967 AE	-	-	-	-
2004 AE	-	-	-	-	1962 AE	-	-	-	-
1999 PE	-	-	-	-	1957 AE	-	-	-	-



Number of Electors

 $\textbf{Note:} \mathsf{AE}: \mathsf{Assembly \ Election, \ PE}: \mathsf{Assembly \ Segment \ of \ Parliamentary \ Election}$

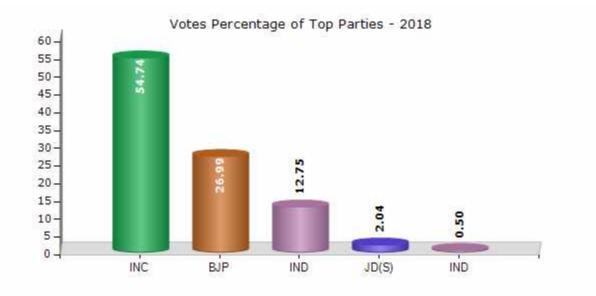
indiastatelections



Historical Summary Election Results

Summary Result of Assembly Election - 2018

Candidate Name	Party	Votes	Votes %
Laxmi R Hebbalkar	INC	102040	54.74
Sanjay B Patil	ВЈР	50316	26.99
Kinekar Manohar Kallappa	IND	23776	12.75
Patil Shivanagouda S	JD(S)	3794	2.04
Mohan Yallappa More	IND	925	0.5
Rajaneesh Acharya	IND	898	0.48
Mohan Remaji Belgundkar	IND	694	0.37
Laxman Siddappa Bommannavar	RPI(A)	546	0.29
Satish B Gudagenatti	IND	533	0.29
Anwar K Jamadar	AIMEP	517	0.28
Sadanand Ganapat Bhatkande	RSPS	218	0.12
Mahamadrafik Mulla	IND	204	0.11
	NOTA	1958	1.05





Polling Station Level Election Results

Number and Name of Polling Stations (PS) (2023)

Number of Polling Stations	Name of Polling Stations
1	Govt Senior Primary Marathi School Left Side Atthiwada
2	Govt Senior Primary Marathi School Right Side Atthiwada
3	Govt Senior Primary Marathi School Left Bekkinakeri
4	Govt Senior Primary Marathi School Right Side Bekkinakeri
5	Govt Senior Primary Marathi School Left Bekkinakeri
6	Govt Senior Primary Marathi School Basurte
7	Govt Senior Primary Marathi School Konewadi
8	Govt Senior Primary Marathi School Right Bhaga Gojaga
9	Government Higher Primary Marathi School Left Side Gojaga
10	Govt Senior Primary Marathi School Balbhaga Ambewadi
11	Govt Senior Primary Marathi School Left Side Room No 12 Ambewadi
12	Govt Senior Primary Marathi School Left Side Room No 13 Ambewadi
13	Govt Senior Primary Marathi School Left Side Next Room Ambewadi
14	Govt Senior Primary Marathi School Room No. 7, Left Side Mannoor
15	Govt Senior Primary Marathi School Room No. 9, Left Side Mannoor
16	Govt Senior Primary Marathi School Room No. 4, Right Side Mannoor
17	Govt Senior Primary Marathi School Room No. 3, Right Side Mannoor
18	Shri.Malekarni High School Right Side Uchagaon
19	Govt Senior Primary Marathi School Balbhaga, Uchagaon
20	Government Urdu Senior Primary School Uchagaon
21	Anganwadi School Room No. 1 Uchagaon

Number of Polling Stations	Name of Polling Stations
22	Swami Vivekananda Girls High School Balabhaga Uchagaon
23	Swami Vivekananda Girls High School Left Side Uchagaon
24	Government Senior Primary Marathi School New Annex Building, Kangrali B.K
25	Government Higher Primary Marathi School, Right Side, Room No.1, Kangrali B.K
25A	Government Higher Primary Marathi School, Right Side, Room No.1, Kangrali B.K
26	Govt Senior Primary Marathi School Computer Room Kangrali B. K
27	Government Senior Primary Marathi School Principal'S Room Kangrali B. K
28	Government Kannada Senior Primary School, Room No. 7, Left Side, Kangrali B. K
29	Government Kannada Senior Primary School, Room No.8, Right Side, Kangrali B. K
30	Madhyamika Vidyalaya And Girls' High School, Right Side Room No.2
31	Madhyamika Vidyalaya And Girls' High School, Right Side Room No.7
32	Government Kannada Senior Primary School, Room No.9, Right Side, Kangrali B. K
33	Government Senior Primary Kannada School Room No. 11, Kangrali B. K
34	Govt Kannada Prauda School Room No. 1, Kangrali B. K
35	Government Kannada Senior High School, Room No.3, Kangrali B.K
36	Govt Kannada Prauda School Room No. 5, Kangrali B. K
37	Govt. Adarsh Marathi Boys' School, Hale Kattada, Right Side, Kangrali K. H
38	Govt Adarsh Marathi School Uttara Baju Chamber Kangrali K. H
39	Govt Adarsh Marathi School Uttar Baju Adjacent Room Kangrali K. H
40	Government Adarsh Marathi School New Building Right Side Kangrali K. H
41	Government Adarsh Marathi Boys School New Building Left Side Kangrali K. H

Polling Station Level Election Results

Polling Station-wise Votes Secured by Overall Top Five Parties in Belgaum Rural Assembly in Assembly Election (AE) under Belgaum Parliamentary Constituency in Karnataka (2023)

Number of Polling Station	Winner - Laxmi R. Hebbalkar (INC)	Runner-up - Nagesh Annappa Manolkar (BJP)	3rd - R. M. Chougule (IND)	4th - Shankara Gowda Patil (JD(S))	5th - T. Malathi (AAP)	ΝΟΤΑ	Other	Total Votes Secured
35	477	114	19	0	0	5	1	616
36	877	97	12	3	1	4	2	996
37	164	132	533	3	2	7	10	851
38	336	75	491	3	1	2	13	921
39	304	128	337	1	4	5	3	782
40	278	134	257	1	1	4	8	683
41	201	136	213	3	0	1	3	557
42	202	88	303	1	0	3	11	608
43	173	105	111	0	1	2	0	392
44	234	97	139	0	0	6	2	478
45	285	124	119	1	4	6	7	546
46	430	141	175	3	0	1	11	761
47	414	121	109	4	2	0	3	653
48	505	216	21	3	1	3	3	752
49	585	209	22	3	0	10	1	830
50	293	177	396	3	1	7	8	885
51	199	137	215	1	4	3	8	567
52	174	175	127	2	1	2	1	482
53	231	185	273	0	1	8	5	703
54	313	234	158	0	1	7	5	718
55	277	220	120	0	0	8	1	626
56	257	152	93	2	1	4	4	513
57	391	143	166	3	3	9	4	719
58	226	130	123	2	0	6	4	491
59	500	235	113	1	2	10	4	865
60	234	83	40	2	0	3	3	365
61	221	122	47	0	0	0	5	395
62	269	172	127	0	2	6	4	580
63	289	181	118	1	2	3	1	595
64	181	179	90	3	1	7	2	463
65	246	175	186	1	1	6	2	617
66	189	105	51	0	0	5	0	350
67	328	171	137	0	1	6	5	648
68	264	119	106	1	3	4	1	498
69	201	93	74	0	0	7	1	376





Polling Station Level Election Results

Winner, Runner-up and 3rd Party Position & Winning Margin According to Polling Stations in Belgaum Rural Assembly in Assembly Election (AE) under Belgaum Parliamentary Constituency in Karnataka (2023)

Station	'inner Party	Winner Votes (%)	Runner- up Party	Runner- up Votes (%)	Winning Margin Votes (%)	Third Party	Third Party Votes (%)	Other Votes (%)
70 INI	D (RMC)	468 (69.03)	INC	158 (23.3)	310 (45.73)	BJP	42 (6.19)	10 (1.47)
71 INI	D (RMC)	377 (54.8)	INC	228 (33.14)	149 (21.66)	BJP	73 (10.61)	10 (1.45)
72 INI	D (RMC)	243 (53.29)	INC	160 (35.09)	83 (18.2)	BJP	46 (10.09)	7 (1.54)
73 INI	D (RMC)	330 (58.61)	INC	170 (30.2)	160 (28.41)	BJP	51 (9.06)	12 (2.13)
74 INI	D (RMC)	274 (45.51)	INC	234 (38.87)	40 (6.64)	BJP	83 (13.79)	11 (1.83)
75 INI	D (RMC)	360 (44.06)	INC	329 (40.27)	31 (3.79)	BJP	112 (13.71)	16 (1.96)
76	INC	352 (64.23)	IND (RMC)	115 (20.99)	237 (43.24)	BJP	71 (12.96)	10 (1.82)
77	INC	332 (40.24)	IND (RMC)	294 (35.64)	38 (4.6)	BJP	184 (22.3)	15 (1.82)
78	INC	344 (52.52)	IND (RMC)	263 (40.15)	81 (12.37)	BJP	34 (5.19)	14 (2.14)
79 INI	D (RMC)	539 (63.26)	INC	252 (29.58)	287 (33.68)	BJP	54 (6.34)	7 (0.82)
80	INC	312 (46.36)	IND (RMC)	294 (43.68)	18 (2.68)	BJP	57 (8.47)	10 (1.49)
81 INI	D (RMC)	348 (57.14)	INC	206 (33.83)	142 (23.31)	BJP	46 (7.55)	9 (1.48)
82	INC	732 (83.75)	BJP	46 (5.26)	686 (78.49)	IND (RMC)	44 (5.03)	52 (5.95)
83	INC	579 (82.48)	IND (RMC)	56 (7.98)	523 (74.5)	BJP	52 (7.41)	15 (2.14)
84	INC	450 (60.24)	IND (RMC)	198 (26.51)	252 (33.73)	BJP	86 (11.51)	13 (1.74)
85	INC	352 (56.96)	IND (RMC)	170 (27.51)	182 (29.45)	BJP	83 (13.43)	13 (2.1)
86	INC	630 (62.94)	IND (RMC)	194 (19.38)	436 (43.56)	BJP	159 (15.88)	18 (1.8)
87	INC	448 (58.26)	BJP	229 (29.78)	219 (28.48)	IND (RMC)	83 (10.79)	9 (1.17)
88	INC	608 (59.2)	BJP	305 (29.7)	303 (29.5)	IND (RMC)	89 (8.67)	25 (2.43)
89 INI	D (RMC)	451 (45.69)	INC	423 (42.86)	28 (2.83)	BJP	99 (10.03)	14 (1.42)
90 INI	D (RMC)	500 (56.88)	INC	300 (34.13)	200 (22.75)	BJP	59 (6.71)	20 (2.28)
91	INC	569 (58.12)	IND (RMC)	370 (37.79)	199 (20.33)	BJP	31 (3.17)	9 (0.92)
92	INC	649 (79.44)	IND (RMC)	118 (14.44)	531 (65)	BJP	41 (5.02)	9 (1.1)
93	INC	514 (63.07)	IND (RMC)	176 (21.6)	338 (41.47)	BJP	110 (13.5)	15 (1.84)
94 INI	D (RMC)	509 (61.4)	INC	216 (26.06)	293 (35.34)	BJP	91 (10.98)	13 (1.57)
95	INC	598 (56.26)	IND (RMC)	399 (37.54)	199 (18.72)	BJP	46 (4.33)	20 (1.88)
96	INC	425 (44.83)	IND (RMC)	356 (37.55)	69 (7.28)	BJP	158 (16.67)	9 (0.95)
97	INC	256 (48.58)	IND (RMC)	198 (37.57)	58 (11.01)	BJP	65 (12.33)	8 (1.52)
98 INI	D (RMC)	270 (43.55)	INC	262 (42.26)	8 (1.29)	BJP	72 (11.61)	16 (2.58)
99 INI	D (RMC)	462 (50.99)	INC	351 (38.74)	111 (12.25)	BJP	81 (8.94)	12 (1.32)
100	INC	537 (66.3)	IND (RMC)	211 (26.05)	326 (40.25)	BJP	51 (6.3)	11 (1.36)
101	INC	396 (51.1)	IND (RMC)	351 (45.29)	45 (5.81)	BJP	21 (2.71)	7 (0.9)
102 INI	D (RMC)	302 (50.08)	INC	266 (44.11)	36 (5.97)	BJP	22 (3.65)	13 (2.16)
103	INC	407 (68.75)	BJP	132 (22.3)	275 (46.45)	IND (RMC)	48 (8.11)	5 (0.84)
104	INC	408 (48.69)	BJP	220 (26.25)	188 (22.44)	IND (RMC)	198 (23.63)	12 (1.43)





Socio-Economic Amenities - Rural

Access to Education Facilities

	Number of Village (% of Population)							
Particulars	Available	Not Available	If Not (Distance of	: Available Nearest Fac	ility)			
			Α	В	С			
Govt. Primary School	78 (100)	0 (0)	0 (0)	0 (0)	0 (0)			
Private Primary School	10 (24)	68 (76)	0 (0)	0 (0)	0 (0)			
Govt. Middle School	71 (95)	7 (5)	2 (1)	2 (0)	0 (0)			
Private Middle School	13 (28)	65 (72)	0 (0)	0 (0)	0 (0)			
Govt. Secondary School	27 (49)	51 (51)	20 (17)	11 (10)	4 (2)			
Private Secondary School	17 (31)	61 (69)	3 (2)	0 (0)	0 (0)			
Govt. Senior Secondary School	5 (14)	73 (86)	6 (6)	25 (35)	32 (34)			
Private Senior Secondary School	2 (8)	76 (92)	5 (6)	5 (5)	0 (0)			
Govt. Arts and Science Degree College	0 (0)	78 (100)	4 (7)	16 (22)	56 (69)			
Private Arts and Science Degree College	0 (0)	78 (100)	0 (0)	1 (1)	1 (0)			
Govt. Engineering College	0 (0)	78 (100)	0 (0)	0 (0)	0 (0)			
Private Engineering College	0 (0)	78 (100)	3 (6)	9 (14)	66 (80)			
Govt. Medicine College	0 (0)	78 (100)	18 (26)	7 (15)	53 (59)			
Private Medicine College	0 (0)	78 (100)	0 (0)	0 (0)	0 (0)			
Govt. Management Institute	1 (1)	77 (99)	0 (0)	0 (0)	0 (0)			
Private Management Institute	0 (0)	78 (100)	3 (6)	6 (9)	68 (84)			
Govt. Polytechnic	0 (0)	78 (100)	3 (6)	7 (10)	68 (84)			
Private Polytechnic	0 (0)	78 (100)	0 (0)	0 (0)	0 (0)			
Govt. Vocational Training School/ITI	0 (0)	78 (100)	6 (10)	18 (22)	53 (62)			
Private Vocational Training School/ITI	1 (6)	77 (94)	0 (0)	0 (0)	0 (0)			
Govt. Non Formal Training Centre	0 (0)	78 (100)	3 (6)	10 (15)	62 (76)			
Private Non Formal Training Centre	0 (0)	78 (100)	0 (0)	3 (4)	0 (0)			
Govt. School For Disabled	0 (0)	78 (100)	0 (0)	15 (24)	62 (74)			
Private School For Disabled	0 (0)	78 (100)	0 (0)	1 (1)	0 (0)			
Government Others	0 (0)	78 (100)	0 (0)	5 (9)	41 (50)			
Private Others	0 (0)	78 (100)	0 (0)	0 (0)	0 (0)			

Note : Distance A : Less than 5 km; B : Between 5-10 km; C : 10+ km.; Source : Data Analysis is based on 2011 Census.





DISCLAIMER

The Terms of Use and Disclaimer of Datanet India Private Limited (hereinafter referred to as "Datanet") for use of this analysis report of **Belgaum Rural Assembly Constituency (Belgaum Rural Vidhan Sabha)** :-

- 1. **Assembly Factbook**[™] is a Registered Trade Mark owned by Datanet.
- 2. All the maps are sketched and graphical representation only and have not been drawn to the scale and also not to represent the actual geographical area or boundary of the unit.
- 3. The data for the aforesaid analysis is based on authentic sources and has been culled from the various publications of Census, CSO and NSSO for district and block level data, various central and state government departments, Central & State Elections Commissions and the concerned Returning Officers' releases, Electoral Rolls, Election results and allied publications, internal assessment, surveys, estimates and analysis. Therefore, certain adjustment of data at micro level may have been done to arrive closer to the macro data.
- 4. Data have been provided on an "As Is" and "As AVAILABLE" basis
- 5. The colours shown in the maps or diagram and charts of a particular party, alliance or AC are indicative and do not represent them.
- 6. This publication which includes maps, sheets, graphs and data would be the property under copyright of Datanet only. The user may use these for its internal study, analysis and research purposes. It's public display, re-selling or any commercial uses by the user are not allowed.
- 7. Datanet has taken due care and caution in compilation and processing of data and allied information, but does not guarantee the accuracy, adequacy or completeness of any information/analysis and will be not responsible for any errors or omissions or for the results obtained from the use of such information/analysis.
- 8. All the contents for the publication have been culled from various authentic sources and Datanet reasonably believes such sources to be reliable, but does not make any representations, express or implied as to the accuracy or fitness of use of such information. The information or contents of the information/analysis do not constitute advice and should not be relied upon in making (or refraining from making) any decision. Any reliance placed upon the information provided by Datanet is the sole responsibility and strictly at the user's risk.
- 9. In no event will Datanet be liable for any damages (including, without limitation, damages for loss of business projects, or loss of profits) arising in contract, tort or otherwise from the use of or inability to use any of its contents, or from any action taken (or refrained from being taken) as a result of using the analysis or any of its contents. Datanet its directors, owners, editors, officials, employees, distributor and agents or any associate will not be liable for any errors in the information contained or any consequences arising from the use of the contents of the provided information/analysis.
- 10. If any provision of these terms and conditions is held invalid or illegal or unenforceable for any reason by any court of competent jurisdiction, such provision shall be severed and the remainder of provisions of the terms and conditions shall continue in full force and effect as if the Term of Use had been executed with the invalid, illegal or unenforceable provision eliminated.
- 11. If there are any discrepancies in the information provided, please bring it to attention of Datanet for suitable rectification measures.

Buy Online This Complete Book At

Datanet India eBooks Store

www.indiastatpublications.com

or go directly at

http://www.indiastatpublications.com/ Assembly_factbook/Karnataka/Belgaum/ Belgaum_Rural

() indiastatelections

